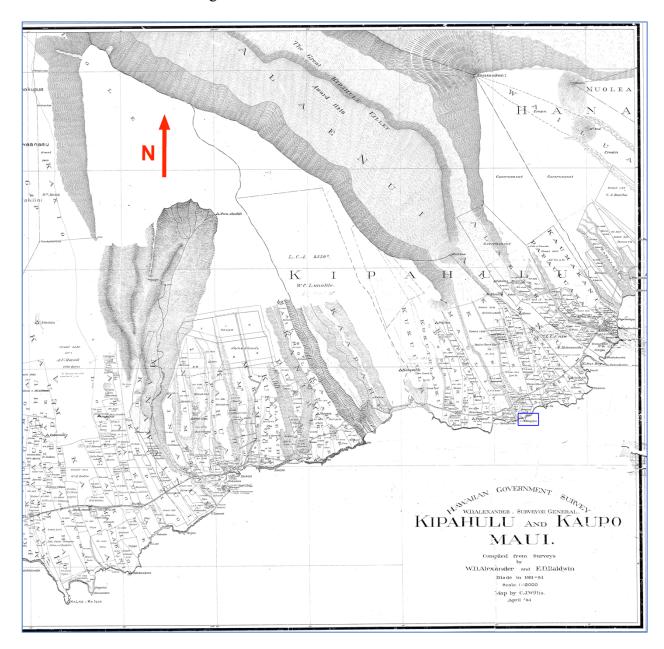
Name of Property

Honolulu, Hawai'i
County and State

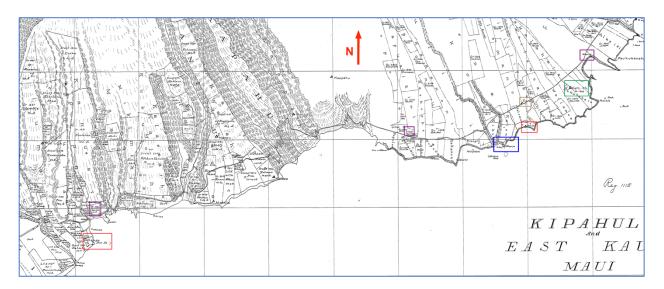
Historic Kaopipa-Kīpahulu-Kaupō Maui Maps

11. 1894 Historic Kīpahulu and Kaupō Maui Reg1782WIDE, Government Survey Office 1881-84, W.D. Alexander and E.D. Baldwin, surveyors-cartographers, showing Kaopipa area in the blue rectangle.



Otsubo Monument Works	Honolulu, Hawai'i
Name of Property	County and State

12. 1894 Historic Reg1115WIDEtracing map of Kīpahulu and East Kaupō, Maui locale demarking Kaopipa (on this map spelled Kaapipa) point and wharf in blue, Catholic church in green, protestant Congregational churches in red, schools in purple, and the Kīpahulu mill in brown.



Name of Property

Honolulu, Hawai'i
County and State

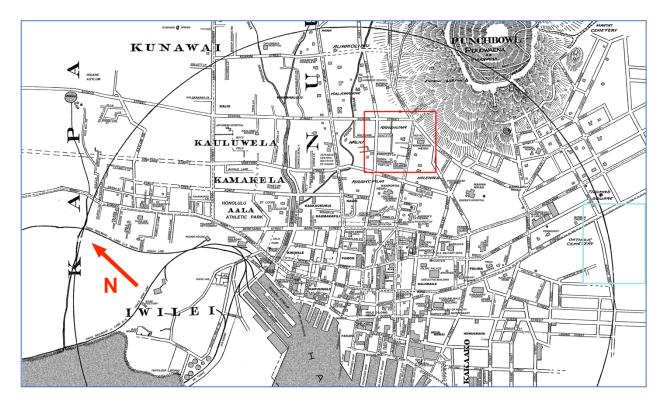
13. 1894 Historic Reg1115WIDEtracing map detail of Kaopipa in blue.



Otsubo Monument Works	Honolulu, Hawai'i
Name of Property	County and State

Historic Kahehuna and Kewalo (Honolulu) Maps

14. 1912 Historic Honolulu Town fire map and overlays of other maps showing the Kahehuna neighborhood demarked in red and Kewalo area in green.

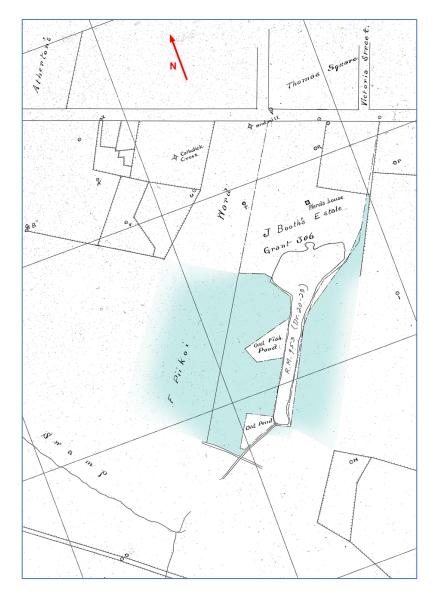


Name of Property

Honolulu, Hawai'i

County and State

15.1882 Historic Reg1072 Kewalo Kai map showing the Kamakau purchase area as demarked in green on this map and as well as on map 1655. The J. Booth Estate became the Ward Estate located on the *makai* side of King Street opposite Thomas Square. The Kewalo location was known as "The Plains"—a largely open area with rice fields and swamp, as well as ponds. This map was likely drawn before Kamakau's death (1876), but before the newer Monsarrat survey of 1883 (15). It is very likely that this is the Samuel Manaiākalani Kamakau, historian, but at this time there we have found no Bureau of Conveyances numbers to corroborate this information. Kamakau's wife, and or son, Samuel Mahelona Kamakau, may have sold the property to the Ward family.

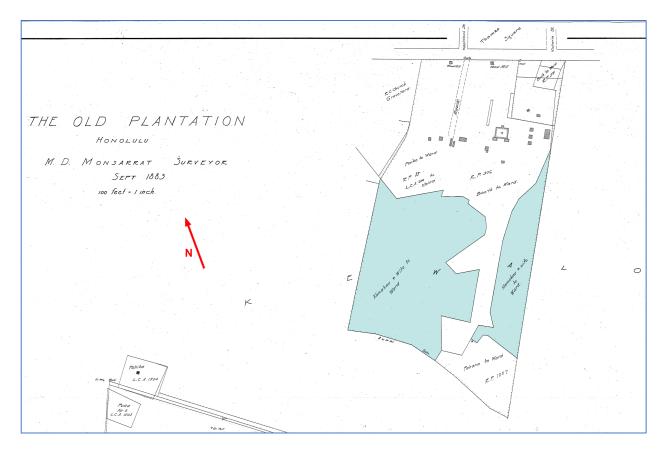


Name of Property

Honolulu, Hawai'i

County and State

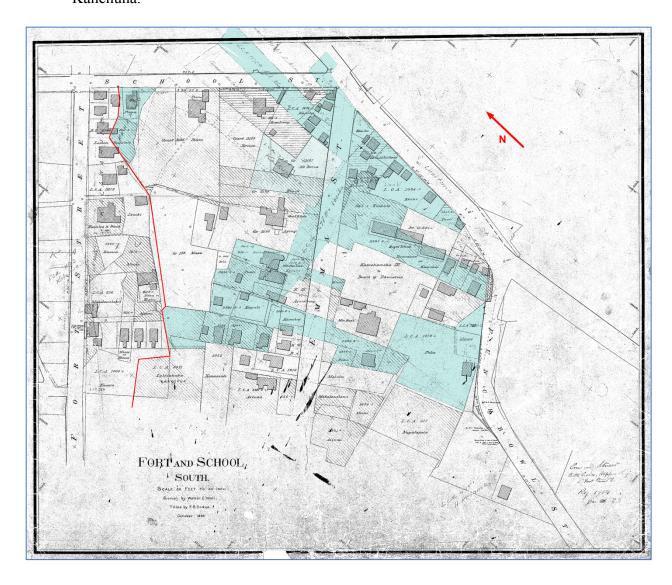
16. 1883 Historic Old Plantation, map Reg1075WIDEtracing showing property owned by Samuel Manaiākalani and Sarah Hainakolo Kamakau (historical maps often retain the names of earlier property owners, or possibly this is his heir, son, Samuel Mahelona Kamakau and wife) in green in the Kewalo Thomas Square area or "The Plains," M.D. Monsarrat, surveyor. It appears that this property surrounds but does not include a pond. The Roman Catholic cemetery is 'Ewa on King Street.



Name of Property

Honolulu, Hawai'i
County and State

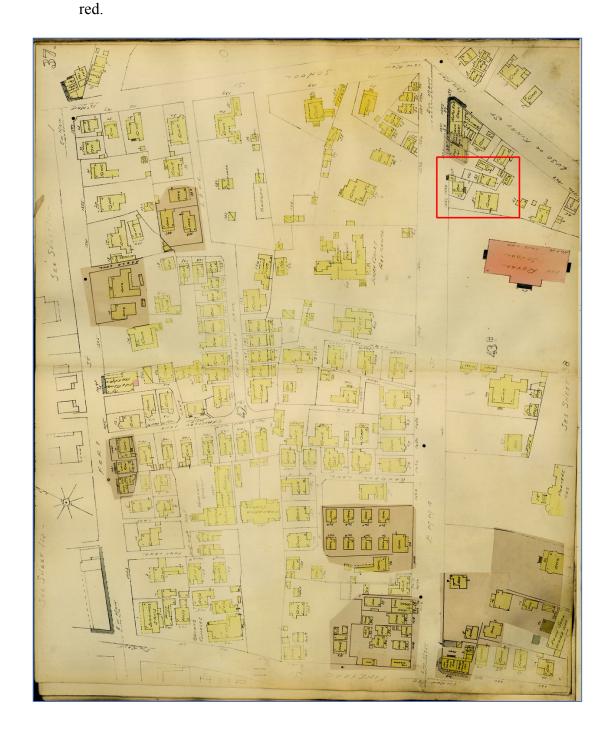
17. 1893 Historic Fort and School South map Reg1714, Walter E. Wall, surveyor. Kahehuna Land Commission Awards are in green. The red line is the 'Ewa "boundary" of Kahehuna.



Name of Property

Honolulu, Hawai'i
County and State

18. 1906 Dakin Fire Insurance map 77-239 of Emma Street near School Street, Kahehuna, Honolulu where Kamakaus, Kepoikais, and Alulis either lived or worked demarked in



Name of Property

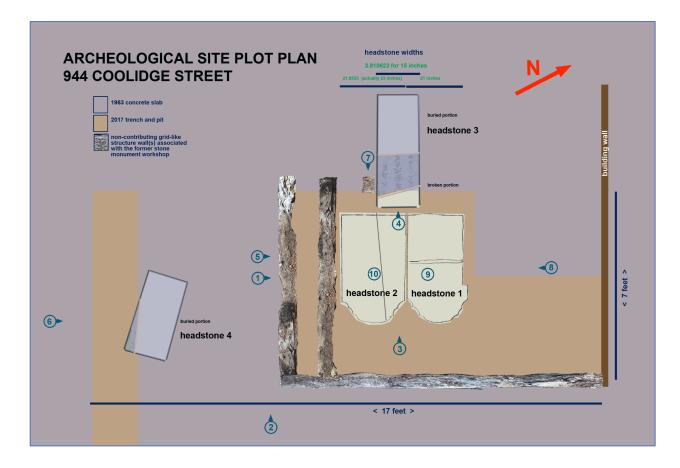
Honolulu, Hawai'i

County and State

Photographs

Submit clear and descriptive photographs. The size of each image must be 1600x1200 pixels (minimum), 3000x2000 preferred, at 300 ppi (pixels per inch) or larger. Key all photographs to the sketch map. Each photograph must be numbered and that number must correspond to the photograph number on the photo log. For simplicity, the name of the photographer, photo date, etc. may be listed once on the photograph log and doesn't need to be labeled on every photograph.

Photo Sketch



Name of Property

Honolulu, Hawai'i

County and State

Photo Log

Name of Property: Otsubo Monument Works

City or Vicinity: Mō'ili'ili

County: Honolulu, State Hawai'i:

Photographer: Laura Ruby

Date Photographed: 2017

Description of Photograph(s) and number, include description of view indicating direction of camera:

Otsubo Monument Works

Photo #1 (HI_Honolulu County_Otsubo Monument Works_0001)
Discovery of first inadvertent find, camera facing *mauka*—northeast compass direction

1 of 11.

Photo #2 (HI_Honolulu County_Otsubo Monument Works_0002)

Overview of site area, camera facing 'Ewa-northwest. The site being considered is seven feet by 17 feet.

2 of 11.

Photo #3 (HI_Honolulu County_Otsubo Monument Works_0003) Headstones 1 and 2 in-situ, camera facing 'Ewa—northwest

3 of 11.

Photo #4 (HI Honolulu County Otsubo Monument Works 0004)

Details of Headstone 3 (and poured-in-place structure cast 'Ewa-Diamond Head), camera facing "Ewa-northwest

4 of 11

United States Department of the Interior
National Park Service / National Register of Historic Places Registration Form
NPS Form 10-900
OMB No. 1024-0018

Otsubo Monument Works	Honolulu, Hawai'i
Name of Property	County and State

Photo #5 (HI_Honolulu County_Otsubo Monument Works_0005) Headstone 1 and 2 in-situ, camera facing *mauka*—northeast

5 of 11.

Photo #6 (HI_Honolulu County_Otsubo Monument Works_0006) Details of Headstone 4, camera facing *mauka*—northeast

6 of 11.

Photo #7 (HI_Honolulu County_Otsubo Monument Works_0007) Excavation of Headstones 1 and 2 in-situ, camera facing Diamond Head—southeast

7 of 11.

Photo #8 (HI_Honolulu County_Otsubo Monument Works_0008) Overview of pit after Headstones 1 and 2 were removed (poured-in-place structure cast 'Ewa-Diamond Head), camera facing *makai*—southwest

8 of 11.

Photo #9 (HI_Honolulu County_Otsubo Monument Works_0009)
Headstone 1, A. Ellen P. Kamakau extricated, camera facing *mauka*—northeast (1 [of 2] artifacts removed, 2 others encased within the sealed pit)

9 of 11.

Photo #10 (HI_Honolulu County_Otsubo Monument Works_0010)
Headstone 2, N. Kepoikai, extricated, camera facing 'Ewa—northwest (2 [of 2] artifacts removed, 2 others encased within the sealed pit)

United States Department of the Interior
National Park Service / National Register of Historic Places Registration Form
NPS Form 10-900
OMB No. 1024-0018

Otsubo Monument Works	Honolulu, Hawai'i
Name of Property	County and State

Photo #11 (HI_Honolulu County_Otsubo Monument Works_0011)
Headstone 1, A. Ellen P. Kamakau, and Headstone 2, N. Kepoikai, relocated and re furbishing in progress, camera facing 'Ewa—northwest (2 other headstones encased within the sealed pit) (Photos #11B and C establishing larger contextual locations of the headstones)

Name of Property

Honolulu, Hawai'i

County and State

Name of Property: Otsubo Monument Works

City or Vicinity: Mō'ili'ili

County: Honolulu, State Hawai'i:

Photographer: Laura Ruby

Date Photographed: 2017

Description of Photograph(s) and number, include description of view indicating direction of camera:

Photo #1 (HI_Honolulu County_Otsubo Monument Works_0001) Discovery of first inadvertent find, camera facing *mauka*—northeast compass direction



Name of Property

Honolulu, Hawai'i
County and State

Photo #2 (HI Honolulu County Otsubo Monument Works 0002) Overview of site area, camera facing 'Ewa-northwest. The site under consideration is seven feet by 17 feet.



Name of Property

Honolulu, Hawai'i
County and State

Photo #3 (HI_Honolulu County_Otsubo Monument Works_0003) Headstones 1 and 2 in-situ, camera facing 'Ewa-northwest



Name of Property

Honolulu, Hawai'i
County and State

Photo #4 (HI Honolulu County Otsubo Monument Works 0004) Details of Headstone 3 (and poured-in-place structure cast 'Ewa-Diamond Head), camera facing "Ewa-northwest







Name of Property

Honolulu, Hawai'i
County and State

Photo #5 (HI_Honolulu County_Otsubo Monument Works_0005) Headstone 1 and 2 in-situ, camera facing mauka-northeast



Name of Property

Honolulu, Hawai'i
County and State

Photo #6 (HI_Honolulu County_Otsubo Monument Works_0006) Details of Headstone 4, camera facing mauka-northeast









Name of Property

Honolulu, Hawai'i
County and State

Photo #7 (HI Honolulu County Otsubo Monument Works 0007) Excavation of Headstones 1 and 2 in-situ, camera facing Diamond Head-southeast

7 of 11.





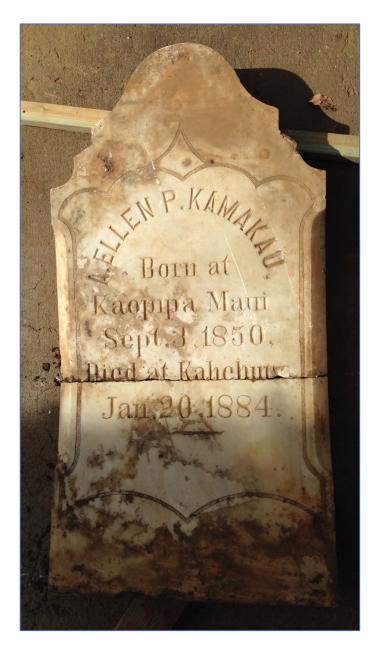
Photo #8 (HI Honolulu County Otsubo Monument Works 0008) Overview of pit after Headstones 1 and 2 were removed (poured-in-place structure cast 'Ewa-Diamond Head), camera facing makai-southwest



Name of Property

Honolulu, Hawai'i
County and State

Photo #9 (HI Honolulu County Otsubo Monument Works 0009) Headstone 1, A. Ellen P. Kamakau extricated, camera facing mauka-northeast (1 [of 2] artifacts removed, 2 others encased within the sealed pit)



Name of Property

Honolulu, Hawai'i
County and State

Photo #10 (HI Honolulu County Otsubo Monument Works 0010) Headstone 2, N. Kepoikai, extricated, camera facing 'Ewa-northwest (2 [of 2] artifacts removed, 2 others encased within the sealed pit)



Name of Property

Honolulu, Hawai'i

County and State

Photo #11 (HI_Honolulu County_Otsubo Monument Works_0011)
Headstone 1, A. Ellen P. Kamakau, and Headstone 2, N. Kepoikai, relocated and re furbishing in progress, camera facing 'Ewa—northwest (2 other headstones encased within the sealed pit)

In 2017 the two extricated Hawaiian headstones—Headstone 1, A. Ellen P. Kamakau and Headstone 2, N. Kepoikai—were placed in this location inside the Moiliili Japanese Cemetery. They are face down in this photo, but they will soon be reassembled, stood upright, and secured on slotted concrete pedestals. The camera facing 'Ewa—northwest. (The dispositions of the two other headstones (the Arakawa Headstone and Blank Headstone), and the non-contributing grid-like wall(s) associated with the former stone monument workshop which were partially excavated are now encased within the Coolidge Street sealed pit. The contractor trenching the site said that further excavating could not be done as it might compromise the strength of the property topping slab. (Please see photos on pp. 114 and 116 for these two stones in situ.)




Name of Property

Honolulu, Hawai'i
County and State

Photo #11 B and C (HI Honolulu County Otsubo Monument Works 0011b and c) Photos #11B and C establish the larger contextual locations of the headstones; B: Left: the Mō'ili'ili Coolidge Street site where the headstones were excavated (left of photo) and the cemetery location (right of the photo); and C: Right: Mō'ili'ili Japanese Cemetery, camera facing 'Ewa-northwest





United States Department of the Interior
National Park Service / National Register of Historic Places Registration Form
NPS Form 10-900
OMB No. 1024-0018

Otsubo Monument Works	Honolulu, Hawai'i		
of Property	County and State		

Addendum A-Historical Events Timeline

Name

1815–Samuel Manaiakalani Kamakau born (b. 1815-d. 1876)

1824– Sarah Hainakilo Kamakau born (b. 1824-d. 1905)

1832–Noa Kepoikai born (b. 1832-d. 1881)

ca. 1847–Land Commission Award LCA 4510-B–Kalena, Kumuula bk 753–5.68 acres–RP 2795 to Kaleimakalii (b. ---d. 1883) Kamehameha III, redistributed Hawaii's traditional system of land use and divided lands that had formerly been held in common and administered by *ali'i* (chiefs) and their *konohiki* (overseers). 23% of land in the islands was awarded to the king (Crown Lands); 40% of the land was awarded to 245 *ali'i* and *konohiki*; and 37% was declared government land. In 1850, the Kuleana Act awarded property to those *maka'āinana* (commoners) who actively petitioned the Land Commission for their house lots and for the land they had been working as tenants. This division was administered by an appointed Land Commission and Court of Claims.

ca. late1840s—Samuel Mahelona Kamakau born (b. ---d. --) (wife and children?)

1848–the Mahele–Land Commission Award–Ali'i Award LCA 7713*O, Apana 39 to Victoria Kamāmalu.

1850–A. Ellen P. Kamakau born (b. 1880-d. 1884)

1862–Kukelani Ka'a'apookalani Kamakau born (only S.M. Kamakau daughter) (b. December 1862, d. --)

1861–Sarai/Sarah Kalai Aluli born (b. 1861-d. 1908) (husband John T. Aluli (b. 1855-d. 1901)

1863–Auwae Noa Kepoikai, Judge born (b. 1863-d. 1911) (wife Rose Daniels)

1872–Sentaro Otsubo born (b. 1872-d. 1952)

1874—Mahele transfer of land to fee simple private property. Victoria Kamāmalu (d. May 29, 1866). Her father Governor Kekuanaoa administered the Victoria K Kamāmalu Estate that eventually became the Bishop Estate.

1876–Japanese sailor Matajuro Arakawa died and was the first seaman to be buried in Makiki Cemetery. In the same enclosure in the Makiki Cemetery there is a monument to the early

United States Department of the Interior
National Park Service / National Register of Historic Places Registration Form
NPS Form 10-900
OMB No. 1024-0018

Otsubo Monument Works	Honolulu, Hawai'i
Name of Property	County and State

seventeen Japanese seamen at the Makiki Cemetery, and there is also a *Gannen Imin* monument for the first Issei arriving in Hawai'i in 1868.

ca. 1893–first Japanese Issei arrive in Mōʻiliʻili–locus Triangle Park.

ca. 1923–Henry Hausten bulldozed Loko Pa'akea and surrounding area raising it to 1-4 feet in elevation.

1923-24—Sentaro Otsubo bought the 944 Coolidge Street property and set up his Otsubo Monument Works business (listed in 2017 as commercial) and residence.

1952-Sentaro Otsubo died.

1963–Kenjiro and Yakue Otsubo Natsuyama and Yone Otsubo constructed a new building on a full-property concrete slab.

2017 (March 21)—An excavator digging a pit for the restaurant grease trap uncovered two headstones with fragments. Later that month another two headstones were uncovered within this archeological layer; soil samples were taken and analyzed. The excavation site is now cemented over, and this report has been presented to the SHPD Archeological Branch.

United States Department of the Interior	
National Park Service / National Register	of Historic Places Registration Form
NPS Form 10-900	OMB No. 1024-0018

Otsubo Monument Works	Honolulu, Hawai'i
Name of Property	County and State

Addendum B–Property Transfers
Property Transfers for TMK 2-7-009: 034–944 Coolidge Street, Honolulu HI 96826 (R.P. 4475 and 7789: LCA 7713 Apana 39)

DATE	LIBER	TRANSACTION	COST	AREA	DESCRIPTION
1848 Jan	Buke Mahele 1-6 (6-11) (Mahele Book 1, 3, 5 (6, 8, 10)	Award Victoria Kamāmalu lands in the Mahele by the Moʻi (alodio)		Claimed whole 'ili	Ali'i Award LCA 7713*O, Apana 39 RP 7789 (and RP 4475) to Victoria Kamāmalu in Kapa'akea, 'Ili ma Waikīkī, Kona (Victoria Kamāmalu died May 29, 1866 [father Kekuanaoa administered V.K. Estate— which later became the Bishop Estate])
1911 May 22 through 1916 July 26	Bk340/pp498-99; Bk448/pp265- 267; p430	Deed—smaller portion included access to Quarry; larger portion included King St property	\$1,730; later money transfer of \$3,750	61,556 sq ft; and 14.325 A	HC&D Deeded from Bishop Estate; then Charles M. Cooke Deeded from HC&D
1917 Sep 6 and Sep 7	Bk475/p240-42 and p430	Deed	\$7,000	14.325 A.	Jonah Kumalae and wife Deeded from Charles M. Cooke, Ltd.
1919 Jan 24 and June 23	Bk508/p429-31	Deed	\$25,000		George P. Cooke Deeded from Jonah Kumalae & wf Por. of Apana 39 R.P.7789 Kul.7713 King St.
1920 Mar 5 and Mar 23	Bk550/p219	Agreement			Addl/Change Bank of Hawaiʻi, Ltd. from George P. Cooke, &wf
1923 Apr 4 and Apr 5	Bk 683/p115	Agreement	to sell for \$45,000	11.226A	H. Mirikitani, et al received from George P. Cooke, &wf Por of R.P.7789 Kul.7713 Ap39 King St.
1923 Apr 4 and Apr 5	Bk683/p115	Agreement	to sell for \$45,000	11.226A	Leahi Investment & Land Co. (H. Mirikatani, et al) and George P. Cooke &wf
1923 Sep 6 and Sep 11	Bk699/p29	Par./Rel. [Partial Release of Mortgage]		Lot No. 1, in Block "C" of the Mirikatani	George P. Cooke and Bank of Hawai'i, Ltd. (Note: this is when Cooke paid part of his mortgage on land

United States Department of the Interior National Park Service / National Register of Historic Places Registration Form NPS Form 10-900 OMB No. 1024-0018

Otsubo	Monument	Works

Name of Property

Honolulu, Hawai'i
County and State

				Tract–File plan no. Reg map 233	including the future Otsubo property.)
1923 Dec 11	Bk711/pp154-58 [from Otsubo Deed of Jan. 1924]	Deed	"one dollar in her hand paid"		Frederick E. Steere & wf Charlotte D.I. Steere purchased from George P. Cooke
1924 Jan 23 and Jan 29	Bk722/p31-33	Deed	\$1,800	Lot 1 Blk C Mirikitani Tract	Sentaro Otsubo (Grantee) purchased from Frederick E. Steere & wf (Grantor)
1932	TMK Plat Map 2-7-09: 034			3314 sq ft	Sentaro Otsubo owner
1941 Sep 5 and Oct 1	Bk1666/p497-98	Deed	\$1 and aloha	Lot 1 Blk C Mirikitani Tract	Kenjiro and Yakue Natsuyama hsb&wf from Sentaro and Yone Otsubo hsb&wf
1954 Feb 26 and Mar 31	2806/p487-89	Deed	\$2,545	688 sq ft— Portion of Lot 1, Block C of McKinley Park Tract minus 15 ft	Conveyed to the City and County of Honolulu for S. King St. widening (makai side) from Kenjiro and Yakue Natsuyama & Yakue Otsubo (widow)
1989		Lease–ground floor			Space lease with restaurant "Silver Spoon"
1990 Oct 26		Deed	\$1 and aloha	3,314 sq. ft.	Kenjiro & Yakue Natsuyama conveyed property to Kenjiro & Yakue Natsuyama Revocable Living Trust

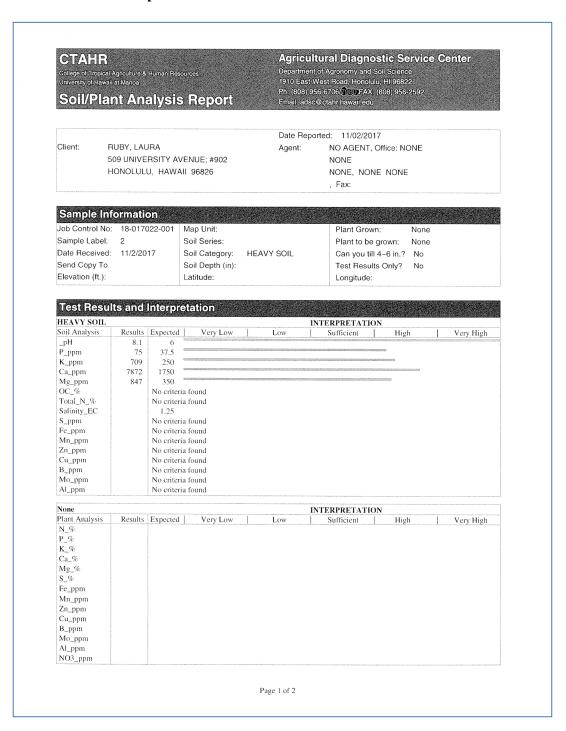
Otsubo	Monument	Works

Name of Property

Honolulu, Hawai'i

County and State

Addendum C-Soil Sample Results



Otsubo Monument Works Name of Property Honolulu, Hawai'i County and State

Job Control No: 18-017022-001 **Problem Description** Fertilizer and Lime Recommendations Total Nutrient Requirement (lbs/Acre): Nitrogen: Phosphorus: 0 Potassium: 0 Fertilizer / Lime Material Total Amount (lbs/Acre) Applications Cost Estimate (\$/Acre) Comments --- GENERAL INFORMATION ---- Please indicate the soil series when submitting your soil samples. Knowing levels of sulfur and micronutrients in plants is also important. For proper diagnosis, tissue analysis is needed. o The pH of all the samples is very high and this will cause micronutriients like iron, copper, and zinc to become less available for crop uptake wnd may cause yellowing and stunted growtth in crops. o Sulfur can be incorporated to help lower the pH. All of the nutrients are adequate or high. o Fertilizer like ammonium sulfate (21-0-0) can be used for Nitrogen. The ammonium sulfate will also help to lower the pH. o We recommend that you adopt a nutrient monitoring approach by retaining this sample report for comparison with future samples. NOTE: The interpretations are based on Fact Sheet No. 3 "Adequate Nutrient Levels in Soils and Plants in Hawaii." To help improve future recommendations, please answer the following questions, photocopy this form and return it to above address. 1. Did you need to modify the recommendation? if so, how? 2. Did your plants improve? Please give unit area yield before and after the recommendation was applied. FEEDBACK

Page 2 of 2

Name of Property

Honolulu, Hawai'i

County and State



Client: RUBY, LAURA

RUBY, LAURA 509 UNIVERSITY AVENUE; #902 Agent: NO AGENT, Office: NONE

NONE

Date Reported: 11/02/2017

HONOLULU, HAWAII 96826 NONE, NONE NONE

, Fax:

Sample Information		
Job Control No: 18-017022-002	Map Unit:	Plant Grown: None
Sample Label: 3A & 4	Soil Series:	Plant to be grown: None
Date Received: 11/2/2017	Soil Category: HEAVY SOIL	Can you till 4~6 in.? No
Send Copy To	Soil Depth (in):	Test Results Only? No
Elevation (ft.):	Latitude:	Longitude:

Test Resu	Its and	Interpret	ation							
HEAVY SOIL				Konselmentimen		IN	TERPRETAT	ION		
Soil Analysis	Results	Expected	Very Low	1	Low		Sufficient	1	High	Very High
_pH	8.4	6		***************************************						
P_ppm	42	37.5			Control of the second	et to reches to the re-				
K_ppm	591	250								
Ca_ppm	8757	1750								
Mg_ppm	780	350		OF STREET						
OC_%		No criteria	found							
Total_N_%		No criteria	found							
Salinity_EC		1.25								
S_ppm		No criteria	found							
Fe_ppm		No criteria	found							
Mn_ppm		No criteria	found							
Zn_ppm		No criteria	found							
Cu_ppm		No criteria	found							
B_ppm		No criteria	found							
Mo_ppm		No criteria	found							
Al_ppm		No criteria	found							

None	e INTERPRETATION							
Plant Analysis	Results	Expected	Very Low	Low	Sufficient	High	Very High	
N_%								
P_%								
K_% Ca_% Mg_% S_%								
Ca_%								
Mg_%								
S_%								
Fe_ppm								
Mn_ppm								
Zn_ppm Cu_ppm								
Cu_ppm								
B_ppm								
Mo_ppm								
Al_ppm NO3_ppm								
NO3_ppm								

Page 1 of 2

United States Department of the Interior
National Park Service / National Register of Historic Places Registration Form
NPS Form 10-900
OMB No. 1024-0018

Otsubo Monument Works Honolulu, Hawai'i Name of Property County and State Job Control No: 18-017022-002 **Problem Description** Fertilizer and Lime Recommendations Total Nutrient Requirement (lbs/Acre): Nitrogen: 200 Phosphorus: 0 Potassium: 0 Fertilizer / Lime Material Total Amount (lbs/Acre) Applications Cost Estimate (\$/Acre) Fertilizer: 21-0-0 952 split into 2 applns. 152 Comments --- GENERAL INFORMATION ---o Please indicate the soil series when submitting your soil samples. o Knowing levels of sulfur and micronutrients in plants is also important. For proper diagnosis, tissue analysis is needed. o Split the fertilizer into several applications before planting and thereafter once every 3~4 weeks until the total amount has been applied. o We recommend that you adopt a nutrient monitoring approach by retaining this sample report for comparison with future samples. NOTE: The interpretations are based on Fact Sheet No. 3 "Adequate Nutrient Levels in Soils and Plants in Hawaii." To help improve future recommendations, please answer the following questions, photocopy this form and return it to above address. 1. Did you need to modify the recommendation? if so, how? 2. Did your plants improve? Please give unit area yield before and after the recommendation was applied. FEEDBACK

Page 2 of 2

Name of Property

Honolulu, Hawai'i

County and State



509 UNIVERSITY AVENUE; #902 NONE
HONOLULU, HAWAII 96826 NONE, NONE NONE
, Fax:

Sample Information Job Control No: 18-017022-003 Map Unit: Plant Grown: Sample Label: 3 Soil Series: Plant to be grown: None Date Received: 11/2/2017 Soil Category: HEAVY SOIL Can you till 4~6 in.? No Send Copy To Soil Depth (in): Test Results Only? No Elevation (ft.): Latitude: Longitude:

HEAVY SOIL		estrocolore en estado esta			INTERPRETATIO	N	
Soil Analysis	Results	Expected	Very Low	Low	Sufficient	High	Very High
_pH	8.3	6					
P_ppm	40	37.5					
K_ppm	539	250				100000009	
Ca_ppm	7911	1750				NGA TERRITORIA POLICIONA	
Mg_ppm	737	350					
OC_%		No criteria f	ound				
Total_N_%		No criteria f	ound				
Salinity_EC		1.25					
S_ppm		No criteria f	ound				
Fe_ppm		No criteria I	ound				
Mn_ppm		No criteria f	ound				
Zn_ppm		No criteria f	ound				
Cu_ppm		No criteria f	ound				
B_ppm		No criteria f	ound				
Mo_ppm		No criteria t	ound				
Al_ppm		No criteria f	ound				

None		***************************************			INTERPRETATIO	N	
Plant Analysis	Results	Expected	Very Low	Low	Sufficient	High	Very High
N_%				The state of the s		N. C.	- L
P_%							
K_%							
K_% Ca_% Mg_% S_%							
Mg_%							
S_%							
Fe_ppm							
Mn_ppm							
Zn_ppm							
Cu_ppm							
B_ppm							
Mo_ppm							
Al_ppm							
NO3_ppm							

Page 1 of 2

Otsubo Monument Works Name of Property Honolulu, Hawai'i County and State

Job Control No: 18-017022-003

Problem Description

Fertilizer and Lime Recomm	endations		
Total Nutrient Requirement (lbs/Acre):	Nitrogen: 200	Phosphorus: 0	Potassium: 0
Fertilizer / Lime Material	Total Amount (lbs/Acre)	Applications	Cost Estimate (\$/Acre)
Fertilizer: 21-0-0	952	split into 2 applns.	152

Comments

- --- GENERAL INFORMATION ----
- o Please indicate the soil series when submitting your soil samples.
- o Knowing levels of sulfur and micronutrients in plants is also important. For proper

diagnosis, tissue analysis is needed.

- o Split the fertilizer into several applications before planting and thereafter once every 3~4
- weeks until the total amount has been applied.

 o We recommend that you adopt a nutrient monitoring approach by retaining this sample report for comparison with
- future samples.

NOTE:

The interpretations are based on Fact Sheet No. 3 "Adequate Nutrient Levels in Soils and Plants in Hawaii."

To help improve future recommendations, please answer the following questions, photocopy this form and return it to above address.

- 1. Did you need to modify the recommendation? if so, how?
- 2. Did your plants improve? Please give unit area yield before and after the recommendation was applied.

FEEDBACE	<			

Page 2 of 2

Name of Property

Honolulu, Hawai'i

County and State



, Fax:

Sample Information		Harris Committee Com Linear Committee Com
Job Control No: 18-017022-004	Map Unit:	Plant Grown: None
Sample Label: 3 MAKAI	Soil Series:	Plant to be grown: None
Date Received: 11/2/2017	Soil Category: HEAVY SOIL	Can you till 4~6 in.? No
Send Copy To	Soil Depth (in):	Test Results Only? No
Elevation (ft.):	Latitude:	Longitude:

Test Resu	Its and	Interpret	ation			Professional State			
HEAVY SOIL INTERPRETATION									
Soil Analysis	Results	Expected	Very Low		Low	Sufficient	High	Very High	
_pH	8	6					COMMITTEE STATE OF THE STATE OF	CONTROL OF THE PROPERTY OF THE	
P_ppm	136	37.5		WALLOUIS IN					
K_ppm	844	250	200200						
Ca_ppm	8235	1750							
Mg_ppm	1058	350		1250102007200					
OC_%		No criteria	found						
Total_N_%		No criteria	found						
Salinity_EC		1.25							
S_ppm		No criteria	found						
Fe_ppm		No criteria	found						
Mn_ppm		No criteria	found						
Zn_ppm		No criteria	found						
Cu_ppm		No criteria	found						
B_ppm		No criteria	found						
Mo_ppm		No criteria	found						
Al_ppm		No criteria	found						

None					INTERPRETATION	ON	
Plant Analysis	Results	Expected	Very Low	Low	Sufficient	High	Very High
N_%				 		description of the second of t	and a second account of the second of the se
P_%							
K_%							
Ca_%							
K_% Ca_% Mg_%							
S_%							
Fe_ppm							
Mn_ppm							
Zn_ppm							
Cu_ppm							
B_ppm							
Mo_ppm							
Al_ppm							
NO3_ppm							

Page 1 of 2

Otsubo Monument Works Name of Property Honolulu, Hawai'i County and State

Job Control No: 18-017022-004

Problem Description

Fertilizer and Lime Recomm	endations		
Total Nutrient Requirement (lbs/Acre):	Nitrogen: 200	Phosphorus:	Potassium:
Fertilizer / Lime Material	Total Amount (lbs/Acre)	Applications	Cost Estimate (\$/Acre)
Fertilizer: 21-0-0	952	split into 2 applns.	152

Comments

- ---- GENERAL INFORMATION ----
- o Please indicate the soil series when submitting your soil samples.
- o Knowing levels of sulfur and micronutrients in plants is also important. For proper

diagnosis, tissue analysis is needed.

 We recommend that you adopt a nutrient monitoring approach by retaining this sample report for comparison with future samples.

NOTE:

The interpretations are based on Fact Sheet No. 3 "Adequate Nutrient Levels in Soils and Plants in Hawaii."

To help improve future recommendations, please answer the following questions, photocopy this form and return it to above address.

- 1. Did you need to modify the recommendation? if so, how?
- 2. Did your plants improve? Please give unit area yield before and after the recommendation was applied.

FEEDBACK			
			THE PROPERTY OF THE PROPERTY O

Page 2 of 2

Name of Property

Honolulu, Hawai'i

County and State

CTAHR

Agricultural Diagnostic Service Center

College of Tropical Agriculture & Human Resources University of Hawaii at Manoa

Department of Agronomy and Soil Science 1910 East-West Road, Honolulu, HI 96822 Ph. (808) 956-6706 (1930) FAX: (808) 956-2592 Email: adsc@ctahr.hawaii.edu

Soil/Plant Analysis Report

Date Reported: 11/02/2017

Client: RUBY, LAURA

Agent: NO AGENT, Office: NONE

509 UNIVERSITY AVENUE; #902

NONE

HONOLULU, HAWAII 96826

NONE, NONE NONE

, Fax:

Sample Information

Job Control No: 18-017022-005 Map Unit:
Sample Label: 3 AB MAKAI Soil Series:
Date Received: 11/2/2017 Soil Category: HEAVY SOIL

Plant Grown: None
Plant to be grown: None
Can you till 4~6 in.? No
Test Results Only? No

Send Copy To Soil Depth (in): Elevation (ft.): Latitude:

Longitude:

HEAVY SOIL						IN	TERPRETATIO	N		
Soil Analysis	Results	Expected	Very Low		Low		Sufficient	High		Very High
_pH	7.7	6 ***								Ciponethinhelesia Ciponethinhelesia
P_ppm	206	37.5				BENEVER BENEVER CO				10
K_ppm	1223	250								
Ca_ppm	6606	1750								
Mg_ppm	1120	350			1020004000222700000					
OC_%		No criteria found								
Total_N_%		No criteria found								
Salinity_EC		1.25								
S_ppm		No criteria found								
Fe_ppm		No criteria found								
Mn_ppm		No criteria found								
Zn_ppm		No criteria found								
Cu_ppm		No criteria found								
B_ppm		No criteria found								
Mo_ppm		No criteria found								
Al_ppm		No criteria	found							

None				INTERPRETATION			
Plant Analysis	Results	Expected	Very Low	Low	Sufficient	High	Very High
N_%							
P_%							
K_%							
Ca_% Mg_%							
Mg_%							
S_%							
Fe_ppm							
Mn_ppm							
Zn_ppm							
Cu_ppm							
B_ppm							
Mo_ppm							
Al_ppm							
NO3_ppm							

Page 1 of 2

United States Department of the Interior
National Park Service / National Register of Historic Places Registration Form
NPS Form 10-900
OMB No. 1024-0018

Honolulu, Hawai'i Otsubo Monument Works Name of Property County and State Job Control No: 18-017022-005 **Problem Description Fertilizer and Lime Recommendations** Total Nutrient Requirement (lbs/Acre): Nitrogen: 200 Phosphorus: 0 Potassium: 0 Fertilizer / Lime Material Total Amount (lbs/Acre) Applications Cost Estimate (\$/Acre) Fertilizer: 21-0-0 952 split into 2 applns. Comments --- GENERAL INFORMATION ---o Please indicate the soil series when submitting your soil samples. o Knowing levels of sulfur and micronutrients in plants is also important. For proper diagnosis, tissue analysis is needed. o We recommend that you adopt a nutrient monitoring approach by retaining this sample report for comparison with future samples. NOTE: The interpretations are based on Fact Sheet No. 3 "Adequate Nutrient Levels in Soils and Plants in Hawaii." To help improve future recommendations, please answer the following questions, photocopy this form and return it to above address. 1. Did you need to modify the recommendation? if so, how? 2. Did your plants improve? Please give unit area yield before and after the recommendation was applied. FEEDBACK

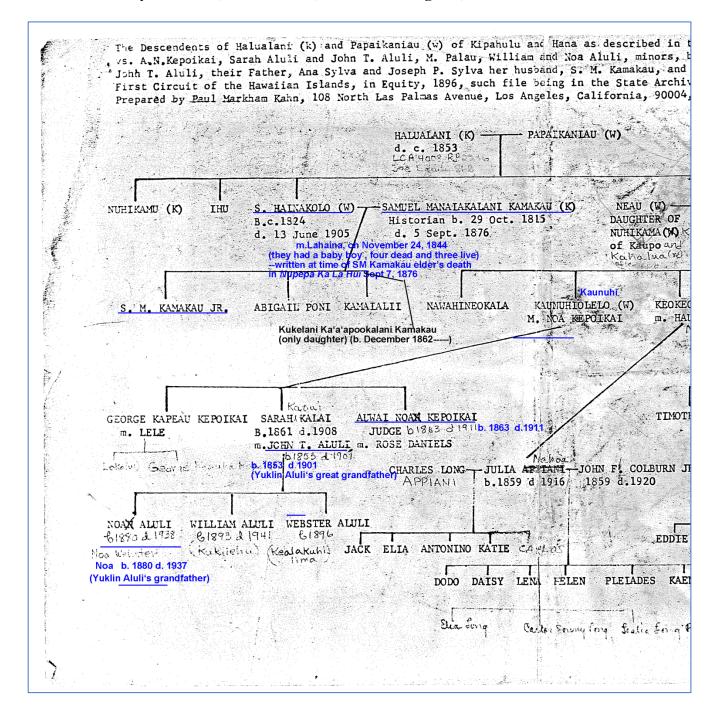
Page 2 of 2

Name of Property

Honolulu, Hawai'i

County and State

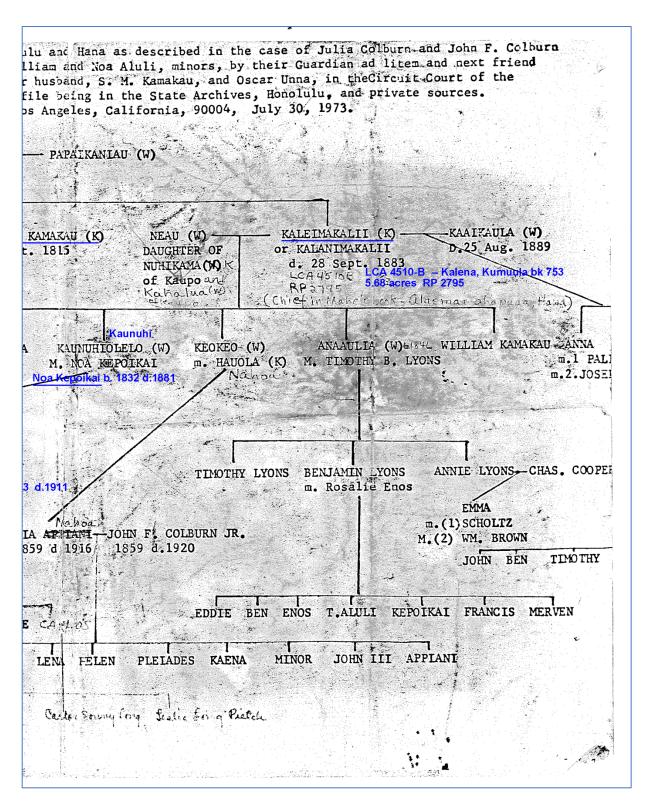
Addendum D-Descendents of Halualani (k) and Papaikaniau (w) of Kipahulu and Hana and Succeeded by Their Son, Kaleimakalii, and Their Daughter, Hainakolo



Name of Property

Honolulu, Hawai'i

County and State



Name of Property

Honolulu, Hawai'i

County and State

Addendum E-Later Descendants of the Kamakau Line

*John Boniface Kamakau-b. ca. 1885, d. 1950s

brother Edward Philip Kamakau b. 1896 in Waiohuli (father in Kaupo) brother Samuel?

-information provided by William Billy Adolpho (Portuguese hanai grandson)

(82 in 2017)

510-396-3484

address

Tracy CA

Waiola?

-information provided by Jennie Kahlbaum (Hawaiian hanai granddaughter)

(Jenny and Billy cousins)

259-5243

41-686 Alakoa

Waimanalo HI

Mary Hoohie Kamakau Correa b. Kula TH Hawaii Jan. 11, 1915, d. April 12, 1994

*Grandfather Noah (2) Kamakau-b. June 5, 1860-Kaupo-d. July 15, 1941

Grandmother Mary Hookano Kamakau

*Great great grandfather (Noa's father) Kalio (sp?) Kamakau

Great great grandmother (Noa's mother) Kamailua

Noa (Noah) buried in Haleakala (Kula) Hawaiian Church Cemetery—he was catholic not protestant

His mother and father active in Holy Ghost Church--luau etc –both buried there

-information provided by Myrna Correa Briggs 619 500-5779 1715 Rolling Water Dr #3 Chula Vista CA 91915 myrnabriggs@hotmail.com

*Samuel Kaleimakaii great-grandfather—b. July 21, 1843–Kipahulu Maui

*John Boniface Kamakau grandfather (1930 lived on Waialae Ave) [see above]

United States Department of the Interior
National Park Service / National Register of Historic Places Registration Form
NPS Form 10-900
OMB No. 1024-0018

Otsubo Monument Works	Honolulu, Hawai'i
Name of Property	County and State

Makue Kalani "Katherine" Kamakau (1930 lived on Waialae Ave)

-information provided by Samuel Barlahan–Sam 808 357-2681 3076 Iolani ST Apt #B Pukalani HI 96768

-information provided by Victoria Vicky Kamakau Purdy760-2133146 KaahauheaKula, Maui

(Kaniu P. Hapakuka called me for Vicky 344-6703)

Paperwork Reduction Act Statement: This information is being collected for applications to the National Register of Historic Places to nominate properties for listing or determine eligibility for listing, to list properties, and to amend existing listings. Response to this request is required to obtain a benefit in accordance with the National Historic Preservation Act, as amended (16 U.S.C.460 et seq.).

Estimated Burden Statement: Public reporting burden for this form is estimated to average 100 hours per response including time for reviewing instructions, gathering and maintaining data, and completing and reviewing the form. Direct comments regarding this burden estimate or any aspect of this form to the Office of Planning and Performance Management. U.S. Dept. of the Interior, 1849 C. Street, NW, Washington, DC.