Name of Property

Hawai'i, Hawai'i
County and State

Photo #23 (HI_Hawai'i County_Honoka'aMPS_Matsujiro Fujino Property_0023)

Interior: Storage area, camera facing north-northwest

Photographer: Laura Ruby



Name of Property

Hawai'i, Hawai'i

County and State

Photo #24 (HI_Hawai'i County_Honoka'aMPS_Matsujiro Fujino Property_0024)

Interior: Dining room and kitchen, camera facing north-northwest

Photographer: Laura Ruby



Name of Property

Hawai'i, Hawai'i

County and State

Photo #25 (HI_Hawai'i County_Honoka'aMPS_Matsujiro Fujino Property_0025)


Interior: Kitchen, camera facing west Photographer: Laura Ruby



Name of Property

Hawaiʻi, Hawaiʻi County and State

Photo #26 (HI_Hawai'i County_Honoka'aMPS_Matsujiro Fujino Property_0026) Interior: Studio apartment (former kitchen), camera facing west Photographer: Laura Ruby



Name of Property

Hawai'i, Hawai'i

County and State

Photo #27 (HI_Hawai'i County_Honoka'aMPS_Matsujiro Fujino Property_0027) Interior: Studio apartment (former kitchen), camera facing north-northwest Photographer: Laura Ruby



Name of Property

Hawaiʻi, Hawaiʻi County and State

Photo #28 (HI_Hawai'i County_Honoka'aMPS_Matsujiro Fujino Property_0028) Waipi'o-side lanai, camera facing northeast
Photographer: Ross Stephenson



Name of Property


Hawai'i, Hawai'i

County and State

Photo #29 (HI_Hawai'i County_Honoka'aMPS_Matsujiro Fujino Property_0029)

Interior: Bathroom A, camera facing south-southeast

Photographer: Laura Ruby



United States Department of the Interior National Park Service / National Register of Historic Places Registration Form NPS Form 10-900 OMB No. 1024-0018

Matsujiro Fujino Property

Name of Property

Hawai'i, Hawai'i

County and State

Photo #30 (HI_Hawai'i County_Honoka'aMPS_Matsujiro Fujino Property_0030)

Interior: Bathroom A, camera facing north-northeast

Photographer: Laura Ruby




Name of Property

Hawaiʻi, Hawaiʻi County and State

Photo #31 (HI_Hawai'i County_Honoka'aMPS_Matsujiro Fujino Property_0031)

Interior: Bathroom B, camera facing south

Photographer: Laura Ruby



Name of Property

Hawai'i, Hawai'i

County and State

Photo #32 (HI_Hawai'i County_Honoka'aMPS_Matsujiro Fujino Property_0032)

Interior: Bathroom B, camera facing north-northeast

Photographer: Laura Ruby



Name of Property

Hawai'i, Hawai'i

County and State

Photo #33 (HI_Hawai'i County_Honoka'aMPS_Matsujiro Fujino Property_0033)

Interior: Apartment bedroom D, camera facing southeast

Photographer: Laura Ruby




Name of Property

Hawai'i, Hawai'i

County and State

Photo #34 (HI_Hawai'i County_Honoka'aMPS_Matsujiro Fujino Property_0034) Interior: Apartment bedroom D, camera facing northeast Photographer: Laura Ruby




Name of Property

Hawai'i, Hawai'i
County and State

Photo #35 (HI_Hawai'i County_Honoka'aMPS_Matsujiro Fujino Property_0035)

Interior: Living room with tokonoma, camera facing north

Photographer: Laura Ruby




Name of Property

Hawaiʻi, Hawaiʻi County and State

Photo #36 (HI_Hawai'i County_Honoka'aMPS_Matsujiro Fujino Property_0036)

Interior: Living room, camera facing southwest

Photographer: Laura Ruby



United States Department of the Interior National Park Service / National Register of Historic Places Registration Form NPS Form 10-900 OMB No. 1024-0018

Matsujiro Fujino Property

Name of Property

Hawai'i, Hawai'i
County and State

....

Photo #37 (HI_Hawai'i County_Honoka'aMPS_Matsujiro Fujino Property_0037)

Interior: Apartment bedroom A, camera facing northwest

Photographer: Ross Stephenson



Name of Property

Hawai'i, Hawai'i

County and State

Photo #38 (HI_Hawai'i County_Honoka'aMPS_Matsujiro Fujino Property_0038)

Interior: Apartment bedroom A, camera facing south-southeast

Photographer: Ross Stephenson



Name of Property


Hawai'i, Hawai'i

County and State

Photo #39 (HI_Hawai'i County_Honoka'aMPS_Matsujiro Fujino Property_0039)

Interior: Apartment bedroom B, camera facing east

Photographer: Laura Ruby



United States Department of the Interior
National Park Service / National Register of Historic Places Registration Form
NPS Form 10-900
OMB No. 1024-0018

Matsujiro Fujino Property

Name of Property

Hawai'i, Hawai'i

County and State

Photo #40 (HI_Hawai'i County_Honoka'aMPS_Matsujiro Fujino Property_0040)

Interior: Apartment bedroom B, camera facing east-southeast

Photographer: Ross Stephenson




Name of Property

Hawai'i, Hawai'i
County and State

Photo #41 (HI_Hawai'i County_Honoka'aMPS_Matsujiro Fujino Property_0041)

Interior: Apartment bedroom C, camera facing north-northeast

Photographer: Laura Ruby



United States Department of the Interior
National Park Service / National Register of Historic Places Registration Form
NPS Form 10-900
OMB No. 1024-0018

Matsujiro Fujino Property

Name of Property


Hawai'i, Hawai'i

County and State

Photo #42 (HI_Hawai'i County_Honoka'aMPS_Matsujiro Fujino Property_0042)

Interior: Apartment bedroom C, camera facing south

Photographer: Ross Stephenson



Name of Property

Hawaiʻi, Hawaiʻi County and State

Photo #43 (HI_Hawai'i County_Honoka'aMPS_Matsujiro Fujino Property_0043)

Interior: Basement living room, camera facing south-southeast

Photographer: Laura Ruby



United States Department of the Interior National Park Service / National Register of Historic Places Registration Form NPS Form 10-900 OMB No. 1024-0018

Matsujiro Fujino Property

Name of Property

Hawai'i, Hawai'i

County and State

Photo #44 (HI_Hawai'i County_Honoka'aMPS_Matsujiro Fujino Property_0044)

Interior: Basement living room, camera facing northeast

Photographer: Laura Ruby



Name of Property


Hawai'i, Hawai'i

County and State

Photo #45 (HI_Hawai'i County_Honoka'aMPS_Matsujiro Fujino Property_0045)

Interior: Basement bedroom A; camera facing northeast

Photographer: Laura Ruby



United States Department of the Interior National Park Service / National Register of Historic Places Registration Form NPS Form 10-900 OMB No. 1024-0018

Matsujiro Fujino Property

Name of Property


Hawai'i, Hawai'i

County and State

Photo #46 (HI_Hawai'i County_Honoka'aMPS_Matsujiro Fujino Property_0046)

Interior: Basement bedroom B, camera facing northeast

Photographer: Laura Ruby



Name of Property

Hawai'i, Hawai'i
County and State

Photo #47a/b (HI_Hawai'i County_Honoka'aMPS_Matsujiro Fujino Property_0047a/b) Exterior: Noncontributing garage, before and during refurbishing, camera facing east-northeast Photographer: Laura Ruby and Ross Stephenson

47a and b of 48.





Name of Property

Hawaiʻi, Hawaiʻi County and State

Photo #48 (HI_Hawai'i County_Honoka'aMPS_Matsujiro Fujino Property_0048) Interior: Noncontributing garage (before refurbishing), camera facing east-northeast Photographer: Ross Stephenson



latsu				

Name of Property

Hawaiʻi, Hawaiʻi County and State

ADDENDUM A Fujino Property Timeline

- 1906–Matsujiro Fujino arrived in Hawai'i on *Doric* in 1906 at 25 as a laborer. (born in 1881).
- 1907-Kise, wife, joined Matsujiro in Honoka'a on Siberia (born 1885).
- 1909–Matsujiro listed as a confectioner (*Husted's Directory* pg. 673; 1912–confectioner: *Husted Directory* p.792); 1913–Matsujiro was a confectioner (Fugino is misspelled in the 1913 *Husted Directory* p. 828).
- 1910–U.S.Census lists Matsujiro as a merchant.
- 1910-1933 ca.—Matsujiro salesman of coffins and theatre operator.
- 1914–M Fujino listed as watchmaker as well as confectioner (*Polk-Husted Directory* Vol. XXI, p. 742).
- 1917-Takeko, daughter (born).
- 1919-1923—"Fujino M. general store" (business directories list "Fujino M. general store") (it is possible that this store was located elsewhere in town or at the Honoka'a Theatre)
- 1920-1921 ca.—Matsujiro linked with Manki Harunaga and the Honoka'a Theatre.
- 1922-Kazutoshi, "Cabby," son (born).
- 1925-1935—constructed and opened own M. Fujino Store and residence in "Uptown." "FUJINO M Dealer in General Merchandise Dry Goods Groceries Tobacco and Cold Drinks, Honokaa P.O. Box 24, (later P.O. Box 174), Honokaa Tel 3 White. Initial construction showed the two buildings separate, but they were later joined, easing movement between store and residence (kitchen, dining, and bath attached to commercial building—*furo* likely located there, as a *furo*-like bathtub and scrubbing shower were noted prior to the 2017 renovation).
- 1928–Sachiko Fujino Ishihara (born). She worked in the store.
- 1941-property deeded to Takeko from father and mother.
- 1943–Kazutoshi enlisted in 442nd Regimental Combat Team Battalion.
- 1954-Matsujiro died.
- 1948-Kazutoshi graduated from University of Hawai'i.
- 1952-1980–Kazutoshi was postmaster and lived in the Fujino family residence (retirement at 58 in 1980).
- 1957–M. Fujino Store closed.
- 1964-Kise died.
- 1972–Takeko died
- 1980+–After retirement Kazutoshi worked for Raleigh's Cash & Carry.
- 2008-Kazutoshi died.

United States Department of the Interior
National Park Service / National Register of Historic Places Registration Form
NPS Form 10-900
OMB No. 1024-0018

Matsujiro Fujino Property	Hawaiʻi, Hawaiʻi
Name of Property	County and State

ADDENDUM B Fujino Property Transfers

DATE	LIBER	TRANS ACTION	COST	AREA	DESCRIPTION
6/2/1850	Grant	Land	\$5	122.3 acres	From Kamehameha III to Chief William Pitt Leleiohoku:
	Book	Commis			LCA: 9971: Apana 5 in Pa'alaea Ahupua'a.
	10, p.	sion			
	596	Award			
6/15/1850	4/166	Probate	N/A	122.3 acres	From Leleiohoku to John Pitt Leleiohoku (son): Received estate of his father through his guardian Luka Keelikolani.
8/7/1874	39/496	Deed	\$200	122.3 acres	From Luka Keelikolani to Samuel Parker, Jr.
9/25/1899	198/49 3-497	Deed	\$25,5 41.60	92.95 acres	From Samuel Parker to the Honokaa Sugar Company: All of LCA: 9971, Apana 5 in Pa'alaea.
4/19/1921	585/41 2	Deed	\$2,77 6.20	9 acres	From Honokaa Sugar Company to Alice Spencer: This portion of LCA 9971:5 lies along the Government Road and is the first installment of the Spencer Tract subdivision.
9/15/1921	607/21 3-214	Deed	\$3,375	10,250 sq. ft.	From Alice Spencer to Charles Will: Lot 4 (TMK:4-5-6: 4).
9/15/1921	610/98	Option to Buy	N/A	7084 and 18,011 sq. ft.	From Alice Spencer to Charles Will: To buy Lots 3 and 6. Lot 3 (TMK: 4-5-6: 5 @13,476 sq. ft.) and Lot 6 which abuts the makai boundary of the Fujino parcel.
10/26/1921	629/73 -74	Deed	\$1,40 0.88	18,011 sq. ft.	From Alice Spencer to Charles Will: Bought Lot 6 which extends across the makai boundaries with Lot 3 (TMK 5), Lot 4 (TMK 4) and TMK 79.
10/26/1925	629/74 -75	Deed	\$1,33 3.20	11,100 sq. ft.	From Alice Spencer to Charles Will.
9/24/1925	789/47 1-472	Deed	\$4,00 0	11,100, 10,250, 18,011 sq. ft.	From Charles Will to Manki Harunaga: Lot 3 (TMK: 4) Lot 4 (TMK: 5 including Fujino's lot) and Lot 6 (TMK: 79).
9/5/1925	787/40 8-410	Deed	\$1,33 3.33	13,123 sq. ft.	From Manki Harunaga to Matsujiro Fujino: The lot acreage has been reduced by the footage of a roadway signed over to I. Hamasaki by another deed for both their use.
7/28/1941	1654/1 07	Deed	\$1	14,168 sq. ft.	From Matsujiro Fujino and wf. to Takeko Fujino (daughter).
5/8/2012	#A- 45110 900	Deed	N/A	14,168 sq. ft.	From Takeko Fujino to S. Ishihara (sister), A. Kuba, F. Greenslade, H. Miura, and J. Kotake-Seo: Tenants in common.

Paperwork Reduction Act Statement: This information is being collected for applications to the National Register of Historic Places to nominate properties for listing or determine eligibility for listing, to list properties, and to amend existing listings. Response to this request is required to obtain a benefit in accordance with the National Historic Preservation Act, as amended (16 U.S.C.460 et seq.).

Estimated Burden Statement: Public reporting burden for this form is estimated to average 100 hours per response including time for reviewing instructions, gathering and maintaining data, and completing and reviewing the form. Direct comments regarding this burden estimate or any aspect of this form to the Office of Planning and Performance Management. U.S. Dept. of the Interior, 1849 C. Street, NW, Washington, DC.