United States Department of the Interior

National Park Service

National Register of Historic Places Registration Form

This form is for use in nominating or requesting determinations for individual properties and districts. See instructions in National Register Bulletin, *How to Complete the National Register of Historic Places Registration Form.* If any item does not apply to the property being documented, enter "N/A" for "not applicable." For functions, architectural classification, materials, and areas of significance, enter only categories and subcategories from the instructions. Place additional certification comments, entries, and narrative items on continuation sheets if needed (NPS Form 10-900a).

1. Name of Property	
historic name Puakea Ranch	
other names/site number <u>James Wright Estate/Puakea Pl</u>	antation/ Puakea Ranch of Kukuipahu
2. Location	
street & number 56-2864 Akoni Pule Highway	not for publication
city or town Hawi	vicinity
state <u>Hawaii</u> code <u>HI</u> county <u>Hawa</u>	aii code 01 96719
3. State/Federal Agency Certification	
As the designated authority under the National Historic Pres	servation Act. as amended.
I hereby certify that this nomination request for determined the state of t	ermination of eligibility meets the documentation standards
In my opinion, the property meets does not meet to be considered significant at the following level(s) of significant	the National Register Criteria. I recommend that this property ance:
nationalx statewidelocal	
Signature of certifying official	Date
Title	State or Federal agency/bureau or Tribal Government
In my opinion, the property meets does not meet the National Reg	gister criteria.
Signature of commenting official	Date
Title	State or Federal agency/bureau or Tribal Government
4. National Park Service Certification	
I, hereby, certify that this property is:	
entered in the National Register	determined eligible for the National Register
determined not eligible for the National Register	removed from the National Register
other (explain:)	
Signature of the Keeper	Date of Action

Puakea Ranch		Hawaii, Hawaii				
Name of Property		County and State				
5. Classification						
Ownership of Property (Check as many boxes as apply) Category of Property (Check only one box)		Number of Resources within Property (Do not include previously listed resources in the count.)				
		Contributing	Noncontributing	_		
X private	x building(s)	6	0	buildings		
public - Local	district		•	_ district		
public - State	site	6	0	site		
public - Federal	structure object			_ structure _ object		
	object	12	0	Total		
			-	-		
Name of related multiple pro (Enter "N/A" if property is not part of a		Number of control listed in the Nat	ributing resources ional Register	previously		
N/A			N/A			
6. Function or Use						
Historic Functions		Current Functions (Enter categories from instructions)				
(Enter categories from instructions)						
(See Continuation Sheet)		(See Continuation Sheet)				
7. Description						
Architectural Classification (Enter categories from instructions)		Materials (Enter categories from instructions)				
		La	va rock w/ wooden p	osts,		
Other—Vernacular plantation	style	foundation: concrete slab				
		Wood/single wall, tongue and groove				
		walls: board an	d batten, wood shing	gles		
		roof: Metal cor	rugated steel			
		other:				
	·					

Puakea Ranch Name of Property	Hawaii, Hawaii County and State			
Narrative Description				
(Describe the historic and current physical appearan	nce of the property. Explain contributing and noncontributing agraph that briefly describes the general characteristics of the ificant features.)			
Summary Paragraph				
The property lies along the mauka (mountain) side of Akoni Pule Highway on 33 acres. The land is enclosed by dry laid ava rock walls and has the remains of earlier generations of agricultural and ranching activities upon it. Of the ruins, the most prominent is a small sugar mill chimney in the back of the property. Several house and traditional Japanese bath coundations are spread across the landscape. Still fully existent are five traditional homes, a slaughter house, fenced cow corral, and a saddle repair/storage shed that testify to the change from sugar production to cattle ranching in the area. The five homes represent examples of local vernacular architecture, are constructed of wood on posts and piers, with hipped metal roofs. Two of the structures were modified from bunk houses into single family use.				

Narrative Description

(See Continuation Sheet)

Name of Property	County and State				
8. Statement of Significance					
Applicable National Register Criteria (Mark "x" in one or more boxes for the criteria qualifying the property for National Register listing)	Areas of Significance (Enter categories from instructions)				
ioi National Register listing)	Agricultural – Ranch and sugar plantations				
A Property is associated with events that have made a significant contribution to the broad patterns of our	Social history – James Wright and Parker Ranch				
history. B Property is associated with the lives of persons significant in our past.	Architecture – vernacular ranch style				
Property embodies the distinctive characteristics of a type, period, or method of construction or represents the work of a master, or possesses high	Period of Significance				
artistic values, or represents a significant and distinguishable entity whose components lack individual distinction.	1848-1951				
D Property has yielded, or is likely to yield, information important in prehistory or history.	Significant Dates				
	See continuation sheet				
Criteria Considerations (Mark "x" in all the boxes that apply)	Significant Person				
Property is:	(Complete only if Criterion B is marked above)				
owed by a religious institution or used for religious A purposes.	_James Wright				
B removed from its original location.	Cultural Affiliation				
C a birthplace or grave.	Multi-ethnic Hawaii sugar and ranching community				
D a cemetery.					
E a reconstructed building, object, or structure.	Architect/Builder Unknown				
F a commemorative property.					
G less than 50 years old or achieving significance					

Hawaii, Hawaii

Period of Significance (justification)

within the past 50 years.

Puakea Ranch

Criteria Consideratons (explanation, if necessary)

Puakea Ranch	Hawaii, Hawaii
Name of Property	County and State
Statement of Significance Summary Paragraph (provide a summary paragraph applicable criteria)	that includes level of signficance and
The site of Puakea Ranch has been occupied through four eras of Hawaiian economeroped for Native Hawaiian agriculture. The second use occurred after contact was developed by private entrepreneurs such as James Wright, using imported was focused on the cattle ranching. Most recently, buildings on the site have been reuse of the tourist trade.	with Europeans, as a sugar plantation ater and multicultural labor. A third era
Narrative Statement of Significance (provide at least one paragraph for each an	rea of significance)
(See continuation sheet)	
Developmental history/additional historic context information (if appropriate)	
2 - 1 - 1 - 1 - 1 - 1 - 1 - 1 - 1 - 1 -	

9. Major E	Bibliographical R	eferences				
Bibliograp	ohy (Cite the books, a	rticles, and other sources used in pre	parir	g this form	on one or more contin	uation sheets)
prelimin Requesi previous previous designa recorded	ted) sly listed in the Nationa sly determined eligible ted a National Historic d by Historic American	dividual listing (36 CFR 67 has been I Register by the National Register Landmark	_		ary location of addition State Historic Preserva Other State agency Federal agency Local government University Other e of repository:	
Historic Re	esources Survey N	lumber (if assigned):				
10. Geog	raphical Data					
JTM Refe Place addition		n a continuation sheet)				
1 <u>5</u> Zone	826700.28 Easting	2240234.31 Northing	3	5 Zone	826730.36 Easting	<u>2240271.74</u> Northing
Zone	_	· ·		Zune	-	· ·
2 <u>5</u> Zone	826715.31 Easting	<u>2240252.92</u> Northing	4	5 Zone	826745.20 Easting	<u>2240290.26</u> Northing
erbal Bo	is 33 acres in size, app	on (describe the boundaries or or oximately "L" in shape, and with the				Highway. Property is surrounded
Boundary	Justification (ex	plain why the boundaries were	e se	lected)		
Boundary is t	he Tax Map Key for the	e parcel.				
11. Form	Prepared By					
name/title	Christie Cash					
	on Property Own	er			date 04/23/201	8
ctroot & ni	ımber P. O. Box	100678			telephone (808	2) 245 0005

Puakea Ranch

Name of Property

Puakea Ranch		Hawaii, Hawaii				
Name of Property		County and State				
city or town	Hawi	state	Hawaii	zip code 96719		
e-mail	cristiecash@mac.com					

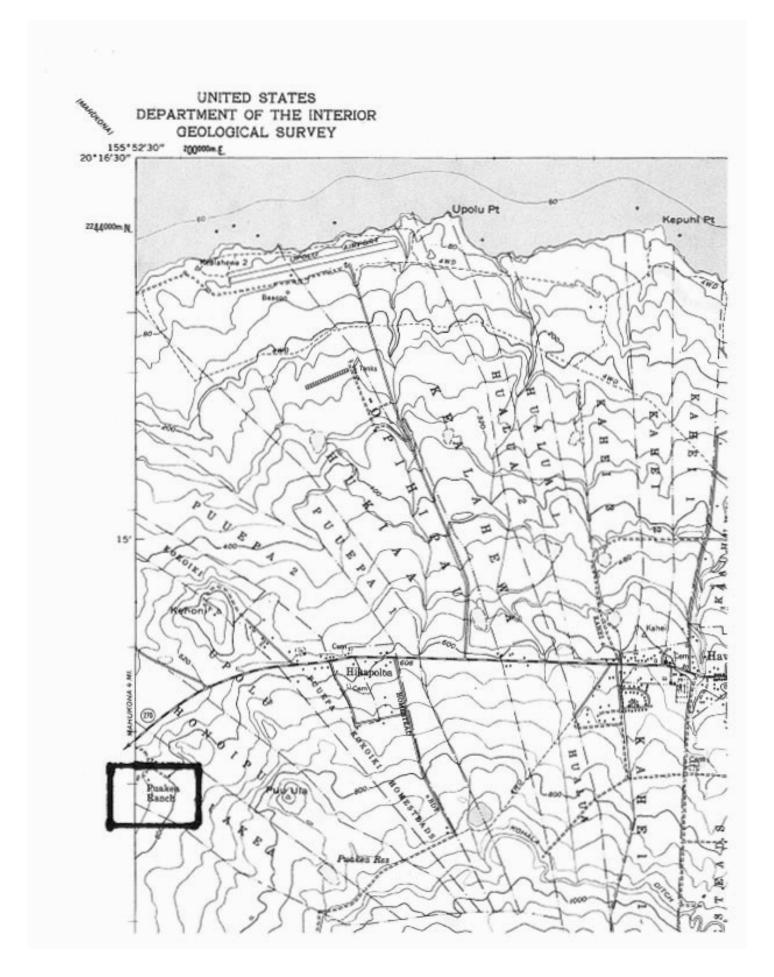
Additional Documentation

Submit the following items with the completed form:

• Maps: A USGS map (7.5 or 15 minute series) indicating the property's location.

A **Sketch map** for historic districts and properties having large acreage or numerous resources. Key all photographs to this map.

- Continuation Sheets
- Additional items: (Check with the SHPO or FPO for any additional items)



Photographs:

Submit clear and descriptive black and white photographs. The size of each image must be 1600x1200 pixels at 300 ppi (pixels per inch) or larger. Key all photographs to the sketch map.

Name of Property: Puakea Ranch

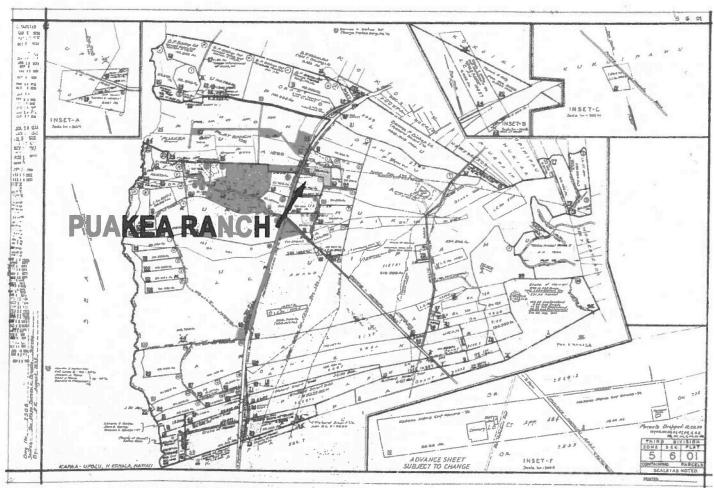
City or Vicinity: Hawi

County: Hawaii State: Hawaii

Photographer: Tax Map

Date Photographed: 2009

Description of Photograph(s) and number: Puakea Ranch in relation to other Kohala properties.



PUAKEA RANCH AT

TMK: (3) 5-6-001:082

Name of Property: Puakea Ranch

City or Vicinity: Hawi

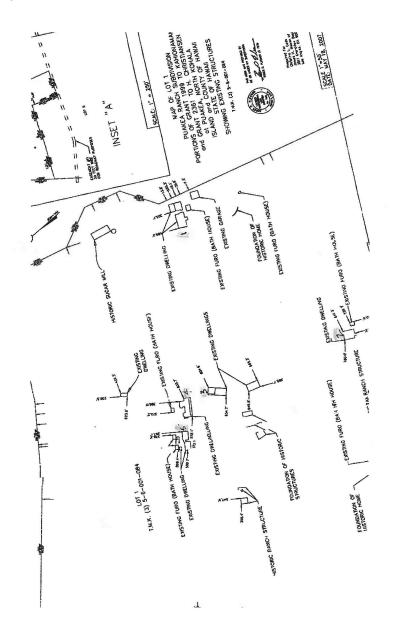
County: Hawaii State: Hawaii

Photographer: Tax Map

Date Photographed: 2009

Description of Photograph(s) and number: Relationships of buildings and major ruins on Puakea Ranch.

2 of 19.



Name of Property: Puakea Ranch

City or Vicinity: Hawi

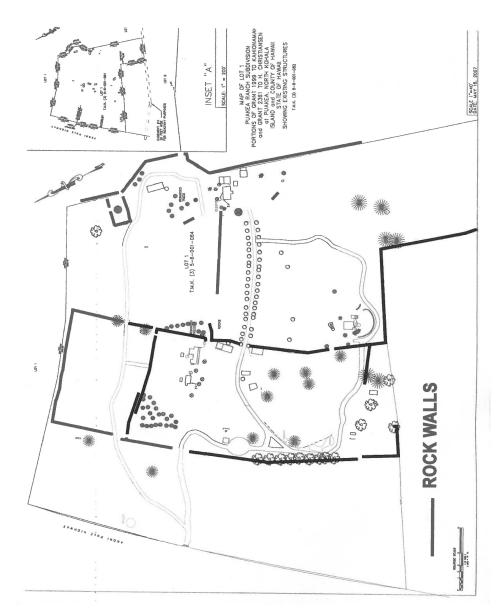
County: Hawaii State: Hawaii

Photographer: Tax Map

Date Photographed: 2009

Description of Photograph(s) and number: Map of Puakea Ranch showing stone walls in relation to property lines, buildings, and roads.

3 of 19.



Name of Property: Puakea Ranch

City or Vicinity: Hawi

County: Hawaii State: Hawaii

Photographer: Tax Map

Date Photographed: 2009

Description of Photograph(s) and number: Row of Java Plumb trees planted in the late 1870s.

4 of 19.



Name of Property: Puakea Ranch

Name of Property

City or Vicinity: Hawi

County: Hawaii State: Hawaii

Photographer: Tax Map

Date Photographed: 2009

Description of Photograph(s) and number: Old Sugar Mill stack before it fell in earthquake.

5 of 19.



Name of Property: Puakea Ranch

City or Vicinity: Hawi

County: Hawaii State: Hawaii

Photographer: Tax Map

Date Photographed: 2009

Description of Photograph(s) and number: 1870 brick in Mill stack rubble.

6 of 19.



Name of Property: Puakea Ranch

City or Vicinity: Hawi


County: Hawaii State: Hawaii

Photographer: Tax Map

Date Photographed: 2009

Description of Photograph(s) and number: Old Sugar Mill site looking southwest.

7 of 19.



Name of Property: **Puakea Ranch**

City or Vicinity: Hawi

County: Hawaii State: Hawaii

Photographer: Tax Map

Date Photographed: 2009

Description of Photograph(s) and number: Vintage cow corral from the 1940s.

8 of 19.



Name of Property: Puakea Ranch

City or Vicinity: Hawi

County: Hawaii State: Hawaii

Photographer: Tax Map

Date Photographed: 2009

Description of Photograph(s) and number: Building Number 5 showing shingles on wall.

9 of 19.



Name of Property: Puakea Ranch

City or Vicinity: Hawi


County: Hawaii State: Hawaii

Photographer: Tax Map

Date Photographed: 2009

Description of Photograph(s) and number: Building Number 5 showing different wall construction on opposite wall.

10 of 19.



Name of Property: Puakea Ranch

City or Vicinity: Hawi

County: Hawaii State: Hawaii

Photographer: Tax Map

Date Photographed: 2009

Description of Photograph(s) and number: Building Number 4.

12 of 19.



Name of Property: **Puakea Ranch**

City or Vicinity: Hawi

County: Hawaii State: Hawaii

Photographer: Tax Map

Date Photographed: 2009

Description of Photograph(s) and number: Building Number 4 from the left side.

13 of 19.



Name of Property: Puakea Ranch

City or Vicinity: Hawi


County: Hawaii State: Hawaii

Photographer: Tax Map

Date Photographed: 2009

Description of Photograph(s) and number: Exterior of furo (Japanese style-bath house) adjacent to Building 4.





Name of Property: Puakea Ranch

City or Vicinity: Hawi

County: Hawaii State: Hawaii

Photographer: Tax Map

Date Photographed: 2009

Description of Photograph(s) and number: Building No. 2.



Name of Property: **Puakea Ranch**

City or Vicinity: Hawi

County: Hawaii State: Hawaii

Photographer: Tax Map

2009 **Date Photographed:**

Description of Photograph(s) and number: Interior, Building No. 2.



Name of Property: **Puakea Ranch**


City or Vicinity: Hawi

County: Hawaii State: Hawaii

Photographer: Tax Map

Date Photographed: 2009

Description of Photograph(s) and number: Original bathtub, Building 1.



Puakea Ranch Name of Property:

City or Vicinity: Hawi

County: Hawaii State: Hawaii

Photographer: Tax Map

Date Photographed: 2009

Description of Photograph(s) and number: Living room, building No. 1.





Name of Property: **Puakea Ranch**

City or Vicinity: Hawi

County: Hawaii State: Hawaii

Photographer: Tax Map

Date Photographed: 2009

Description of Photograph(s) and number: Lanai and view, Building No. 1.



Paperwork Reduction Act Statement: This information is being collected for applications to the National Register of Historic Places to nominate properties for listing or determine eligibility for listing, to list properties, and to amend existing listings. Response to this request is required to obtain a benefit in accordance with the National Historic Preservation Act, as amended (16 U.S.C.460 et seq.).

Estimated Burden Statement: Public reporting burden for this form is estimated to average 18 hours per response including time for reviewing instructions, gathering and maintaining data, and completing and reviewing the form. Direct comments regarding this burden estimate or any aspect of this form to the Office of Planning and Performance Management. U.S. Dept. fo the Interior, 1849 C. Street, NW, Washington, DC.