Applicant grants its consent for the following procedure:


In general, a grant application submitted to the FY2024 Legacy Land Conservation Program (LLCP) is a public record.

LLCP provides notice of the availability of this public record in conjunction with posting the agenda for a post-submission meeting of the Legacy Land Conservation Commission.

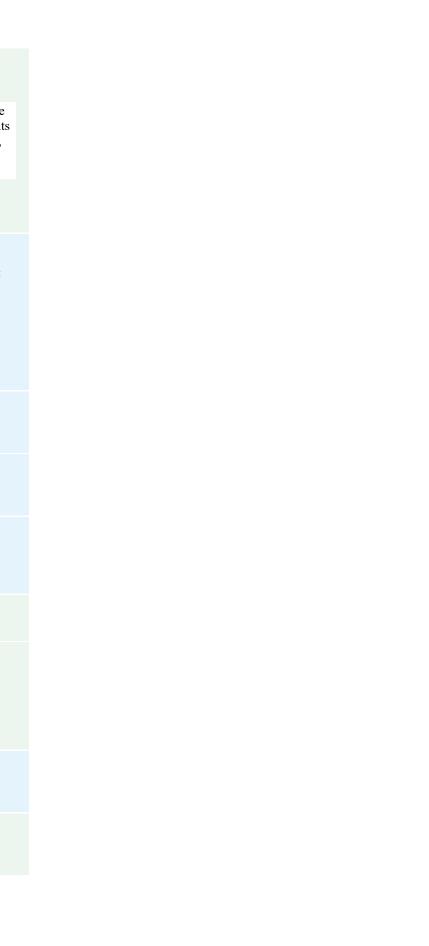
If an applicant wants LLCP to redact certain parts of an application from the public record (such as an appraisal report, review appraisal, or applicant/holder operating budgets and financial statements), then applicant shall email an explicit request for redaction to the LLCP office (legacyland@hawaii.gov) not later than five business of days after submitting the FY2024 grant application. LLCP examines each request on a case-by-case basis and is not obligated to grant such a request.

Legacy Land Conservation Program	Legacy Land Conservation Program Reset	
View Only	FY2024 Online Grant Application (Land Acquisition)	
View Only	While completing this FY2024 online grant application, please refer to instructions and guidance provided regularly via email. For additional guidance, contact the Program Office at legacyland@hawaii.gov, (808) 586-0921.	
View Only	NOTE: Subsection 13-140-17(b), Hawaii Administrative Rules requires that "The entity that will hold title to the interest in land must be the applicant and supply all required documentation for application."	


View Only	NOTE: The Legacy Land Conservation Program ("LLCP") typically uses applicant responses to Item 15 (Narrative Description) and Item 23 (Importance and Threats) as primary sources for describing a proposed acquisition to LLCP decisionmakers. Make these responses sing!	
View Only	DUE DATE – December 1, 2023. An FY2024 applicant must submit a complete grant application in online format—no later than 4:30 PM, Hawaii Standard Time, December 1, 2023. The Legacy Land Conservation Program will determine the time of submission by: (1) automated timestamp for online application; (2) postmark or shipping label; and (3) Division of Forestry and Wildlife timestamp for hand- delivery.	
View Only	DELIVERY ADDRESS FOR PAPER APPLICATION: Legacy Land Conservation Program Division of Forestry and Wildlife 1151 Punchbowl Street, Room 325 Honolulu, HI 96813	
View Only	FY2024 REQUIRED FORMS	APPLICANT MUST SUBMIT COMPLETED FORMS 1, 2, 3, 4, 5, 5a, 5b, 5c and Sections G, H, I. CONTACT THE PROGRAM OFFICE FOR ASSISTANCE.
View Only	Download blank FY2024 forms at http://dlnr.hawaii.gov/ecosystems/llcp/forms. Upload completed forms here (Forms 1, 2, 3, 4, 5, 5a, 5b, 5c; Sections G, H, I):	
Input + View	FY2024 Form 1: Certification of FY2024 Grant Application (for Applicant and Partner)	
Input + View	FY2024 Form 2: FY2024 Property Information Worksheet	CONTACT THE PROGRAM OFFICE FOR ASSISTANCE WITH PROPERTY INFORMATION FOR MULTIPLE PARCELS. SEE GUIDANCE DOCUMENT.
Input + View	FY2024 Forms 3 and 4: FY2024 Transaction Costs Worksheet and FY2024 Matching Funds Worksheet	CONTACT THE PROGRAM OFFICE FOR ASSISTANCE WITH USING LAND VALUE DONATION AS MATCHING FUNDS. CONVERT EACH WORKSHEET FORM TO A SINGLE *.pdf FILE BEFORE UPLOADING, IF POSSIBLE.



View Only	 *For FY2024 Form 5 series: Each FY2024 application submittal (online application) shall include only one copy of Form 5 and only one set of Form 5 maps and photos (as submitted to agencies with Form 5). Do not attach additional sets of Form 5, including maps and photos, to each completed agency response (Forms 5a, 5b, and 5c). 	The clarity and content of maps and photos submitted can affect the response of a consulting agency. Do not submit more than three maps, but include (1) a map that represents the general location of the property (island or regional scale) and (2) a map that represents the detailed location of the property (parcel scale, such as a county tax map plat sheet). Do not submit more than three photographs, but include views that illustrate the resources to be protected on the property, with identifying/explanatory captions.
Input + View	FY2024 Form 5 Package, stand-alone: * FY2024 Agency Consultation for Land Acquisition (FY2024 Applicant Information)	SEE GUIDANCE DOCUMENT. UPLOAD ONE COPY OF FORM 5, ONLY, WITH ONE SET OF MAPS AND PHOTOS, ONLY. FOR AGENCY RESPONSES: Form 5a:* Department of Land and Natural Resources Response (DLNR) • submit the pages completed by DLNR, only Form 5b:* Department of Agriculture Response (HDOA) • submit the pages completed by HDOA, only Form 5c:* Agribusiness Development Corporation Response (ADC) • submit the pages completed by ADC, only
Input + View	Section G - Importance and Threats	
Input + View	Section H - Stewardship and Management	
Input + View	Section I - Cultural and Historical Significance	
View Only	FY2024 ATTACHMENTS	
View Only	Indicate below each document that is attached to the FY2024 application, and upload each completed attachment. Select all that apply, and explain omissions and additions in Section L, below.	
Input + View	FY2024 REQUIRED ATTACHMENTS	
Input + View	A1: FY2024 Willing Seller Letter	A letter from the current landowner to the applicant that acknowledges the application and indicates a willingness to sell to the applicant.




Input + View	A2: FY2024 Willing Holder Letter	A letter from the intended holder of a conservation/agricultural easement that acknowledges the application and indicates a willingness to hold an easement, if the proposed acquisition includes transfer of an easement from an applicant to another entity.
View Only	MAPS AND PHOTOS: The clarity and content of maps and photos submitted can affect the response of a reviewer. Do not submit more than four pages of maps, including (1) a map that represents the general location of the property (island or regional scale) and (2) a map that represents the detailed location of the property (parcel scale, such as a county tax map plat sheet). Do not submit more than four pages of photographs, but include views that illustrate the resources to be protected on the property, with identifying/explanatory captions.	
Input + View	A3: FY2024 Maps	LIMIT: FOUR MAPS, FOUR PAGES
Input + View	A4: FY2024 Photos	LIMIT: FOUR PHOTOS, FOUR PAGES
Input + View	A5: FY2024 Nonprofit Mission Statement and IRS Determination/Designation	FOR NONPROFIT APPLICANTS ONLY (not State agency or County government). Land conservation mission statement and IRS favorable determination letter (or other evidence of determination/designation of nonprofit status by the IRS).
Input + View	A6: FY2024 Online County Property Record Sheets	One record sheet for each parcel, showing "Historical Assessments" and "Sales Information." Available via: www.hawaiipropertytax.com/search.html www.mauipropertytax.com www.qpublic.net/hi/honolulu/search.html www.qpublic.net/hi/kauai/search.html
View Only	FY2024 OPTIONAL ATTACHMENTS	
View Only	A11. TITLE REPORTS - TO HELP AVOID POST-AWARD COMPLICATIONS, AN APPLICANT IS ENCOURAGED TO CONSIDER CONDUCTING A THOROUGH INVESTIGATION OF EACH ENCUMBRANCE AND EXCEPTION IDENTIFIED IN A TITLE REPORT, AND TO COMPLETE AN INDEPENDENT,	



	DETAILED TITLE SEARCH/CHAIN OF TITLE ANALYSIS	
Input + View	A11: FY2024 Preliminary Title Reports (STRONGLY RECOMMENDED!)	One title report for each parcel, compiled into a single *.pdf file, with bookmarked contents in numerical order.
Input + View	A12: FY2024 Appraisals	For multiple parcels, compile separate reports into a single *.pdf file, with bookmarked contents in numerical order of TMKs. If one report covers multiple parcels, bookmark contents in same way.
Input + View	A13: Operating Budget (FY2024 Applicant)	Operating budget for current year and previous year, requested by the Legacy Land Conservation Commission as an indicator of management capacity and project readiness.
Input + View	A14: Operating Budget (FY2024 Easement Holder)	Operating budget for current year and previous year, requested by the Legacy Land Conservation Commission as an indicator of management capacity and project readiness.
Input + View	A15: Table of Contents for FY2024 Optional Attachment A16, OTHER DOCUMENTATION	
Input + View	A16: FY2024 OTHER DOCUMENTATION	May include analyses, assessments, applications, permits, plans, reports, statements, surveys providing additional information about the land and resources that would be conserved; one bookmarked *.pdf file for all documentation, w/Table of Contents, A15.
View Only	SECTION A. FY2024 APPLICATION INFORMATION	
Input + View	 Interests to be acquired - select all that apply Fee Title Conservation Easement Agricultural Easement 	
Input + View	 FY2024 Application Title (100 character limit) 	If using a place name in the title, clearly distinguish it from other applications that might use the same place name. LLCP suggests and prefers that an applicant use a single, consistent, title for applications to all pertinent grant programs for the same property.
View Only	Island>District>ahupua'a>'ili, or other place names	Place name guidance available at: <u>https://wehewehe.org</u> <u>http://www.scihi.hawaii.edu/downloads/Resources/ExtraStudentHandouts/ExtraHandouts_IntroUnit/pdf/Reading_Land_Divisions.pdf</u> <u>http://www.ahamoku.org/index.php/maps</u>
Input + View	3.a. Island	

<u>df</u>


Input + View	3.b. District (Hawaii)	District Map available at: <u>http://www.ahamoku.org/wp-content/uploads/2013/03/BigIsland_Moku_compressed.png</u>
Input + View	3.b. District (Kahoolawe)	District Map available at: <u>http://www.islandbreath.org/mokupuni/M5Kahoolawe/M5KahoolawePlotFile.pdf</u>
Input + View	3.b. District (Maui)	District Map available at: <u>http://www.ahamoku.org/wp-content/uploads/2013/03/M2MauiRasterFile2-1.png</u>
Input + View	3.b. District (Molokai)	District Map available at: <u>http://www.ahamoku.org/wp-content/uploads/2013/03/M3MolokaiRasterFile-1.png</u>
Input + View	3.b. District (Lanai)	District Map available at: <u>http://www.ahamoku.org/wp-content/uploads/2013/03/M4LanaiRasterFile-1.png</u>
Input + View	3.b. District (Oahu)	District Map available at: <u>http://www.ahamoku.org/wp-content/uploads/2013/03/M6OahuRasterFile-1.png</u>
Input + View	3.b. District (Kauai)	District Map available at: <u>http://www.ahamoku.org/wp-content/uploads/2013/03/M7KauaiRasterFile-1.png</u>
Input + View	3.b. District (Niihau)	District Map available at: http://www.ahamoku.org/wp-content/uploads/2013/03/M8NiihauRasterFile-1.png
Input + View	3.b. District (Other) - describe the location of the land and resources that are the subject of the application (255 character limit)	
Input + View	3.c. ahupua'a>'ili, or other place name - describe the location of the land and resources that are the subject of the application (255 character limit)	
	Electoral Districts and State Legislators	https://elections.hawaii.gov/resources/maps/election-maps/ https://www.capitol.hawaii.gov/members/legislators.aspx?chamber=S_ https://www.capitol.hawaii.gov/members/legislators.aspx?chamber=H
Input + View	4.a. State Senate District (Hawaii)	




Input + View	4.a. State Senate District (Kahoolawe, Maui, Molokai, Lanai)	
Input + View	4.a. State Senate District (Oahu)	
Input + View	4.a. State Senate District (Kauai, Niihau)	
Input + View	4.b. State Senator (Name)	If the land proposed for acquisition covers more than one State Senate District, please indicate the Senator whose district holds the largest portion of that land.
Input + View	5.a. State House District (Hawaii)	
Input + View	5.a. State House District (Kahoolawe, Maui, Molokai, Lanai)	
Input + View	5.a. State House District (Oahu)	
Input + View	5.a. State House District (Kauai, Niihau)	
Input + View	5.b. State Representative (Name)	If the land proposed for acquisition covers more than one State House District, please indicate the Representative whose district holds the largest portion of that land.
Input + View	6. Total Number of Parcels	
Input + View	7. Total Acreage Conserved	
Input + View	8.a. Total estimated cost of FY2024 transaction	"Total estimated cost of transaction" from bottom of Form 3.
Input + View	8.b. Total amount requested from FY2024 Land Conservation Fund	"Total Requested from Land Conservation Fund" from bottom of Form 4.

ds


Input + View	8.c. Total estimated matching funds	"Total Estimated Matching Funds" (TEMF) from bottom of Form 4. TEMF DOES NOT INCLUDE PREVIOUS LLCP GRANTS FOR THE FOR THE SAME TRANSACTION. For county and nonprofit applicants, estimated matching funds must be at least 25% of total transaction cost.
View Only	8.d. Proportion of matching funds to amount requested from FY2024 Land Conservation Fund (8c:8b)	
Input + View	8.e. Is the property or easement currently listed for sale or has it been listed for sale within the past two years (since January 01, 2022)?	
Input + View	8.f. What is/was the asking price?	
Input + View	8.g. Explain details of listing/pricing, as necessary (1,000 character limit).	
View Only	FY2024 SECTION B. FY2024 APPLICANT INFORMATION	
Input + View	9. FY2024 Applicant Type	
Input + View	10.a. FY2024 Applicant Name (agency or organization)	
Input + View	10.b. Applicant Postal Mailing Address (U.S. Postal Service) P.O. Box or street; city; state; zip)	
Input + View	10.c. Applicant Contact Person/Point of Contact (POC) - Name and Title	
Input + View	10.d. Applicant POC Preferred Telephone Number	
Input + View	10.e. Applicant POC Preferred Email Address	




Inpu Viev	10.f. Applicant website URL (organizational)	
Inpu Viev	10.g. URL for website specific to this FY2024 application/acquisition, if any	
Inpu Viev	10.h. FY2024 Applicant Status (select all that apply)	 Accredited by the Land Trust Accreditation Commission See: <u>https://www.landtrustaccreditation.org</u> Adopted the revised 2017 Land Trust Standards and Practices See: <u>https://landtrustalliance.org/resources/learn/explore/2017-land-trust-standards-and-practices?queryID=cb5f7ac0b891b4710c000e4b2d9ab9c8</u> Member of Terrafirma See: <u>https://terrafirma.org</u>
Inpu Viev	10.i. Does FY2024 Application include Attachment A13, Operating Budget?	
Inpu Viev	10.j. How many grants did the FY2024 applicant receive, to date, from the Legacy Land Conservation Program (LLCP)?	
Inpu Viev	10.k. Of the LLCP grants that the FY2024 applicant received, to date, enter: (1) how many grants were discontinued, and (2) the longest time (in months) from BLNR approval to termination.	
Input Viev	10.1. Of the LLCP grants that the FY2024 applicant received, to date, enter: (1) how many grants remain active (completion pending), and (2) the longest time (in months) that a grant has been active (from BLNR approval to present).	
Input Viev	10.m. Of the LLCP grants that the FY2024 applicant received, to date, enter: (1) how many grants are completed, and (b) the maximum, minimum, and average time (in months) to complete a grant (from BLNR approval to closing).	
Input Viev	10.n. Provide additional information about past performance on grants received for land acquisition (1,200 character limit).	For example, length of time (besides longest) that other grants have been active; obstacles to completion; conditions favoring completion.



Input + View	10.0. Is the applicant able to host a field visit by up to four members of the Legacy Land Conservation Commission?	
Input + View	10.p. If so, then identify at least three possible dates, between December 8, 2023 and February 12, 2024, for this field visit:	
Input + View	11. Does the FY2024 Applicant have a Partner for the application process?	
Input + View	11.a. FY2024 Partner Type	
Input + View	11.b. FY2024 Partner Name	
Input + View	11.c. Partner Postal Mailing Address (U.S. Postal Service)	
Input + View	11.d. Partner Contact Person/Point of Contact (POC)	
Input + View	11.e. Partner POC Preferred Telephone Number	
Input + View	11.f. Partner POC Preferred Email Address	
Input + View	11.g. Partner website URL (organizational)	
View Only	FY2024 SECTION C. FY2024 PROPERTY INFORMATION	
Input + View	12.a. Existing protection for valuable resources (select all that apply):	Explain existing protections in Section J.
Input + View	12.b. Will the FY2024 Applicant request an exemption from the easement requirement	If "Yes," then please skip to 13 and explain fully in Section J. If "No," then please continue to 12.c.



I classStatutes (PI classConstruction of the statutes (PI classConstruction of the			
View conservation/gricultural easement: If more than one casement holder, please respond concerning the principal/Administrative Holder, only. linput + 12.4. Name of 1Y 2024 proposed casement If more than one casement holder, please respond concerning the principal/Administrative Holder, only. linput + 12.e. Website URL for FY2024 proposed casement If more than one casement holder, please respond concerning the principal/Administrative Holder, only. linput + 2.f. Status of FY2024 proposed casement If more than one casement holder, please respond concerning the principal/Administrative Holder, only. linput + 2.f. Status of FY2024 application includer If more than one casement holder, please respond concerning the principal/Administrative Holder, only. linput + 12.b. Does the FY2024 application includer If more than one casement holder, please respond concerning the principal/Administrative Holder, only. linput + 12.b. Does the FY2024 application includer If more than one casement holder, please respond concerning the principal/Administrative Holder, only. linput + 12.b. Does the FY2024 application includer If more than one casement holder, please respond concerning the principal/Administrative Holder, only. linput + 12.b. Does the FY2024 application includer If more than one casement holder, please respond concerning the principal/Administrative Holder, only. linput + 12.b. Does the FY2024 application<			
View holder: If more than one casement holder, please respond concerning the principal/Administrative Holder, only. Input + 12.e. Wobsite URL for Y2024 proposed essement If more than one casement holder, please respond concerning the principal/Administrative Holder, only. Input + 12.f. Status of FY2024 proposed essement If more than one casement holder, please respond concerning the principal/Administrative Holder, only. Input + 12.f. Status of FY2024 application include If more than one casement holder, please respond concerning the principal/Administrative Holder, only. Input + 12.g. Does the FY2024 application include If more than one casement holder, please respond concerning the principal/Administrative Holder, only. Input + 12.b. Does the FY2024 application include If more than one casement holder, please respond concerning the principal/Administrative Holder, only. Input + 12.b. Does the FY2024 application include If more than one casement holder, please respond concerning the principal/Administrative Holder, only. Input + 12.b. Does the FY2024 application If more than one casement holder, please respond concerning the principal/Administrative Holder, only. Input + 12.b. Does the FY2024 application include If more than one casement holder, please respond concerning the principal/Administrative Holder, only. Input + 13. Land Acquishiton Priorities (select all that apply). The proposed acquisitit			If more than one easement holder, please respond concerning the principal/Administrative Holder, only.
View easement holder (organizational) If more than one easement holder, please respond concerning the principal/Administrative Holder, only. Input + 12.f. Status of FV2024 proposed easement holder, please respond concerning the principal/Administrative Holder, only. Input + 12.g. Does the FV2024 application include If more than one easement holder, please respond concerning the principal/Administrative Holder, only. Input + 12.g. Does the FV2024 application include If more than one easement holder, please respond concerning the principal/Administrative Holder, only. Input + 12.g. Does the FV2024 application include If more than one easement holder, please respond concerning the principal/Administrative Holder, only. Input + 12.g. Does the FV2024 application include If more than one easement holder, please respond concerning the principal/Administrative Holder, only. Input + 13. Land Acquisition Priorities (select all that apply). The proposed easement holder? If more than one easement holder, please respond concerning the principal/Administrative Holder, only. Input + 13. Land Acquisition Priorities (select all that apply). The proposed acquisition include apply. The proposed acquisition include apply. See Section 17:140-39, Hawaii Revised Statutes. Select all the apply and explain throughout the application. Input + 14. Land Acquisition of location, ecocystems, land use, and human activity on the proposed acquisition of property (please be as specific as possible; for example,			If more than one easement holder, please respond concerning the principal/Administrative Holder, only.
View holder (select all that apply) If more than one easement holder, please respond concerning the principal/Administrative Holder, only. Input + L2.p. Does the FY2024 application include Attachment A2, Willing Holder Letter, from the proposed easement holder? If more than one easement holder, please respond concerning the principal/Administrative Holder, only. Input + 12.h. Does the FY2024 application include Attachment A14, Operating Budget, from the proposed easement holder? If more than one easement holder, please respond concerning the principal/Administrative Holder, only. Input + 12.h. Does the FY2024 application include the proposed easement holder? If more than one easement holder, please respond concerning the principal/Administrative Holder, only. Input + 12.h. Does the FY2024 application include the proposed easement holder? If more than one easement holder, please respond concerning the principal/Administrative Holder, only. Input + 12.h. Does the FY2024 application include the proposed easement holder? See Section 173A-2.6, Hawaii Revised Statutes. Select all that apply and explain throughout the application. Input + 14. Land Acquisition Criteria (select all that apply). The characteristics of the proposed acquisition include: See Section 13-140-39, Hawaii Administrative Rules. Select all that apply and explain throughout the application. Input + 15. Narrative description of location, (1,200 character limit) Indicate the location of property (please be as specific as possible; for example, "Moloaa			If more than one easement holder, please respond concerning the principal/Administrative Holder, only.
Hight ** Attachment A2, Willing Holder Letter, from the proposed easement holder? If more than one easement holder, please respond concerning the principal/Administrative Holder, only. Input + 12.h. Does the FY2024 application include Attachment A14, Operating Budget, from the proposed easement holder? If more than one easement holder, please respond concerning the principal/Administrative Holder, only. Input + 13. Land Acquisition Priorities (select all that apply). The proposed acquisition includes lands with: See Section 173A-2.6, Hawaii Revised Statutes. Select all the apply and explain throughout the application. Input + 14. Land Acquisition Criteria (select all that apply). The characteristics of the proposed acquisition include: See Section 13-140-39, Hawaii Administrative Rules. Select all that apply and explain throughout the application. Input + 15. Narrative description of location, ecosystems, land use, and human archivy on the property and in the surrounding area (1,200 character limit) Indicate the location of property (please be as specific as possible; for example, "Moloaa, makai, located on the north shore of Kauai"): Input + 16. Identify and discuss the types of assessments, and use, and human activity on documented analyses conducted concerning the property (1,200 character limit) Indicate character limit)			If more than one easement holder, please respond concerning the principal/Administrative Holder, only.
Input + Attachment A14, Operating Budget, from the proposed easement holder? If more than one easement holder, please respond concerning the principal/Administrative Holder, only. Input + 13. Land Acquisition Priorities (select all that apply). The proposed acquisition includes lands with: See Section 173A-2.6, Hawaii Revised Statutes. Select all the apply and explain throughout the application. Input + 14. Land Acquisition Criteria (select all that apply). The characteristics of the proposed acquisition include: See Section 13-140-39, Hawaii Administrative Rules. Select all that apply and explain throughout the application. Input + 15. Narrative description of location, ecosystems, land use, and human activity on the property and in the surrounding area (1.200 character limit) Indicate the location of property (please be as specific as possible; for example, "Moloaa, makai, located on the north shore of Kauai"): Input + 16. Identify and discuss the types of assessments, surveys, permits, and view Indicate concerning the property (1,200 character limit) Input + View 16. Identify and discuss the types of assessments, surveys, permits, and perperty (1,200 character limit)		Attachment A2, Willing Holder Letter, from	If more than one easement holder, please respond concerning the principal/Administrative Holder, only.
Input + that apply). The proposed acquisition See Section 173A-2.6, Hawaii Revised Statutes. Select all the apply and explain throughout the application. Input + 14. Land Acquisition Criteria (select all that apply). The characteristics of the proposed acquisition include: See Section 13-140-39, Hawaii Administrative Rules. Select all that apply and explain throughout the application. Input + 15. Narrative description of location, ecosystems, land use, and human activity on the property and in the surrounding area (1,200 character limit) Indicate the location of property (please be as specific as possible; for example, "Moloaa, makai, located on the north shore of Kauai"): Input + 16. Identify and discuss the types of assessments, surveys, permits, and documented analyses conducted concerning the property (1,200 character limit) Indicate the input is assessments, surveys, permits, and documented analyses conducted concerning the property (1,200 character limit)		Attachment A14, Operating Budget, from	If more than one easement holder, please respond concerning the principal/Administrative Holder, only.
Input + apply). The characteristics of the proposed acquisition include: See Section 13-140-39, Hawaii Administrative Rules. Select all that apply and explain throughout the application. Input + 15. Narrative description of location, ecosystems, land use, and human activity on the property and in the surrounding area (1,200 character limit) Indicate the location of property (please be as specific as possible; for example, "Moloaa, makai, located on the north shore of Kauai"): Input + 16. Identify and discuss the types of assessments, surveys, permits, and documented analyses conducted concerning the property (1,200 character limit) Indicate location of property (1,200 character limit)		that apply). The proposed acquisition	See Section 173A-2.6, Hawaii Revised Statutes. Select all the apply and explain throughout the application.
Input + Viewecosystems, land use, and human activity on the property and in the surrounding area (1,200 character limit)Indicate the location of property (please be as specific as possible; for example, "Moloaa, makai, located on the north shore of Kauai"):Input + View16. Identify and discuss the types of assessments, surveys, permits, and documented analyses conducted concerning the property (1,200 character limit)Indicate the location of property (please be as specific as possible; for example, "Moloaa, makai, located on the north shore of Kauai"):		apply). The characteristics of the proposed	See Section 13-140-39, Hawaii Administrative Rules. Select all that apply and explain throughout the application.
Input +assessments, surveys, permits, andViewdocumented analyses conducted concerning the property (1,200 character limit)		ecosystems, land use, and human activity on the property and in the surrounding area	Indicate the location of property (please be as specific as possible; for example, "Moloaa, makai, located on the north shore of Kauai"):
View Only FY2024 SECTION D.		assessments, surveys, permits, and documented analyses conducted concerning	
	View Only	FY2024 SECTION D.	




	FY2024 RESOURCE PRESERVATION PURPOSES	
Input + View	17. Select all that apply, then provide more information about each selection in the spaces provided (1,500 character limit per response).	See subsection 173A-5(g), Hawaii Revised Statutes
Input + View	17.a. Watershed protection:	Describe watershed structure, function, mechanics, importance, and health (for example, elevation/rainfall gradients; substrate; vegetative cover; recharge dynamics; wildlife; waterbody types, conditions, disturbances, and impairments; management needs).
Input + View	17.b. Coastal areas, beaches, and ocean access:	Describe significant features and characteristics of the coastal/marine environment; the type and extent of access to shoreline, beaches, and ocean; and management challenges/solutions.
Input + View	17.c. Habitat protection: Describe the plant and animal habitats and populations located within the property and on adjacent lands:	Discuss (i) habitat type, location, elevation, extent, condition, legal designation (such as critical habitat, wildlife refuge), and (ii) species, location, range, size, diversity, and legal/biological status (such as threatened, endangered, invasive).
Input + View	17.d. Cultural and historical sites:	Identify and describe the presence, location, condition, legal protections, and stewardship/management of cultural and historic structures, sites, and use areas on the property (such as heiau, lo`i, burials, dunes, remnant stone walls).
Input + View	17.e. Recreational and public hunting areas: Please distinguish between recreational areas and public hunting areas, and identify and describe existing/ongoing and proposed/post-acquisition types and levels of public recreational activity and public hunting on the property.	What is the extent/adequacy of public access for public recreation and for public hunting, including connections, if any, with the State Nā Ala Hele Hawai'i Trail and Access System? Is the property within, adjacent, or nearby to a Public Hunting Area?
Input + View	17.f. Parks:	If the property is within or adjacent to a public park, please describe the spatial arrangement and functional relationship with the park land.
Input + View	17.g. Natural areas: Identify and describe the natural resources on the property (such as geologic features, habitat type/condition, and resident biota).	Also identify and describe relationships between the property's natural resources and surrounding/adjacent public and private protected areas, if any (such as Park, Forest Reserve, Natural Area Reserve, Wilderness Preserve, Wildlife Refuge/Sanctuary).
Input + View	17.h. Agricultural production:	Describe-in detail-the types and extent of past and present agricultural activities on the property and adjacent properties.
Input + View	17.i. Open spaces and scenic resources:	Describe the open space values of the property, including (i) visibility from surrounding and distant areas; (ii) view plane to surrounding and distant areas; (iii) unusual/exceptional value for viewing and appreciating scenic vistas.
	View Input + View Input + View Input + View Input + View Input + View Input + View Input + View Input + View Input + View	PURPOSESInput +17. Select all that apply, then provide more information about each selection in the spaces provided (1,500 character limit per response).Input + View17.a. Watershed protection:Input + View17.b. Coastal areas, beaches, and ocean access:Input + View17.c. Habitat protection: Describe the plant and animal habitats and populations located within the property and on adjacent lands:Input + View17.d. Cultural and historical sites:Input + View17.e. Recreational and public hunting areas: and public hunting areas and public hunting areas and public hunting and proposed/post-acquisition types and levels of public recreational activity and public hunting on the property.Input + View17.g. Natural areas: Identify and describe the natural resources on the property (such as geologic features, habitat type/condition, and resident biota).Input + View17.h. Agricultural production:Input + View17.i. Open spaces and scanic resources:




Input + View	18.a. Agricultural Resource Lands: Overall Master Productivity Rating (University of Hawaii Land Study Bureau, 1972 (select all that apply, if applicable). A, D, C, D, E	https://geoportal.hawaii.gov/datasets/b33047c975e2472c8e80ee85c2b0f082_3
Input + View	18.b. Agricultural Resource Lands: Important Agricultural Land, Department of Agriculture, Agricultural Lands of Importance to the State of Hawaii, 1977 (select all that apply, if applicable). Overall Master Productivity Rating (University of Hawaii)	https://geoportal.hawaii.gov/datasets/65e43533b1ce461db7abd8088802030f_2
Input + View	18.c. Agricultural Resource Lands: Important Agricultural Land, State of Hawaii Land Evaluation and Site Assessment Commission, 1986.	https://geoportal.hawaii.gov/datasets/2509cf94a1974aa29b7350d56d2dba91
Input + View	18.d. Agricultural Resource Lands: Prime Farmland, U.S. Department of Agriculture- Natural Resource Conservation Service, 2003 (select all that apply).	
Input + View	18.e. Agricultural Resource Lands: Land Capability Classification (LCC), U.S. Department of Agriculture-Natural Resource Conservation Service, 2003 (select all that apply).	
Input + View	18.f. Agricultural Resource Lands: Other Classification/Designation of Agricultural Land (describe below).	
Input + View	18.g. Lands Classified as Important Agricultural Lands by the State Land Use Commission as of October, 2020	https://geoportal.hawaii.gov/datasets/e8cf9d1a974a4fb6bbbeb3bcc04df3fc_4/
View Only	FY2024SECTION E: FY2024 ENVIRONMENTAL HAZARDS	
Input + View	19. Select each environmental hazard that is or may be located on, or related to, the property, then describe each selection in the space below (Item 20).	




Input + View	20. Describe known, suspected, and potential environmental hazards identified in Item 19 above. (1,500 character limit)	
View Only	FY2024 SECTION F: FY2024 FUNDING REQUEST AND TIMELINE	
Input + View	21.a. FY2024 Estimated Fair Market Value - Fee Title	Purchase price for fee title interests
Input + View	21.b. FY2024 Estimated Fair Market Value - Conservation/Agricultural Easements	Purchase price for conservation/agricultural easement interests
Input + View	21.c. Total Estimated Cost of FY2024 Land Acquisition (Fair Market Values + due diligence + administrative costs)	Purchase price for all real property interests, plus due diligence and administrative expenses, and all other transaction costs.
Input + View	 21.d. The estimated Fair Market Values for the Fee Title are based upon (describe in the space below, 21.e): (Select all that apply, and describe below) Seller's Appraisal Report Buyer's Appraisal Report Independent Appraisal Report County Valuation for Real Property Tax Assessment Other 	
Input + View	21.e. Identify the reports (dates and authors) and methods used as a basis for estimated Fair Market Value of Fee Title:	List dates and authors for any reports or other methods used.
Input + View	21.f. The estimated Fair Market Values for the Conservation/Agricultural Easement are based upon (describe in the space below, 21.g):	
Input + View	21.g. Identify the reports (dates and authors) and methods used as a basis for estimated Fair Market Value of Easements. (1,200 character limit)	



Input + View	22. Provide an estimated timeline for completing the acquisition, including, for matching funds, the current status (pending or secured), start date, and end date. (1,200 character limit)	Please note that we expect FY2024 grant funding to become available no earlier than July 2024 for an approved FY2024 grant award. Initial time of grant performance (and initial useful life for the funding) would be a two year period that begins not earlier than July 2024 and not later than June 15, 2025.
View Only	FY2024 SECTIONS G, H, I: FY2024 IMPORTANCE AND THREATS; STEWARDSHIP AND MANAGEMENT; CULTURAL AND HISTORICAL SIGNIFICANCE	
View Only	Please complete and upload FY2024 Forms G, H, and I as provided at the beginning of the application.	
View Only	FY2024 SECTION J: FY2024 ASSURANCES FOR LONG- TERM PROTECTION	Subsection 173A-4, Hawaii Revised Statutes and Section 13-140-28, Hawaii Administrative Rules (see pages 13-14)
Input + View	23. Identify and explain how the proposed acquisition would assure the long-term protection of the land and its resource values in a way that is appropriate for their intended use, and would ensure that land is nor used in a manner that is inconsistent with the purposes for which it was acquired. For example, summarize the objectives, terms, and conditions of a proposed conservation easement, agricultural easement, deed restrictions, and covenants. (1,500 character limit)	
Input + View	24. For an application that includes acquisition of fee title: Indicate the intended holder(s) of a conservation/agricultural easement over the property, or provide a rationale for exempting the acquisition from easement requirements. (1,200 character limit)	
Input + View	25. Identify and explain outstanding landowner debt that is secured by the title of the property to be conserved, or that could be satisfied (wholly or in part) by a sale of the property. (1,200 character limit)	



Input + View	26. Describe the applicant's efforts to interact with the local community about the proposed acquisition, including a summary of concerns raised and the status of community support for, and opposition to, the applicant's proposed ownership and management of the property. (1,500 character limit)	
Input + View	27. Identify and explain how the proposed acquisition would assure the long-term protection of the land and its resource values in a way that is appropriate for their intended use, and would ensure that land is not used in a manner that is inconsistent with the purposes for which it was acquired. (1,500 character limit)	For example, summarize objectives, terms, conditions of proposed conservation easement, agricultural easement, deed restrictions, covenants. See Subsection 173A-4, Hawaii Revised Statutes; Section 13-140-28, Hawaii Administrative Rules (pages 13-14).
View Only	FY2024 SECTION K: FY2024 CONSULTATION WITH STATE AGENCIES	
Input + View	 28. Indicate each State agency from which the FY2024 Applicant received a response to Applicant's timely request for FY2024 Agency Consultation (select all that apply): Department of Land and Natural Resources Department of Agriculture Agribusiness Development Corporation 	Lack of response from an agency will not negatively impact the consideration of the application by the Legacy Land Conservation Commission (provided that the applicant submitted a timely request for Agency Consultation).
Input + View	29. Explain how the proposed acquisition could maximize public benefits, including (i) where public access may be practicable or not practicable and why, and (ii) consideration and incorporation of responses from consulting State agencies. (1,500 character limit)	See Subsection 173A-5(i), Hawaii Revised Statutes, paragraphs (6) and (7).
View Only	FY2024 SECTION L: FY2024 FORMS AND ATTACHMENTS	
Input + View	30. If the FY2024 application does not include a required form or attachment, please identify the missing document and explain	



	why the application does not include it. (1,500 character limit)	
Input + View	ENTER DATE OF FY2024 ONLINE SUBMISSION	

