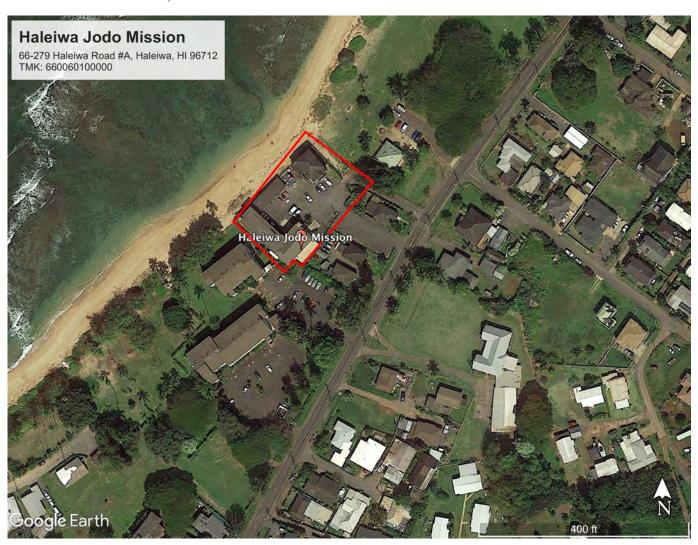
## **Additional Information**

Figure #	Name	Description
1	Google Map	Google map showing boundaries and surrounding area of property
2	GIS Map	GIS map showing boundaries and surrounding area of property
3	Site Map	Hand drawn map of the site and the existing buildings
4	Floor Plan	Floor Plan of the Original Temple Second Floor
5	Historic Document	Tax Maps Branch History Sheet
6	Historic Document	Tax Maps Branch History Sheet
7	Historic Map	Historic Sanborn Map 1927
8	Historic Map	Historic Sanborn Map from 1957
9	Historic Map	Historic Japanese Census Map 1914
10	Historic Map	Historic Survey Map Kawailoa, Paalaa & Kamananui Waialua, Oahu
11	Historic Map	Map of the Waialua Agr'l Co. Lands at Paalaa Waialua, Oahu
12	Historic Document	The Hawaiian Gazette News article February 1903 Hotel Description
13	Historic Photo	Old Jodo Mission Building Haleiwa Jodo Mission Pamphlet 1959
14	Historic Photo	1959 Jodo Mission Building Haleiwa Jodo Mission Pamphlet 1959
15	Historic Photo	Site Photo from Haleiwa Jodo Mission Pamphlet 1959
16	Historic Photo	Tidal wave damage to site Haleiwa Jodo Mission Pamphlet 1959
17	Historic Photo	Volunteers rebuilding the site Haleiwa Jodo Mission Pamphlet 1959
18	Historic Photo	New school building progress Haleiwa Jodo Mission Pamphlet 1959
19	Historic Photo	Completed 1959 school structure Haleiwa Jodo Mission Pamphlet 1959
20	Historic Photo	Photos of Reverends 1913-1959 Haleiwa Jodo Mission Pamphlet 1959

Figure 1: Google Earth Map of property

66-279 Haleiwa Road #A, Haleiwa TMK: 660060100000



21.59007, -158.11083

Figure 2: GIS Map Showing Property Boundary and Location

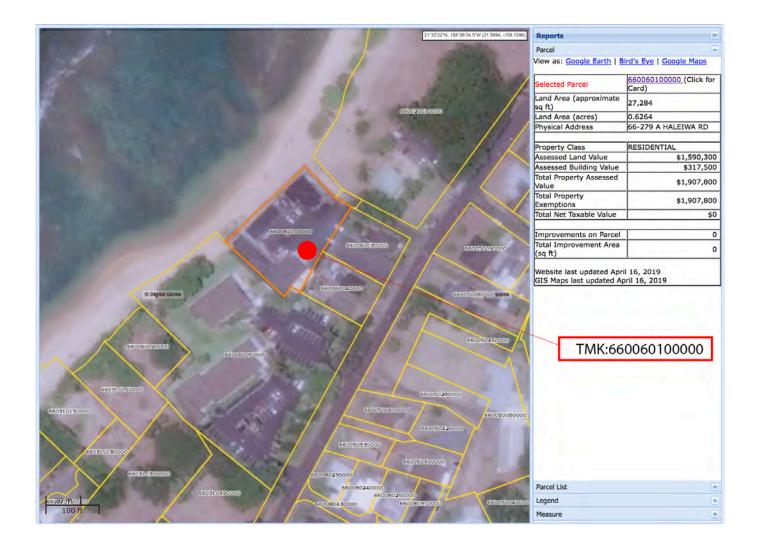


Figure 3: Hand drawn map of the site and the existing buildings

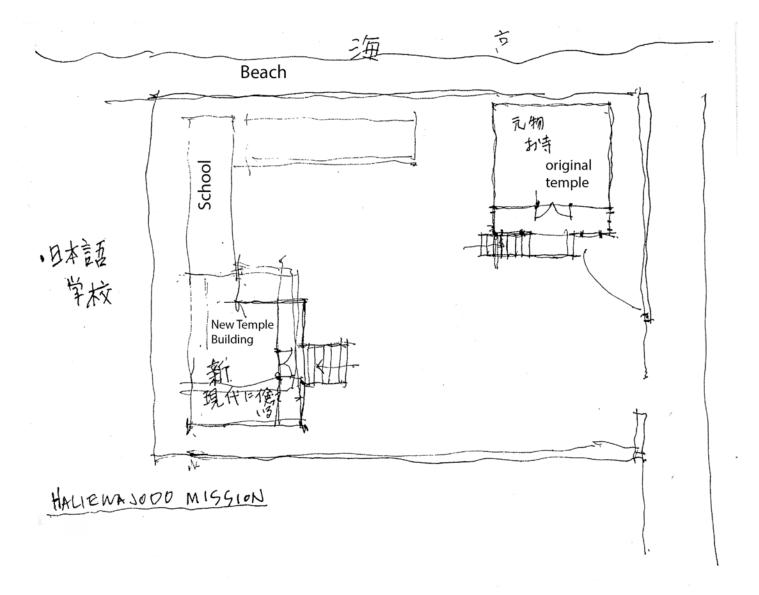


Figure 4: Original Temple second floor plan

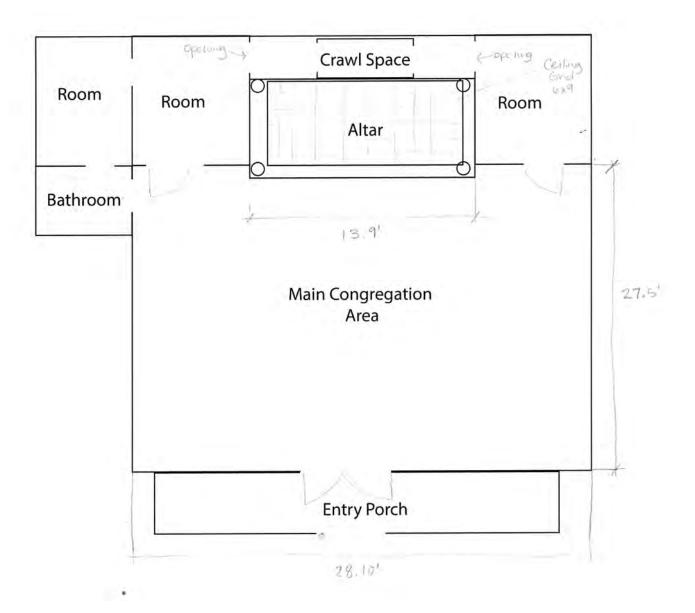


Figure 5: Tax Map History Sheet

	_	Read			LOCATION			Wale	lue					-	_
	BY AN	Q	ATE JU	1e25,	1045		T	R U	S_T	10	45	TONE	SEC	PLAT	PARCEL
	Inst	94197	-	703 4	1			DEE	D	and the	20	6	6	06	10
0	Cons Rev Date Rec:	MAPS V CING LE SLIP LV TGH	1945 3, 1945 Por No	tion des	Trust Japan L. C. Aw.	AREA	r the odo le zen	R.P.	4475	Mutsuy Kanji Keichi	of R.P.	mi o ma Halei zens on 1491			ission)
	F.B.	G PARCELS													
	F.B.	LEDGER PLATE												(the t	
	F.B.	LEDGER PLATE ORMER KEY	ARCEL	CHA	NGE	FINA	L DATA	AS SHO	WN ON	TAX MAPS AS				(Yest	
	F.B.	LEDGER PLATE	ARGEL	СНА	NGE	FINA			WN ON				NER	(You t	, u
D	F.B.	LEDGER PLATE ORMER KEY	ARCEL	CHA	NGE	FINA	L DATA	AS SHO	WN ON	TAX MAPS AS			NER	(1 L	12
	F.B.	LEDGER PLATE ORMER KEY	PARCEL	CHÂ	NGE	FINA	L DATA	AS SHO	WN ON	TAX MAPS AS			NER	(1)	1)
	F.B.	LEDGER PLATE ORMER KEY	PARCEL	CHÁ	NGE	FINA	L DATA	AS SHO	WN ON	TAX MAPS AS			NER	,1 = 1	110
	F.B.	LEDGER PLATE ORMER KEY	PARCEL	CHA	NGE	FINA	L DATA	AS SHO	WN ON	TAX MAPS AS			ÑER		10

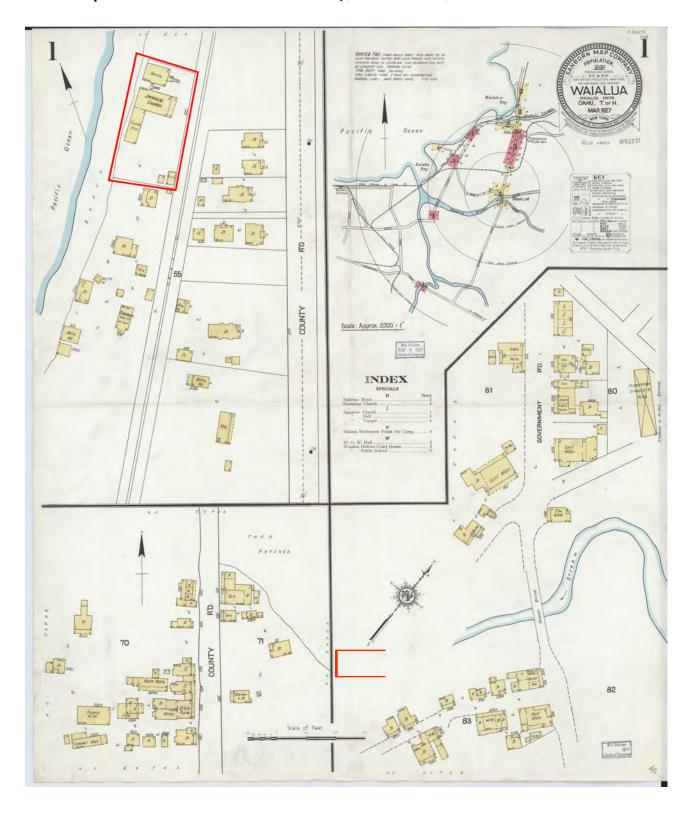
Figure 6: Tax Map History sheet

_	TAX MAPS BRANCH HISTORY	SHEET					DIV.
DA		Z	8	PLAT	PA		
	cation: Walalua			(JE)			100
TIT	LE: Por ICAW 7713:34:3			6	6	06	10
NO.	GHANTOR, ETC.	AREA OF PARCEL		EE, ET			
1.	TRUST DEED: Buntetsu Miyamoto, Trustee for	17,424 申					
1	the Japanese Jodo Mission Ek 1894 p 99	1	, Mutsuyuki S		1		
	Cons-\$1 4/5/45 6/13/45 No des	La Company	, Kanji Miyar				
1	The state of the s		, Keichi Kam				
1		Special Control	Trustees for Ha	leiw	a Jo	do Mi	881
12.	TMB 7615'64(6606-10) 4D/sy 8/17/64	1					
1	D: 8132 \$ From 6606-11(5)		, Haleiwa Jodo M	issi	on		0.
1	Castle & Cooke, Inc To: Haleiwa Jodo Missio	n					9
	Bk 4793 p 97 RS-\$6.60 6/23/64 7/16/64	1				TEST	
	F/D: 66C6-10; Area, des & bdry						
0.0	(Names of Trustees - Out)	1				and April	
3	TMB 14575'66 JT/gc 11/21/66	Property of	Transfer and				
_	Q:Seiichi Miyasaki etal To:Haleiwa Jodo	, do	d	0			
	Mission Bk 5488 p 183 10/13/66 11/9/66		1				
1	KEYED ONLY	1					
4.	TMB M-571 174-75 IN 5/8/75	1					
	R/S: To: 6606-3(5), 25,556#	1 27,284 的	, do				
	From: 6606-3(5), 27,28/5, Lot 3.						
	Cons. & Resubin per map by W. P. Thompson						
1	ata 2/1/74						
1.	F.D: Area, Bdry, Des, Lot 3.			Obc.			
							1
1					(FD6) 0		
163				£			-
Ligaria.		1					

rame of Froperty

Figure 7: Historic document

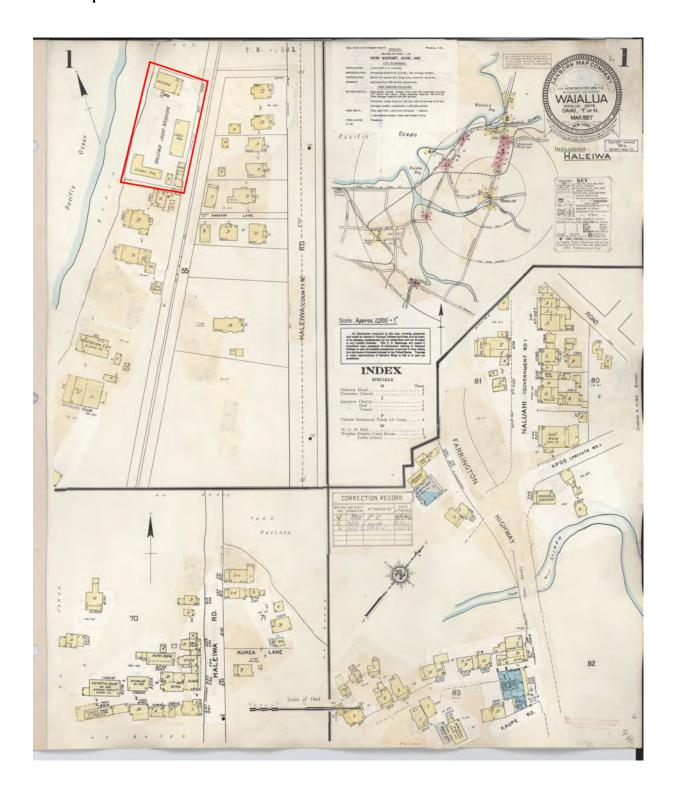
Sanborn Map, 1927 of Waialua, Oahu



Source: Library of Congress Maps and Research Department

Figure 8: Historic document

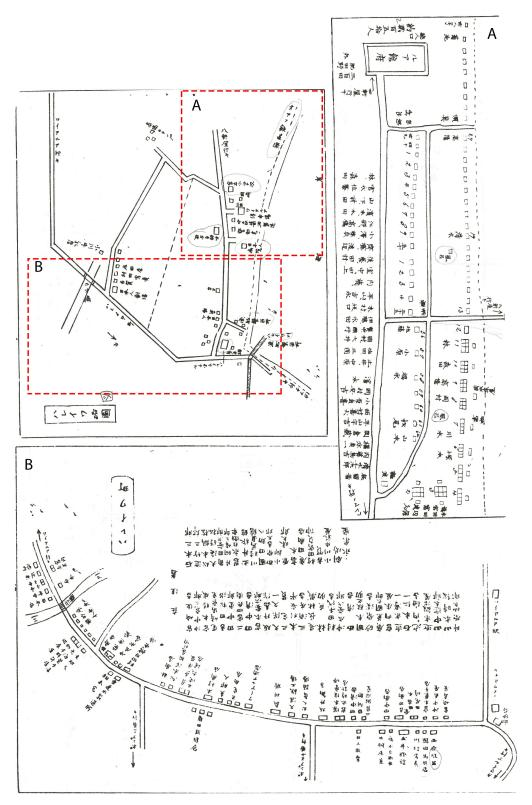
Sanborn Map, 1957 of Waialua, Oahu



Source: Library of Congress Maps and Research Department

Figure 9: Historic document

Japanese Map of Waialua Area

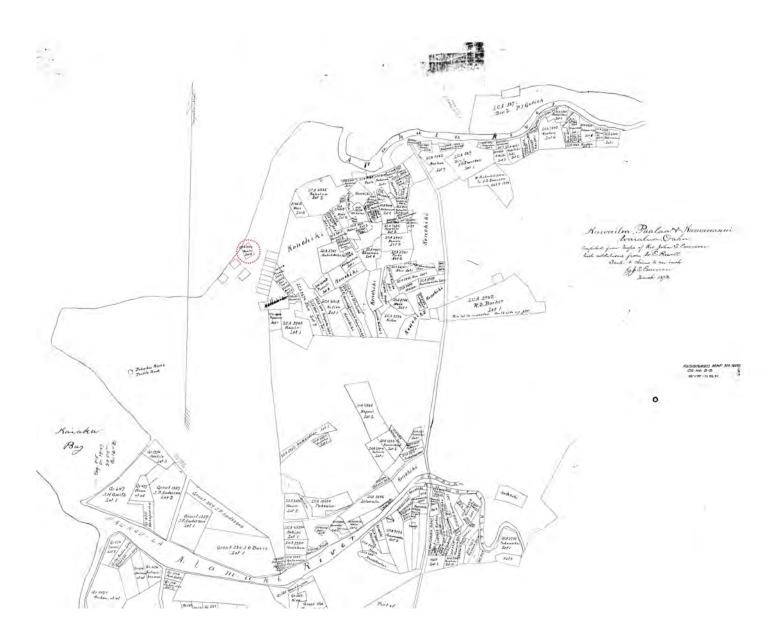


Source: Japanese Census Map

Figure 10: Historic document

**Description:** 

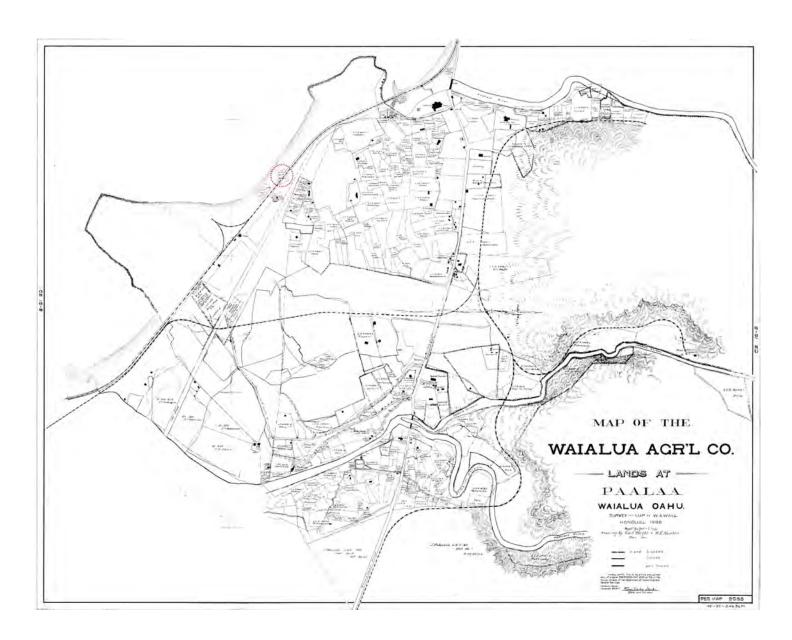
1892 Survey Map of Waialua, Oahu



Source: DLNR Hawaii Historic Resources Research Department

Figure 11: Historic document

1900 Survey Map of Waialua, Oahu



Source: DLNR Hawaii Historic Resources Research Department

Figure 12: Historic document

**Description:** 

Newspaper Article Describing Hotel previously located on site and later rehabilitated to serve at the Temple for Haleiwa Jodo Mission

The premises covered by said mortgage and to be sold on said day at such auction, unless the amount due on said mortgage, with foreclosure expenses, are paid, are as follows:

A leasehold made by Kepano Mele and Kaaemoku to Charles David, dated June 23, 1890, recorded in Liber 206, page 399, duly assigned to said Waialua Hotel Company, Limited, by deed recorded in Liber 240, page 87, the premises included in such lease covers a lot of 47-100 of an acre at Paalaa, Waialua, Oahu, (very near to the O. R. & L. Co.'s station) fully described as Apana 3 of L. C. Award 2903 to — \_\_\_\_\_, Royal Patent 1491, but excepting a strip occupied by the railway. The said lease is for a term of 15 years from date, at a rental of \$120 per annum.

There is standing on said premises a fine, well built two-story building, containing ample room for a small hote. There are also the necessary outhouses and some furniture, all of which goes with the sale.

The location is unsurpassed. The finest of sea bathing is close at hand. A wonderful view of ocean, mountain and field refreshes the eye, in every direction. Winter or summer, the climate is all that could be desired.

2463-Feb. 20, 27, Mar. 6, 13.

Previous Parcel	Next Parcel	Return to Main Search Page	Honolulu Home	Real Property Hom	
		Owner and Parcel Information Print	Owner Info		
Parcel Number		660060100000	Data current as o	f April 16, 2019	
Owner Name Location Address		HALEIWA JODO MISSION Fee Owner	Project Name		
		66-279 A HALEIWA RD	Plat Map	Plat Map PDF	
Property Class		RESIDENTIAL	Parcel Map	GIS Parcel Map	
Land Area (approximate sq ft)		27,284	Legal Information		
Land Area (acres)		0.6264	LOT 3 LCAW 2903:3 27,284 SF		

Figure 13: Historic photo

Name of Property: Haleiwa Jodo Mission

City or Vicinity: Honolulu

Photographer: Unknown

**Date Photographed:** N/A

**Description of Photograph:** Old Temple Building; Pre - Tsunami



Old Jodo Mission

Figure 14: Historic photo

Name of Property: Haleiwa Jodo Mission

City or Vicinity: Honolulu

Photographer: Unknown

**Date Photographed:** c.1950

**Description of Photograph:** 1959 Temple Building



Source: Dedication of The New School, Haleiwa Jodo Mission & Haleiwa Taisho School Opening Ceremony Pamphlet September 6, 1959

Figure 15: Historic photo

Name of Property: Haleiwa Jodo Mission

City or Vicinity: Honolulu

Photographer: Unknown

**Date Photographed:** c.1950

**Description of Photograph:** 1959 Taisho Building and site



Name of Property County and State

Figure 16: Historic photo

Name of Property: Haleiwa Jodo Mission

City or Vicinity: Honolulu

**Photographer:** Unknown

**Date Photographed:** c.1950

**Description of Photograph:** Post Tidal Wave Damage to site



Source: Dedication of The New School, Haleiwa Jodo Mission & Haleiwa Taisho School Opening Ceremony Pamphlet September 6, 1959

Honolulu, Hawaii
County and State

Figure 17: Historic photo

Name of Property: Haleiwa Jodo Mission

Honolulu City or Vicinity:

**Photographer:** Unknown

c.1950 **Date Photographed:** 

Volunteers helping to repair and rebuild the temple and **Description of Photograph:** 

school site after the tidal wave desctruction



Figure 18: Historic photo

Name of Property: Haleiwa Jodo Mission

City or Vicinity: Honolulu

Photographer: Unknown

**Date Photographed:** c.1950

**Description of Photograph:** Progress photos of the rebuilt school building




Figure 19: Historic photo

Name of Property: Haleiwa Jodo Mission

City or Vicinity: Honolulu

Photographer: Unknown

**Date Photographed:** c.1950

**Description of Photograph:** Completed new school building 1959



County and State

Figure 20: Historic photo


Name of Property: Haleiwa Jodo Mission

City or Vicinity: Honolulu

**Photographer:** Unknown

**Date Photographed:** c.1950

**Description of Photograph:** Photos of past Reverends of the Haleiwa Jodo Mission







Photographs:							
Photo #	Name	Description					
1 of 25	Site Photo	View of site from neighboring beach park					
2 of 25	Site photo	View of new temple structure and school building from parking lot					
3 of 25	Property Exterior	View of new temple structure main facade					
4 of 25	Property Exterior	View of new temple structure main facade					
5 of 25	Property Exterior	View of site and school building					
6 of 25	Property Exterior	Southeast facade (main facade) of original temple structure					
7 of 25	Property Exterior	Southwest facade of temple structure from the parking lot					
8 of 25	Property Exterior	Southwest facade of temple structure from the parking lot					
9 of 25	Property Exterior	Northeast facade of temple structure from the beach access path					
10 of 25	Property Exterior	North corner, and northeast facade of temple structure from the beach					
11 of 25	Property Exterior	View of north corner of temple structure from the beach					
12 of 25	Property Exterior	Entry Porch, first floor of temple to utility/storage room					
13 of 25	Property Interior	Entry Porch and front doors of temple					
14 of 25	Property Interior	Entry Porch, second floor of temple (S)					
15 of 25	Property Interior	Entry Porch, second floor of temple (N)					
16 of 25	Property Interior	Looking to the parking lot from the temple front entrance					
17 of 25	Property Interior	Main space in the original temple, altar					
18 of 25	Property Interior	Main space in the original temple (N)					
19 of 25	Property Interior	Main space in the original temple (S)					
20 of 25	Property Interior	Rear room to the right of the altar					
21 of 25	Property Interior	Crawl space between the two rear temple rooms					
22 of 25	Property Interior	Rear room to the left of the altar, looking towards the restroom					
23 of 25	Property Interior	Rear room to the left of the altar					
24 of 25	Property Interior	Original outside stairway, currently enclosed					
25 of 25	Property Interior	Attic of the original temple building					

Photo Key: Setting and Property Photos

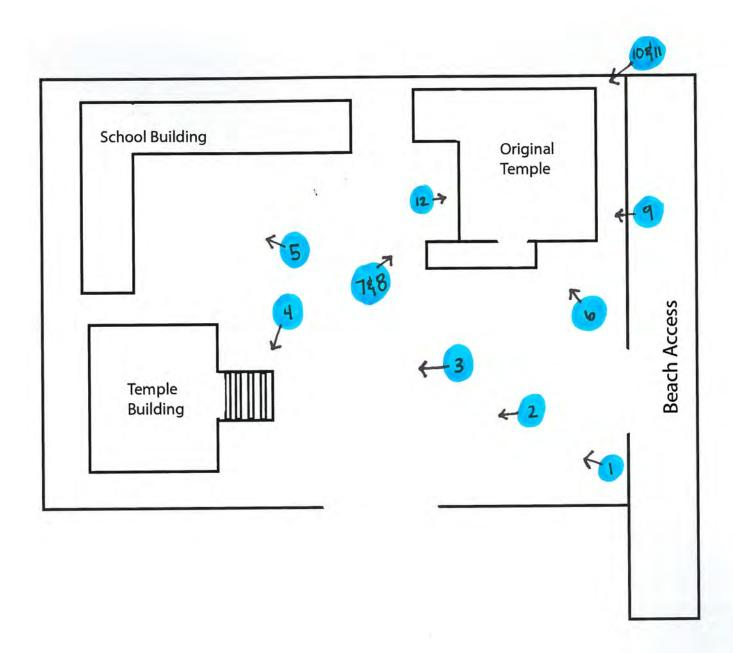


Photo Key: Setting and Property Photos

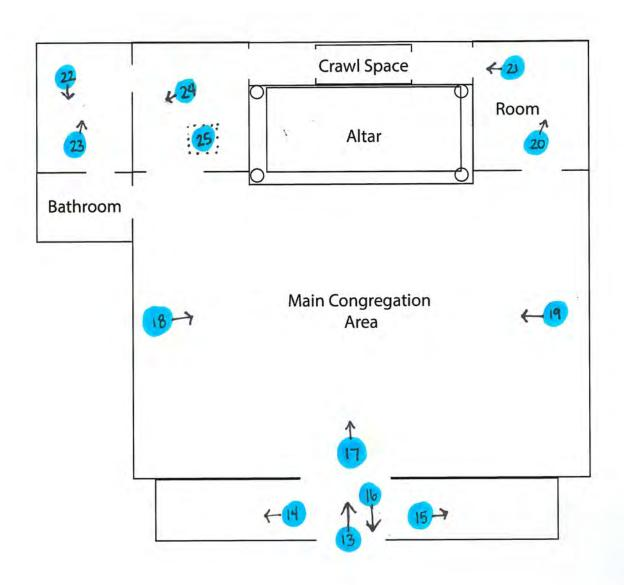


Photo: 1 of 25

Name of Property Haleiwa Jodo Mission

City or VicinityHonoluluPhotographerNatalie BeslDate PhotographedApril 2019

**Description** View of site from neighboring beach park



Photo: 2 of 25

Name of Property Haleiwa Jodo Mission

City or Vicinity HonoluluPhotographer Natalie BeslDate Photographed April 2019

**Description** View of new temple structure and school building from parking lot



Photo:3 of 25

Name of Property Haleiwa Jodo Mission

City or Vicinity HonoluluPhotographer Natalie BeslDate Photographed April 2019

**Description** View of new temple structure main facade



**Photo: 4 of 25** 

Name of Property Haleiwa Jodo Mission

City or Vicinity Honolulu
Photographer Natalie Besl

**Date Photographed** April 2019

**Description** View of new temple structure main facade



**Photo: 5 of 25** 

Name of Property Haleiwa Jodo Mission

City or Vicinity HonoluluPhotographer Natalie BeslDate Photographed April 2019

**Description** View of site and school building



## Photo:6 of 25

Name of Property Haleiwa Jodo Mission

City or Vicinity HonoluluPhotographer Natalie BeslDate Photographed April 2019

**Description** Southeast facade (main facade) of temple structure



**Photo:** 7 of 25

Name of Property Haleiwa Jodo Mission

City or Vicinity HonoluluPhotographer Natalie BeslDate Photographed April 2019

**Description** Southwest facade of temple structure from the parking lot



**Photo: 8 of 25** 

Name of Property Haleiwa Jodo Mission

City or VicinityHonoluluPhotographerNatalie BeslDate PhotographedApril 2019

**Description** Southwest facade of temple structure from the parking lot

Camera Facing NE



**Photo: 9 of 25** 

Name of Property Haleiwa Jodo Mission

City or Vicinity HonoluluPhotographer Natalie BeslDate Photographed April 2019

**Description** northeast facade of temple structure from the beach access path



Photo: 10 of 25

Name of Property Haleiwa Jodo Mission

City or VicinityHonoluluPhotographerNatalie BeslDate PhotographedApril 2019

**Description** North corner, and northeast facade of temple structure from the beach



Photo: 11 of 25

Name of Property Haleiwa Jodo Mission

City or Vicinity HonoluluPhotographer Natalie BeslDate Photographed April 2019

**Description** View of north corner of temple structure from the beach



Photo: 12 of 25

Name of Property Haleiwa Jodo Mission

City or Vicinity HonoluluPhotographer Natalie BeslDate Photographed April 2019

**Description** Entry Porch, first floor of temple to utility/storage room

Camera Facing NE




Photo:13 of 25

Name of Property Haleiwa Jodo Mission

City or VicinityHonoluluPhotographerNatalie BeslDate PhotographedApril 2019

**Description** Entry Porch and front doors of temple

Camera Facing NW



Photo: 14 of 25

Name of Property Haleiwa Jodo Mission

City or VicinityHonoluluPhotographerNatalie BeslDate PhotographedApril 2019

**Description** Entry Porch, second floor of temple

Camera Facing SW



## Photo:15 of 25

Name of Property Haleiwa Jodo Mission

City or Vicinity HonoluluPhotographer Natalie BeslDate Photographed April 2019

**Description** Entry Porch, second floor of temple

Camera Facing NE




Photo: 16 of 25

Name of Property Haleiwa Jodo Mission

City or VicinityHonoluluPhotographerNatalie BeslDate PhotographedApril 2019

**Description** Looking to the parking lot from the temple front entrance

**Camera Facing** E



Name of Property

Photo:17 of 25

Name of Property Haleiwa Jodo Mission

City or VicinityHonoluluPhotographerNatalie BeslDate PhotographedApril 2019

**Description** Main space in the original temple, altar

Camera Facing W



Photo: 18 of 25

Name of Property Haleiwa Jodo Mission

City or Vicinity

Photographer

Date Photographed

Honolulu

Natalie Besl

April 2019

**Description** Main space in the original temple

Camera Facing N



Photo: 19 of 25

Name of Property Haleiwa Jodo Mission

City or VicinityHonoluluPhotographerNatalie BeslDate PhotographedApril 2019

**Description** Main space in the original temple

Camera Facing S



## Photo:20 of 25

Name of Property Haleiwa Jodo Mission

City or Vicinity HonoluluPhotographer Natalie BeslDate Photographed April 2019

**Description** Rear room to the right of the altar

Camera Facing W



Photo: \_21 of 25

Name of Property Haleiwa Jodo Mission

City or Vicinity HonoluluPhotographer Natalie BeslDate Photographed April 2019

**Description** Crawl space between the two rear temple rooms

**Camera Facing** S



Name of Property

Photo: 22 of 25

Name of Property Haleiwa Jodo Mission

City or VicinityHonoluluPhotographerNatalie BeslDate PhotographedApril 2019

**Description** Rear room to the left of the altar, looking towards the restroom

**Camera Facing** E



Photo: 23 of 25

Name of Property Haleiwa Jodo Mission

City or Vicinity HonoluluPhotographer Natalie BeslDate Photographed April 2019

**Description** Rear room to the left of the altar

Camera Facing NW




Photo: 24 of 25

Name of Property Haleiwa Jodo Mission

City or Vicinity Honolulu
Photographer Natalie Besl

**Date Photographed** April 2019

**Description** Original outside stairway, currently enclosed

Camera Facing SW




Photo: 25 of 25

Name of Property Haleiwa Jodo Mission

City or VicinityHonoluluPhotographerNatalie BeslDate PhotographedApril 2019

**Description** Attic of the original temple building

Camera Facing NE

