# National Register of Historic Places Registration Form

This form is for use in nominating or requesting determinations for individual properties and districts. See instructions in National Register Bulletin, *How to Complete the National Register of Historic Places Registration Form.* If any item does not apply to the property being documented, enter "N/A" for "not applicable." For functions, architectural classification, materials, and areas of significance, enter only categories and subcategories from the instructions.

1. Name of Property				
Historic name: <u>Coella Nye Residence</u>				
Other names/site number: La Pietra Condominium Unit 8				
Name of related multiple property listing:				
La Pietra Townhouse				
(Enter "N/A" if property is not part of a multiple property listing				

### 2. Location

Street & number:	3032 La P	ietra Circ	cle		
City or town:	Honolulu	State:	Hawaii	_County: _	Honolulu
Not For Publicati	on:	Vicinit	y:	-	

### 3. State/Federal Agency Certification

As the designated authority under the National Historic Preservation Act, as amended,

I hereby certify that this <u>nomination</u> request for determination of eligibility meets the documentation standards for registering properties in the National Register of Historic Places and meets the procedural and professional requirements set forth in 36 CFR Part 60.

In my opinion, the property \_\_\_\_\_ meets \_\_\_\_ does not meet the National Register Criteria. I recommend that this property be considered significant at the following level(s) of significance:

nationa	l .	statewide	_X_	_local
Applicable N	National Reg	gister Criteria:		
_X_A	B	_X_C	D	

Signature of certifying official/Title:

Date

State or Federal agency/bureau or Tribal Government

In my opinion, the property meets	does not meet the National Register criteria.		
Signature of commenting official:	Date		
Title :	State or Federal agency/bureau or Tribal Government		

Coella Nye Residence Name of Property Honolulu Hawaii County and State

### 4. National Park Service Certification

I hereby certify that this property is:

- \_\_\_\_ entered in the National Register
- \_\_\_\_ determined eligible for the National Register
- \_\_\_\_ determined not eligible for the National Register
- \_\_\_\_ removed from the National Register
- \_\_\_\_ other (explain:) \_\_\_\_\_\_

Signature of the Keeper

Date of Action

### 5. Classification

#### **Ownership of Property**

(Check as many boxes as Private:	s apply.)
Public – Local	
Public – State	
Public – Federal	

### **Category of Property**

(Check only one box.)

Building(s)	X
District	
Site	
Structure	
Object	

Coella Nye Residence		Honolulu Hawaii
Name of Property		County and State
Number of Resources within P	roperty	
(Do not include previously listed	l resources in the count)	
Contributing	Noncontributing	
1		buildings
		sites
		structures
		objects
<u>     1         1                     </u>		Total

Number of contributing resources previously listed in the National Register <u>None</u>

### 6. Function or Use Historic Functions (Enter categories from instructions.) Domestic/Multiple Dwelling

\_\_\_\_\_

Current Functions (Enter categories from instructions.) \_\_\_Domestic/Multiple Dwelling \_\_

Coella Nye Residence Name of Property Honolulu Hawaii County and State

#### 7. Description

### **Architectural Classification**

(Enter categories from instructions.)

**Materials:** (enter categories from instructions.) Principal exterior materials of the property: <u>lava rock walls, horizontal lap wood walls,</u> <u>poured concrete foundation,</u>

#### **Narrative Description**

(Describe the historic and current physical appearance and condition of the property. Describe contributing and noncontributing resources if applicable. Begin with **a summary paragraph** that briefly describes the general characteristics of the property, such as its location, type, style, method of construction, setting, size, and significant features. Indicate whether the property has historic integrity.)

#### **Summary Paragraph**

The Coella Nye residence is situated in the La Pietra Townhouse complex, a quiet residential neighborhood on the western base of Diamond Head, between La Pietra and Kapiolani Park. It faces southeast and sits along La Pietra Circle on a flat parcel with its front lawn running to the street. It is the right half of a two-story, modern Hawaii style duplex which has lava rock walls on the first story and horizontal lap siding on the second. The unit is slightly projecting from its neighboring unit. The unit has a low pitched, Euroshield shingled, hip-gablet roof with overhanging eaves and exposed rafter tails. The building sits on a poured in place reinforced concrete foundation, and a single story, two car carport with a built-up, flat roof is attached to the northeast side of the building, connecting it to the adjoining duplex. The carport is accessed by a short paved driveway. The three bedroom, three and a half bath townhouse has 2,228 square feet under roof, and is in excellent condition. It retains its historic integrity of location, setting, design, materials, craftsmanship, feelings and associations.

**Narrative Description** 

Honolulu Hawaii

Name of Property County and State The Coella Nye residence is located along the east side of La Pietra Circle after its initial bend, facing southeast, opposite a large retaining wall, above which is La Pietra School for Girls. A broad, tile paved sidewalk runs from the street to the unit's inset entry lanai, which is one step up from the sidewalk.

The balanced, asymmetric façade of the unit is two bays wide with three projecting, 8' high lava rock walls demarcating the bays, with a wall extending out from each corner of the unit and another from the middle. The right bay is essentially a wall of glass, with a pair of sliding doors flanked by single pane fixed windows on the first story and three single pane fixed windows on the second, which extend to the building's top plate. A sun screen projects from the interstice between the first and second stories. A low lava rock wall encloses the area immediately in front of the ground level doors and windows to form an 8' deep, small, lushly planted, private space, with the wood slats of the sun screen above.

The left bay contains the left-of-center entry as well as a pair of single pane sliding windows. The entry is framed by the center projecting wall on its right side and a lava rock pilaster on the left. The windows, like all windows and exterior sliding doors in the townhouse complex, are bronze anodized aluminum, and if not original, replaced the originals in-kind. The entry lanai's floor continues the tile pavers of the sidewalk and is sheltered by a projecting second story balcony, which runs the length of the left bay.

A historic double door with recessed panels provides entry to the unit. The doors retain their original thumb latch and hardware. The doors open on a front to rear running corridor which leads toward the dining area. A door in the hall's northeast wall opens on a half bath, which has been remodeled, and a door in the opposite wall opens on a bedroom. The two panel doors are not historic. The half bath is an "island" around which flow the hallway, living room and dining area.

The downstairs bedroom's ceiling features two exposed, lateral running beams. In the southeast wall a pair of single pane sliding windows provides light and ventilation. New interior louvered shutters regulate the light. In the room's northwest wall a non-original two panel door opens on the bathroom. The bathroom has been remodeled. The bedroom's closet is behind a pair of wood, louvered, bi-fold doors immediately opposite the bedroom's entry door.

The living room has a two story, 17' high ceiling with three exposed lateral running beams. At the front, southeast side, of the living room is a pair of 8' high, single pane sliding doors, which are flanked on either side by a fixed single pane window. Above these doors and windows is a set of three single pane, fixed windows which extend almost to the ceiling. The living room, as well as the entire first floor has a new wood laminate floor with a 5" high baseboard.

The rear, northwest, wall of the living room features a pair of 8' high, single pane, sliding doors flanked by single pane fixed windows on either side. These windows and doors are surmounted by four single pane fixed windows. The doors lead out to a rear, inset lanai. The lanai has a slate floor, and flows out into the back yard as a patio, extending to front on the kitchen/dining room's rear doors. A sun screen projects from the living room's rear wall and wraps around the

Honolulu Hawaii

County and State

Name of Property dining room's side wall. A balcony projects from the dining-kitchen area's rear wall. Both the balcony and sun screen are supported by lava rock walls at their termini, with their supporting beams extending beyond the ends of the walls. The patio is squared off at its outer edge and a modest lawn lies beyond it. A mock orange hedge (Murraya paniculata) forms a backdrop of the edge of the unit's property and sits above a 4' to 6'-3" high lava rock retaining wall. Other tropical foliage adorns the sides of the yard.

On the interior, a 16" x 19" lava rock column marks the southwest terminus of the living room's rear wall, and to its west is the dining area and kitchen. The dining-kitchen area has an 8' high ceiling with four exposed beams running laterally across it. The kitchen runs along the southwest wall and has been remodeled. A louvered door in the kitchen's southeast wall opens on a laundry room.

The northeast wall of the dining-kitchen area is of lava rock and has a pair of 8' high single pane sliding doors, and the northwest wall has a similar pair of sliding doors flanked by single pane fixed windows. Both of these sets of sliding doors open on the lanai and patio.

The northwest wall of the half bath island features a recessed, built-in cabinet. The cabinet is behind a wood dogleg stairway which leads to the second floor. The stair's twelve floating treads ascend to a landing before proceeding another three steps to the second floor with its two bedrooms and two baths. The stairs have a non- original handrail with glass panels. The stair opens on a short, front to rear hall. The stair's railing flows from the stairway to define the hallway's northeast side, which overlooks the living room. Two doors in the hall's southwest wall open on a closet and the rear bedroom, while a door at the southeast end of the hall accesses the front bedroom. All interior doors on the second floor are two panel and not original.

A closet, with four pairs of louvered, wood, bi-fold doors doors runs the length of the rear bedroom's southwest wall. In the bedroom's northwest wall is a pair of 7' high, single pane sliding doors flanked by single pane fixed windows, which access a balcony. The 52" wide balcony has a wood slat floor and a 44" high metal railing, and runs the length of the bedroom. It affords views of the lower portion of the townhouse complex and the ocean. In addition to the door's exterior sliding screen doors, a pair of interior, louvered, quadra-fold shutters control the light entering the room. In the bedroom's southeast wall a door opens into a remodeled bathroom. It is separated into two spaces via a wall with an original, pocket door. The initial space has a sink and counter on either side while the second holds a toilet and a walk-in shower.

The front bedroom has an opening at its east corner, which provides access to the bathroom. The bathroom has been remodeled and has an area with a sink and counter, and another with the toilet and walk-in shower, separated by a two panel hinged door. Along the southwest wall of the bedroom is a closet with a pair of louvered, bi-fold doors. The bedroom's southeast wall has a pair of 7' high, single pane sliding doors which lead out to a balcony. This balcony is similar to the rear balcony, and runs the length of the bedroom. It affords views of La Pietra School for Girls with Diamond Head in the background. In addition to the doors' exterior sliding screen doors, three pairs of interior, louvered, bi-fold shutters control the light entering the room. The

Honolulu Hawaii Name of Property County and State front wall of the unit jogs out at the middle of the balcony to accommodate the interior bedroom nook.

The Coella Nye residence retains its historic integrity. Alterations include the refinishing of the first floor walls and floor, the remodeling of the kitchen and bathrooms, and the remodeling of the stair, These alterations are typical interior modifications found in many of the units in the La Pietra townhouse complex and do not compromise the historic character of the units within the complex. The original spatial configuration and the indoor/outdoor relationships of the unit remain intact and readily recognizable as do the exterior massing, sliding doors, windows, and appearance.

Coella Nye Residence Name of Property

Х

Х

Honolulu Hawaii County and State

#### 8. Statement of Significance

#### **Applicable National Register Criteria**

(Mark "x" in one or more boxes for the criteria qualifying the property for National Register listing.)

- A. Property is associated with events that have made a significant contribution to the broad patterns of our history.
- B. Property is associated with the lives of persons significant in our past.
- C. Property embodies the distinctive characteristics of a type, period, or method of construction or represents the work of a master, or possesses high artistic values, or represents a significant and distinguishable entity whose components lack individual distinction.
  - D. Property has yielded, or is likely to yield, information important in prehistory or history.

### **Criteria Considerations**

(Mark "x" in all the boxes that apply.)

A. Owned by a religious institution or used for religious purposes
B. Removed from its original location
C. A birthplace or grave
D. A cemetery
E. A reconstructed building, object, or structure
F. A commemorative property
G. Less than 50 years old or achieving significance within the past 50 years

### Areas of Significance

(Enter categories from instructions.)

\_\_Architecture\_

Community Planning and Development

Coella Nye Residence Name of Property Honolulu Hawaii

County and State

**Period of Significance** 

1967-1971\_\_\_\_\_

Significant Dates

\_\_\_\_1971

Significant Person

(Complete only if Criterion B is marked above.) N/A

**Cultural Affiliation** 

<u>N/A</u>

Architect/Builder Louis Pursel architect

**Statement of Significance Summary Paragraph** (Provide a summary paragraph that includes level of significance, applicable criteria, justification for the period of significance, and any applicable criteria considerations.)

The Coella Nye residence is significant on the local level under criterion C, as a good example of a luxury townhouse unit built in Honolulu during the late 1960s in a modern Hawaii style. The unit includes a number of distinctive features and is typical of its period in its design, materials, workmanship and methods of construction. The townhouse is also significant at the local level under criterion A for its associations with the development of townhouse complexes in Hawaii and its associations with the historic preservation movement.

The 1967-1971 period of significance was chosen in accordance with the instructions on how to complete a national register nomination form provided in National Register Bulletin 16A: "For architecturally significant properties, the period of significance is the date of construction" As noted above, under significant dates, 1971 is the date of construction. The bulletin further states, "For properties associated with historic trends, such as commercial development, the

Honolulu Hawaii

Name of Property County and State period of significance is the span of time when the property actively contributed to the trend." As is noted above under, "significant dates", 1971 is the year of construction, and 1967-1970 are the years in which historic preservation concerns were raised and resolved.

**Narrative Statement of Significance** (Provide at least **one** paragraph for each area of significance.)

The Nye residence's architectural significance, as well as its associations with townhouse development in Hawaii and historic preservation in Hawaii, are explained in the La Pietra Townhouse multiple property nomination.

The deed to unit 8 of the La Pietra Townhouse development was conveyed to Wilfred Youth and Herbert Izaki in August 1971, and eight months later they sold the unit to Coella Nye. Wilfred Youth was the attorney for Headrick Development Company. Coella Nye's primary address was in Menlo Park, California.

Coella Nye Residence Name of Property Honolulu Hawaii County and State

#### 9. Major Bibliographical References

Bibliography (Cite the books, articles, and other sources used in preparing this form.)

City and County Tax Office records.

State Bureau of Conveyances, book 8446 page 9, and book 9043 page 272

Original plans for La Pietra Condominium

Polk's City Directories for Honolulu 1970-1977

Building permits associated with TMK 3-1-029:0330008

#### **Previous documentation on file (NPS):**

- \_\_\_\_\_ preliminary determination of individual listing (36 CFR 67) has been requested
- \_\_\_\_\_ previously listed in the National Register
- \_\_\_\_\_previously determined eligible by the National Register
- \_\_\_\_\_designated a National Historic Landmark
- \_\_\_\_\_ recorded by Historic American Buildings Survey #\_\_\_\_\_
- \_\_\_\_\_recorded by Historic American Engineering Record # \_\_\_\_\_
- \_\_\_\_\_ recorded by Historic American Landscape Survey #\_\_\_\_\_

#### Primary location of additional data:

- <u>X</u> State Historic Preservation Office
- \_\_\_\_ Other State agency
- \_\_\_\_\_ Federal agency
- \_\_\_\_\_ Local government
- \_\_\_\_\_ University
- \_\_\_\_ Other
  - Name of repository: \_\_\_\_\_

Historic Resources Survey Number (if assigned): \_\_\_\_\_

Coella Nye Residence Name of Property Honolulu Hawaii County and State

#### **10. Geographical Data**

Acreage of Property \_\_\_\_less than one acre\_\_\_\_\_

Use either the UTM system or latitude/longitude coordinates

#### Latitude/Longitude Coordinates

Datum if other than WGS84: <u>BING</u>	_[https://www	w.bing.com/maps/trail/Oahu,-Hawaii-
Hawaii?id=cae5608608c34251b8135d0	ea66ea1ba]	
(enter coordinates to 6 decimal places)		
Latitude: 21.261557	Longitude:	157.816301

#### Or UTM References

Datum (indicated on USGS map):

NAD 1927 or	NAD 1983	
1. Zone:	Easting:	Northing:
2. Zone:	Easting:	Northing:
3. Zone:	Easting:	Northing:
4. Zone:	Easting :	Northing:

### Verbal Boundary Description (Describe the boundaries of the property.)

The property being nominated includes all the property owned by John and June Sullivan in 2022 as described by Tax Map Key: 3-1-029:0330008

Boundary Justification (Explain why the boundaries were selected.)

This is the parcel of land associated with this building since its construction.

Coella Nye Residence Name of Property Honolulu Hawaii

County and State

#### **11. Form Prepared By**

name/title:	Don Hibbard				
organization:	self				
street & number:	45-287 Kok	okahi Placo	9		
city or town:	Kaneohe	state:	<u>Hawaii</u>	zip code:_ <u>96744</u>	
e-mail				-	
telephone: (808	)-542-6230				
date: October	r 9, 2021		_		

#### **Additional Documentation**

Submit the following items with the completed form:

• **Maps:** A **USGS map** or equivalent (7.5 or 15 minute series) indicating the property's location.

**Owner:** 

John and June Sullivan 106 Alder Avenue San Anselmo, California 94560

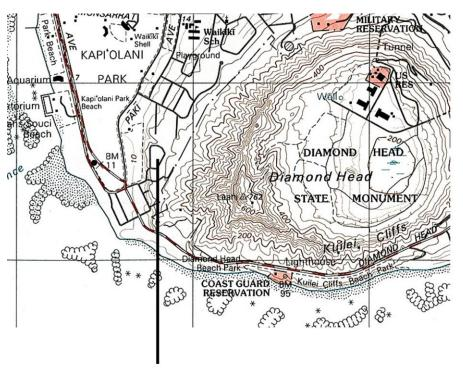
**Paperwork Reduction Act Statement:** This information is being collected for applications to the National Register of Historic Places to nominate properties for listing or determine eligibility for listing, to list properties, and to amend existing listings. Response to this request is required to obtain a benefit in accordance with the National Historic Preservation Act, as amended (16 U.S.C.460 et seq.).

**Estimated Burden Statement**: Public reporting burden for this form is estimated to average 100 hours per response including time for reviewing instructions, gathering and maintaining data, and completing and reviewing the form. Direct comments regarding this burden estimate or any aspect of this form to the Office of Planning and Performance Management. U.S. Dept. of the Interior, 1849 C. Street, NW, Washington, DC.

Coella Nye Residence

Name of Property

USGS



Nye Residence

Honolulu Hawaii County and State

Coella Nye Residence Name of Property Honolulu Hawaii County and State

# **Photo Log**

Name of Property: Nye Residence

City or Vicinity: Honolulu

County: Honolulu State: Hawaii

Photographer: Kikuyo Akao

Date Photographed: July 7, 2021

# View of the front of unit 8 and adjoining carport from the east



Coella Nye Residence Name of Property Honolulu Hawaii County and State

# Photo Log

Name of Property: Nye Residence

City or Vicinity: Honolulu

County: Honolulu State: Hawaii

Photographer: Kikuyo Akao

Date Photographed: July 7, 2021

View of the front of unit 8 from the southeast



Coella Nye Residence Name of Property Honolulu Hawaii County and State

# Photo Log

Name of Property: Nye Residence

City or Vicinity: Honolulu

County: Honolulu State: Hawaii

Photographer: Kikuyo Akao

Date Photographed: July 7, 2021

View of the exterior, front of living room bay from the south



Coella Nye Residence Name of Property Honolulu Hawaii County and State

### Photo Log

Name of Property: Nye Residence

City or Vicinity: Honolulu

County: Honolulu State: Hawaii

Photographer: Kikuyo Akao

Date Photographed: July 7, 2021

#### View of the front windows and sun screen from the south



Coella Nye Residence Name of Property Honolulu Hawaii County and State

# Photo Log

Name of Property: Nye Residence

City or Vicinity: Honolulu

County: Honolulu State: Hawaii

Photographer: Kikuyo Akao

Date Photographed: July 7, 2021

View of the entry from the southeast



Coella Nye Residence Name of Property Honolulu Hawaii County and State

# **Photo Log**

Name of Property: Nye Residence

City or Vicinity: Honolulu

County: Honolulu State: Hawaii

Photographer: Kikuyo Akao

Date Photographed: July 7, 2021

View of the foyer from the east



Coella Nye Residence Name of Property Honolulu Hawaii County and State

# **Photo Log**

Name of Property: Nye Residence

City or Vicinity: Honolulu

County: Honolulu State: Hawaii

Photographer: Kikuyo Akao

Date Photographed: July 7, 2021

View of the living room with front windows from second floor hall the west



Coella Nye Residence Name of Property Honolulu Hawaii County and State

# **Photo Log**

Name of Property: Nye Residence

City or Vicinity: Honolulu


County: Honolulu State: Hawaii

Photographer: Kikuyo Akao

Date Photographed: July 7, 2021

View of the living room from the northwest, looking toward the front windows

8 of 16



Sections 9-end page 22

Coella Nye Residence Name of Property Honolulu Hawaii County and State

# **Photo Log**

Name of Property: Nye Residence


City or Vicinity: Honolulu

County: Honolulu State: Hawaii

Photographer: Kikuyo Akao

Date Photographed: July 7, 2021

View of the living room from the southeast looking towards rear windows



Coella Nye Residence Name of Property Honolulu Hawaii County and State

# Photo Log

Name of Property: Nye Residence

City or Vicinity: Honolulu

County: Honolulu State: Hawaii

Photographer: Kikuyo Akao

Date Photographed: July 7, 2021

View of the living room's rear wall from the west



Coella Nye Residence Name of Property Honolulu Hawaii County and State

# **Photo Log**

Name of Property: Nye Residence


City or Vicinity: Honolulu

County: Honolulu State: Hawaii

Photographer: Kikuyo Akao

Date Photographed: July 7, 2021

View of the stair, kitchen-dining area in background from the east



Coella Nye Residence Name of Property Honolulu Hawaii County and State

# Photo Log

Name of Property: Nye Residence

City or Vicinity: Honolulu

County: Honolulu State: Hawaii

Photographer: Kikuyo Akao

Date Photographed: July 7, 2021

View of the back of unit 8 from the north



Coella Nye Residence Name of Property Honolulu Hawaii County and State

# Photo Log

Name of Property: Nye Residence

City or Vicinity: Honolulu

County: Honolulu State: Hawaii

Photographer: Kikuyo Akao

Date Photographed: July 7, 2021

View of the back yard and patio from the east



Coella Nye Residence Name of Property Honolulu Hawaii County and State

# **Photo Log**

Name of Property: Nye Residence


City or Vicinity: Honolulu

County: Honolulu State: Hawaii

Photographer: Kikuyo Akao

Date Photographed: July 7, 2021

### View of the stair and second floor hall from the northeast



Coella Nye Residence Name of Property Honolulu Hawaii County and State

# **Photo Log**

Name of Property: Nye Residence

City or Vicinity: Honolulu

County: Honolulu State: Hawaii

Photographer: Kikuyo Akao

Date Photographed: July 7, 2021

### View of the first floor bedroom from the north



Coella Nye Residence Name of Property Honolulu Hawaii County and State

# **Photo Log**

Name of Property: Nye Residence

City or Vicinity: Honolulu

County: Honolulu State: Hawaii

Photographer: Kikuyo Akao

Date Photographed: July 7, 2021

View of the rear bedroom from the southeast

