Additional Information			
Figure #	Name	Description	
1	USGS map	USGS map with property indicated	
2	GIS Map	GIS map showing boundaries and surrounding area of property	
3	Google Map	Google map showing boundaries and surrounding area of property	
4	Complex Map	Map of nominated area	

East-West Center Name of Property

USGS Map:

Honolulu, HI County and State

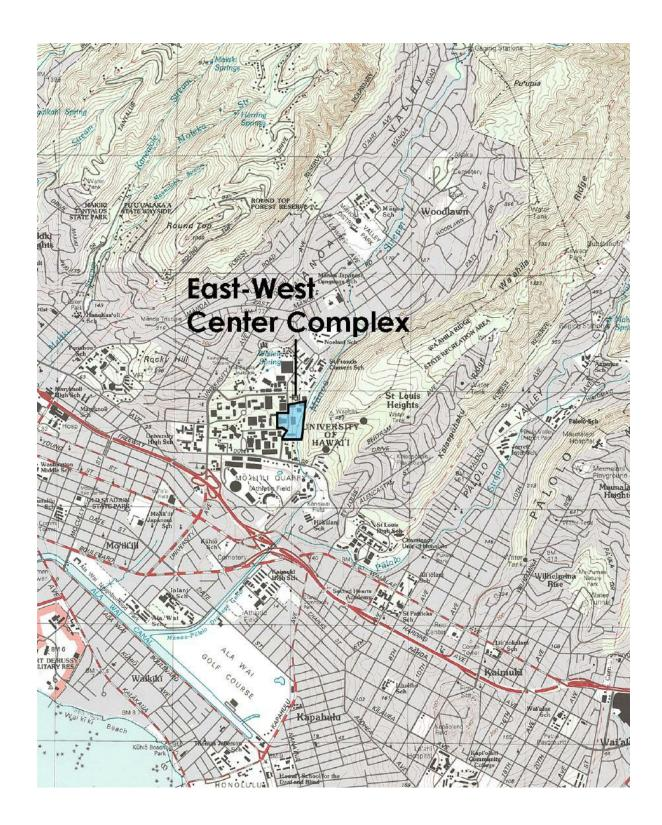
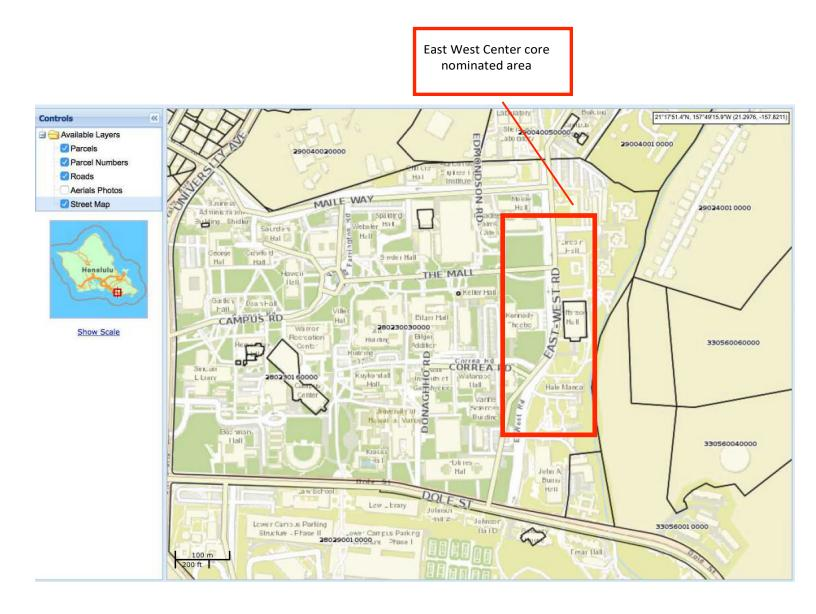


Figure 2: GIS Map Showing Property Location

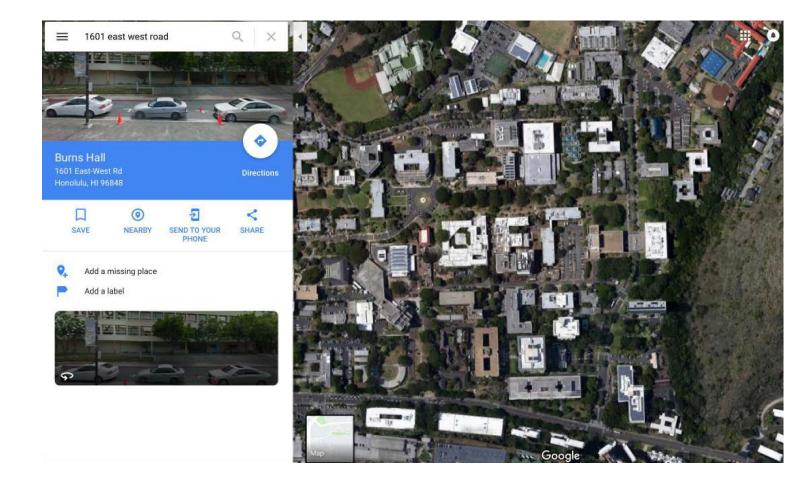


East West Center

Name of Property

Figure 3: Google Earth Map of property

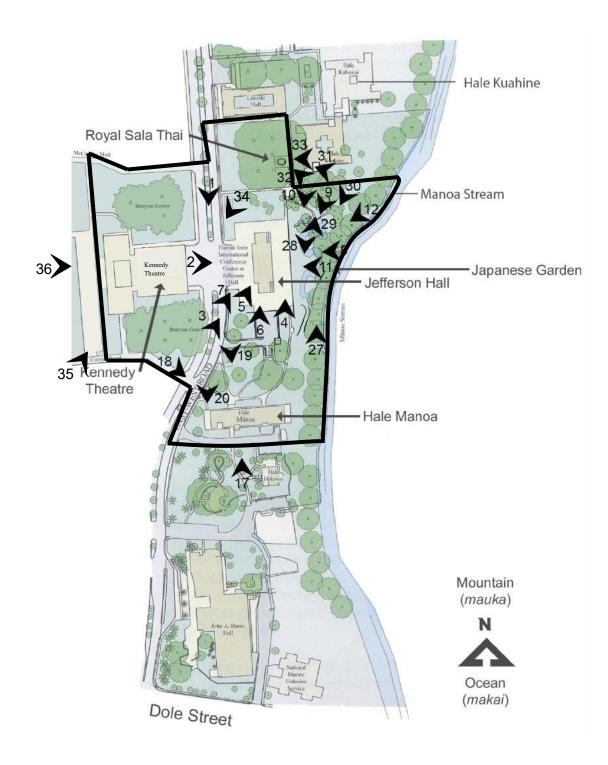
1601 East West Road, Honolulu Hawaii 96848



East-West Center Name of Property

Sketch map and photograph location key:

Honolulu, HI County and State



East-West Center

Honolulu, HI County and State

operty	
Photograph No.	Description
1 of 41	View looking south along East-West Road, with Jefferson Hall on the left, Hale Manoa in the center, and Kennedy Theater on the right
2 of 41	Jefferson Hall; Front elevation taken from Kennedy Theatre
3 of 41	Jefferson Hall; From the south side of East West Road
4 of 41	Jefferson Hall; Back viewing deck of Jefferson Hall overlooking Japanese Garden to right
5 of 41	Jefferson Hall; East-West Road entrance to Jefferson Hall
6 of 41	Jefferson Hall; View down front arcade of support arches
7 of 41	Jefferson Hall; Oblique view of front elevation
8 of 41	Jefferson Hall; Back panorama of Jefferson Hall from Japanese Garden
9 of 41	Jefferson Hall; Oblique view of rear elevation
10 of 41	Jefferson Hall; View of portions of Japanese Garden and Jefferson Hall from northern hillside
11 of 41	Jefferson Hall; View of portion of Jefferson Hall showing detail of garden level arch form. Japanese Garden in foreground.
12 of 41	Jefferson Hall; Japanese Garden, showing stream with Japanese carp
13 of 41	Jefferson Hall; Interior view of ground floor of Keoni Auditorium
14 of 41	Jefferson Hall; Interior view of 2nd floor hallway leading to offices and conference rooms
15 of 41	Jefferson Hall; View of Affandi fresco at south end of building
16 of 41	Jefferson Hall; View of Charlot fresco at north end of building
17 of 41	Hale Manoa; Looking north
18 of 41	Hale Manoa; Looking from Kennedy Theatre
19 of 41	Hale Manoa; Looking through landscaped area between Jefferson Hall and Hale Manoa
20 of 41	Hale Manoa; Ground level and first 3 stories of Hale Manoa showing center living room floor (ope air) sandwiched between upper and lower bedroom floors
21 of 41	Hale Manoa; Interior view of bedroom floor, typical hallway
22 of 41	Hale Manoa; "Living room" level (community floors) taken from exterior hallway
23 of 41	Hale Manoa; Communal kitchen on one of the "community" floors
24 of 41	Hale Manoa; Living room space on one of the "community" floors.
25 of 41	Hale Manoa; 6th floor "community level bay being used as area for refrigerator and storage. Doo
	at right opens to stair leading to individual dorm rooms
26 of 41	Hale Manoa; Interior view of typical dorm room
27 of 41	Japanese Garden; View looking north with Jefferson Hall at left
28 of 41	Japanese Garden; Garden with Hale Manoa and Jefferson Hall behind
29 of 41	Japanese Garden; Garden and stream looking north toward teahouse
30 of 41	Japanese Garden; View looking south with Jefferson Hall at right
31 of 41	Royal Thai Sala; North of main building complex
32 of 41	Royal Thai Sala; Oblique view
02 01 41	
33 of 41	Royal Thai Sala; Front elevation

East-West Center Name of Property Honolulu, HI County and State

Photographs:

Submit clear and descriptive photographs. The size of each image must be 1600x1200 pixels at 300 ppi (pixels per inch) or larger. Key all photographs to the sketch map.

Name of Property:	East-West Center Complex	
City or Vicinity:	Honolulu	
County:	Honolulu	State: HI
Photographer:	David Franzen	
Date Photographed:	June 12, 2009	

Description of Photograph(s) and number: View looking south along East-West Road, with Jefferson Hall on the left, Hale Manoa in the center, and Kennedy Theater on the right.

1 of 41



East-West Center Name of Property

Honolulu, HI County and State

Name of Property: East-West Center Complex Honolulu City or Vicinity: County: Honolulu State: HI David Franzen Photographer: June 12, 2009 Date Photographed:

Description of Photograph(s) and number: Jefferson Hall; Front elevation taken from Kennedy

Theatre 2 of 41.



East-West Center


Name of Property

Honolulu, HI County and State

Name of Property:	East-West Center Complex	
City or Vicinity:	Honolulu	
County:	Honolulu	State: HI
Photographer:	David Franzen	
Date Photographed:	June 12, 2009	

Description of Photograph(s) and number: Jefferson Hall; From the south side of East

West Road. 3 of 41



East-West Center			
Name of Property			
Name of Property: City or Vicinity: County: Photographer: Date Photographed:	East-West Center Complex Honolulu Honolulu David Franzen June 12, 2009	State: HI	
Date i notographeu.	June 12, 2003		

Description of Photograph(s) and number: Jefferson Hall; Back viewing deck of Jefferson Hall overlooking Japanese Garden to right.

4 of 41.



Honolulu, HI County and State

East-West Center Name of Property			<u> </u>
Name of Property: City or Vicinity: County: Photographer: Date Photographed:	East-West Center Complex Honolulu Honolulu David Franzen June 12, 2009	State: HI	

Description of Photograph(s) and number: Jefferson Hall; East-West Road entrance to Jefferson

Hall 5 of 41



Honolulu, HI County and State

East-West Center Name of Property Honolulu, HI County and State

City or Vicinity:HonoluluCounty:HonoluluState: HIPhotographer:David FranzenDate Photographed:June 12, 2009	Photographer:	David Franzen	State: HI
--	---------------	---------------	-----------

Description of Photograph(s) and number: Jefferson Hall; View down front arcade of

support arches. 6 of 41.



East-West Center

Name of Property

Honolulu, HI County and State

Name of Property:	East-West Center Complex	
City or Vicinity:	Honolulu	
County:	Honolulu	State: HI
Photographer:	David Franzen	
Date Photographed:	June 12, 2009	

Description of Photograph(s) and number: Jefferson Hall; Oblique view of

front elevation. 7 of 41.




East-West Center Name of Property

Honolulu, HI County and State

Name of Property: East-West Center Complex Honolulu City or Vicinity: County: Honolulu State: HI David Franzen Photographer: June 12, 2009 Date Photographed:

Description of Photograph(s) and number: Jefferson Hall; Back panorama of Jefferson Hall from

Japanese Garden. 8 of 41.



East-West Center

Name of Property

Honolulu, HI County and State

Description of Photograph(s) and number: Jefferson Hall; Oblique view of

rear elevation. 9 of 41.



East-West Center Name of Property		
Name of Property: City or Vicinity: County: Photographer: Date Photographed:	East-West Center Complex Honolulu Honolulu David Franzen June 12, 2009	State: HI

Honolulu, HI County and State

Description of Photograph(s) and number: Jefferson Hall; View of portions of Japanese Garden and Jefferson Hall from northern hillside.

10 of 41.



East-West Center
Name of Property

Honolulu, HI County and State

Name of Property:East-West Center ComplexCity or Vicinity:HonoluluCounty:HonoluluPhotographer:David FranzenDate Photographed:June 12, 2009

Description of Photograph(s) and number: Jefferson Hall; View of portion of Jefferson Hall showing detail of garden level arch form.

Japanese Garden in foreground.

11 of 41.




East-West Center Name of Property Honolulu, HI County and State

Name of Property:East-West Center ComplexCity or Vicinity:HonoluluCounty:HonoluluPhotographer:David FranzenDate Photographed:June 12, 2009

Description of Photograph(s) and number: Jefferson Hall; Japanese Garden, showing stream with

Japanese carp. 12 of 41.



East-West Center Name of Property

Honolulu, HI County and State

Name of Property: East-West Center Complex Honolulu City or Vicinity: County: Honolulu State: HI David Franzen Photographer: June 12, 2009 Date Photographed:

Description of Photograph(s) and number: Jefferson Hall; Interior view of ground floor of

Keoni Auditorium. 13 of 41



East-West Center Name of Property

Honolulu, HI County and State

Name of Property: East-West Center Complex City or Vicinity: Honolulu County: Honolulu Photographer: David Franzen June 12, 2009 Date Photographed:

State: HI

Description of Photograph(s) and number: Jefferson Hall; Interior view of 2nd floor hallway leading to offices and conference rooms.

14 of 41.



East-West Center Name of Property Honolulu, HI County and State

Name of Property:East-West Center ComplexCity or Vicinity:HonoluluCounty:HonoluluPhotographer:David FranzenDate Photographed:June 12, 2009

Description of Photograph(s) and number: Jefferson Hall; View of Affandi fresco at south end

of building. 15 of 41




East-West Center Name of Property

Honolulu, HI County and State

Name of Property: East-West Center Complex Honolulu City or Vicinity: County: Honolulu State: HI David Franzen Photographer: June 12, 2009 Date Photographed:

Description of Photograph(s) and number: Jefferson Hall; View of Charlot fresco at north end

of building. 16 of 41



East-West Center Name of Property

Name of Property:	East-West Center Complex	
City or Vicinity:	Honolulu	
County:	Honolulu	State: HI
Photographer:	David Franzen	
Date Photographed:	June 12, 2009	

Honolulu, HI County and State

Description of Photograph(s) and number: Hale Manoa; Looking

north. 17 of 41.



East-West Center

Name of Property

Honolulu, HI County and State

Name of Property:	East-West Center Complex	
City or Vicinity:	Honolulu	
County:	Honolulu	State: HI
Photographer:	David Franzen	
Date Photographed:	June 12, 2009	

Description of Photograph(s) and number: Hale Manoa; Looking from

Kennedy Theatre. 18 of 41



> Honolulu, HI County and State

	Name of Property:	East-West Center Complex
City or Vicinity:	Honolulu	
County:	Honolulu	State: HI
Photographer:	David Franzen	
Date Photographed:	June 12, 2009	

Description of Photograph(s) and number: Hale Manoa; Looking through landscaped area between Jefferson Hall and Hale Manoa.

19 of 41

East-West Center Name of Property



East-West Center Name of Property

Honolulu, HI County and State

East-West Center Complex Name of Property: Honolulu City or Vicinity: County: Honolulu Photographer: David Franzen June 12, 2009 Date Photographed:

State: HI

Description of Photograph(s) and number: Hale Manoa; Ground level and first 3 stories of Hale Manoa showing center living room floor

(open air) sandwiched between upper and lower bedroom floors.

20 of 41



East-West Center	
Name of Property Name of Property:	East-West Center Con
City or Vicinity:	Honolulu

Honolulu, HI County and State

mplex County: Honolulu State: HI David Franzen Photographer: June 12, 2009 Date Photographed:

Description of Photograph(s) and number: Hale Manoa; Interior view of Hale Manoa bedroom floor,

typical hallway. 21 of 41.



East-West Center Name of Property

Honolulu, HI County and State

East-West Center Complex Name of Property: Honolulu City or Vicinity: County: Honolulu David Franzen Photographer: June 12, 2009 Date Photographed:

State: HI

Description of Photograph(s) and number: Hale Manoa; "Living room" level (community floors) taken from exterior hallway.

22 of 41



East-West Center

Name of Property

Honolulu, HI County and State

Name of Property: East-West Center Complex Honolulu City or Vicinity: County: Honolulu State: HI David Franzen Photographer: June 12, 2009 Date Photographed:

Description of Photograph(s) and number: Hale Manoa; Communal kitchen on one of the "community"

floors. 23 of 41.



East-West Center

Name of Property

Honolulu, HI County and State

East-West Center Complex Name of Property: Honolulu City or Vicinity: State: HI County: Honolulu David Franzen Photographer: June 12, 2009 Date Photographed:

Description of Photograph(s) and number: Hale Manoa; Living room space on one of the "community"

floors. 24 of 41



East-West Center Name of Property

<u>Honolulu, H</u>I County and State

Name of Property: East-West Center Complex City or Vicinity: Honolulu County: Honolulu Photographer: David Franzen June 12, 2009 Date Photographed:

State: HI

Description of Photograph(s) and number: Hale Manoa; 6th floor "community level bay being used as area for refrigerator and storage. Door at right opens to stair leading to individual dorm rooms.

25 of 41



East-West Center

Name of Property

Honolulu, HI County and State

Name of Property:	East-West Center Complex	
City or Vicinity:	Honolulu	
County:	Honolulu	State: HI
Photographer:	David Franzen	
Date Photographed:	June 12, 2009	

Description of Photograph(s) and number: Hale Manoa; Interior view of typical

dorm room. 26 of 41



East-West Center

Name of Property

Honolulu, HI County and State

Name of Property: East-West Center Complex Honolulu City or Vicinity: County: Honolulu State: HI David Franzen Photographer: June 12, 2009 Date Photographed:

Description of Photograph(s) and number: Japanese Garden; View looking north with Jefferson Hall


at left. 27 of 41.



East-West Center Name of Property			Ha Co
Name of Property: City or Vicinity: County: Photographer: Date Photographed:	East-West Center Complex Honolulu Honolulu David Franzen June 12, 2009	State: HI	

Description of Photograph(s) and number: Japanese Garden; Garden with Hale Manoa and Jefferson

Hall behind. 28 of 41




Honolulu, HI County and State

East-West Center Name of Property		
Name of Property: City or Vicinity: County: Photographer: Date Photographed:	East-West Center Complex Honolulu Honolulu David Franzen June 12, 2009	State: HI

Description of Photograph(s) and number: Japanese Garden; Garden and stream looking north

toward teahouse. 29 of 41.



Honolulu, HI County and State

East-West Center

Name of Property

Honolulu, HI County and State

Name of Property: East-West Center Complex Honolulu City or Vicinity: County: Honolulu State: HI David Franzen Photographer: June 12, 2009 Date Photographed:

Description of Photograph(s) and number: Japanese Garden; View looking south with Jefferson Hall at right.

30 of 41



East-West Center

Name of Property

Honolulu, HI County and State

Name of Property:East-West Center ComplexCity or Vicinity:HonoluluCounty:HonoluluPhotographer:David FranzenDate Photographed:June 12, 2009	State: HI
--	-----------

Description of Photograph(s) and number: Royal Thai Sala; North of main building

complex. 31 of 41




East-West Center Name of Property Honolulu, HI County and State

Name of Property:	East-West Center Complex	
City or Vicinity:	Honolulu	
County:	Honolulu	State: HI
Photographer:	David Franzen	
Date Photographed:	June 12, 2009	

Description of Photograph(s) and number: Royal Thai Sala; Oblique

view. 32 of 41




East-West Center Name of Property Honolulu, HI County and State

Name of Property:	East-West Center Complex	
City or Vicinity:	Honolulu	
County:	Honolulu	State: HI
Photographer:	David Franzen	
Date Photographed:	June 12, 2009	

Description of Photograph(s) and number: Royal Thai Sala;

Front elevation. 33 of 41



East-West Center

Name of Property

Honolulu, HI County and State

Name of Property:	East-West Center Complex	
City or Vicinity:	Honolulu	
County:	Honolulu	State: HI
Photographer:	David Franzen	
Date Photographed:	June 12, 2009	

Description of Photograph(s) and number: Kennedy Theatre; Front Elevation

Oblique View. 34 of 41.



East-West Center Name of Property Honolulu, HI County and State

Name of Property:	East-West Center Complex	
City or Vicinity:	Honolulu	
County:	Honolulu	State: HI
Photographer:	UH Teahouse short video	
Date Photographed:	n/a	

Description of Photograph(s) and number: Japanese Teahouse in Japanese Garden. 35 of 41




East-West Center Name of Property Honolulu, HI County and State

Name of Property:East-West Center ComplexCity or Vicinity:HonoluluCounty:HonoluluPhotographer:UH Teahouse short videoDate Photographed:n/a

Description of Photograph(s) and number: Japanese Teahouse view of shoji screens and teahouse from garden.

36 of 41.



East-West Center Name of Property Honolulu, HI County and State

Name of Property:East-West Center ComplexCity or Vicinity:HonoluluCounty:HonoluluPhotographer:UH Teahouse short videoDate Photographed:n/a

Description of Photograph(s) and number: Japanese Teahouse shoji screen and interior from garden.

37 of 41



East-West Center Name of Property Honolulu, HI County and State

Name of Property:East-West Center ComplexCity or Vicinity:HonoluluCounty:HonoluluState: HIPhotographer:UH Teahouse short videoDate Photographed:n/a

Description of Photograph(s) and number: Japanese Teahouse roof maintenance, view from sidewalk.

38 of 41



East-West Center Name of Property

Honolulu, HI County and State

Name of Property: East-West Center Complex City or Vicinity: Honolulu County: Honolulu UH Teahouse short video Photographer: n/a Date Photographed:

State: HI

Description of Photograph(s) and number: Japanese Teahouse roof view from upper walkway of Japanese

garden. 39 of 41



East-West Center Name of Property Honolulu, HI County and State

Name of Property:East-West Center ComplexCity or Vicinity:HonoluluCounty:HonoluluPhotographer:UH Teahouse short videoDate Photographed:n/a

Description of Photograph(s) and number: Japanese Teahouse ceremony with Tea Master

40 of 41



East-West Center Name of Property

Name of Property:	East-West Center Complex	
City or Vicinity:	Honolulu	
County:	Honolulu	State: HI
Photographer:	UH Teahouse short video	
Date Photographed:	n/a	

Description of Photograph(s) and number: Japanese Teahouse front

elevation from Japanese Garden . 41 of 41.

Honolulu, HI County and State

