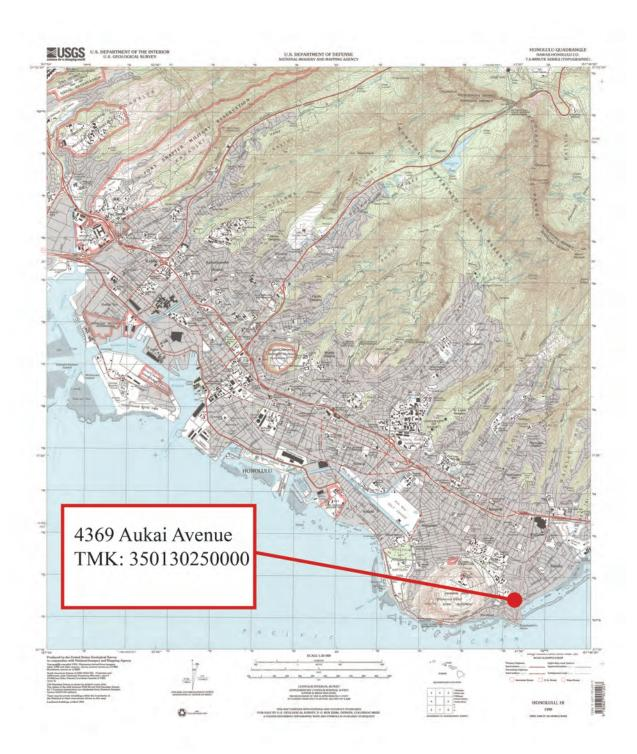
Additional Information		
Figure #	Name	Description
1	USGS Map	USGS Map of Honolulu, showing location of property
2	Plat Map	2016 Plat Map Showing Property Boundary and Location
3	Bing Map	Bing map showing boundaries and surrounding area of property
4	Floor Plan	First Floor Plan
5	Historic Document	Tax Maps Branch History Sheet
6	Historic Document	Tax Maps Branch History Sheet
7	Newspaper Article	Newspaper Article from 1958 with Residence Images

Figure 1: USGS Map of Honolulu, showing location of property



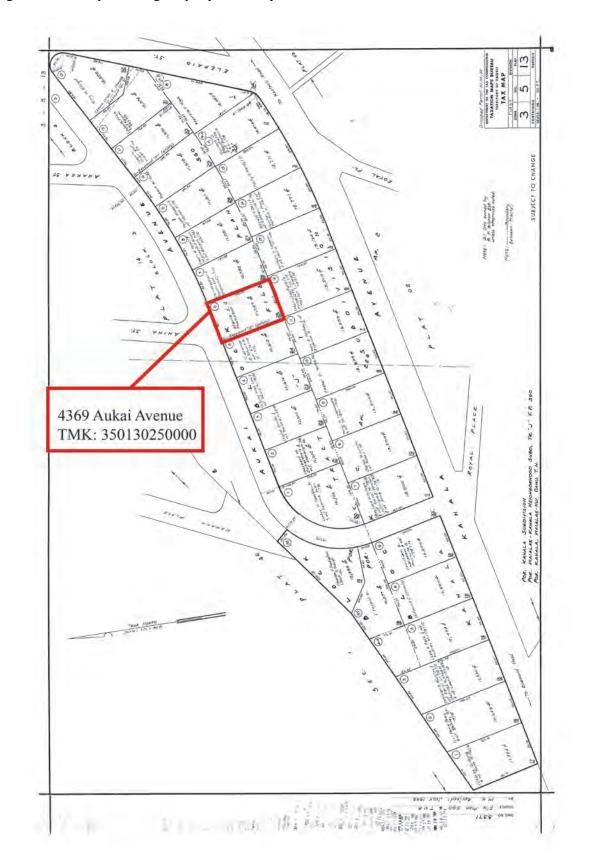



Figure 2: Plat Map Showing Property Boundary and Location

<u>Richard & Maris Gray</u> Residence Name of Property Honolulu, HI County & State

Figure 3: Bing Map of property

Bing Maps 4369 Aukai Avenue 21.260923, -157.791443



<u>Richard & Maris Gray</u> Residence Name of Property Figure 4: Floor plan

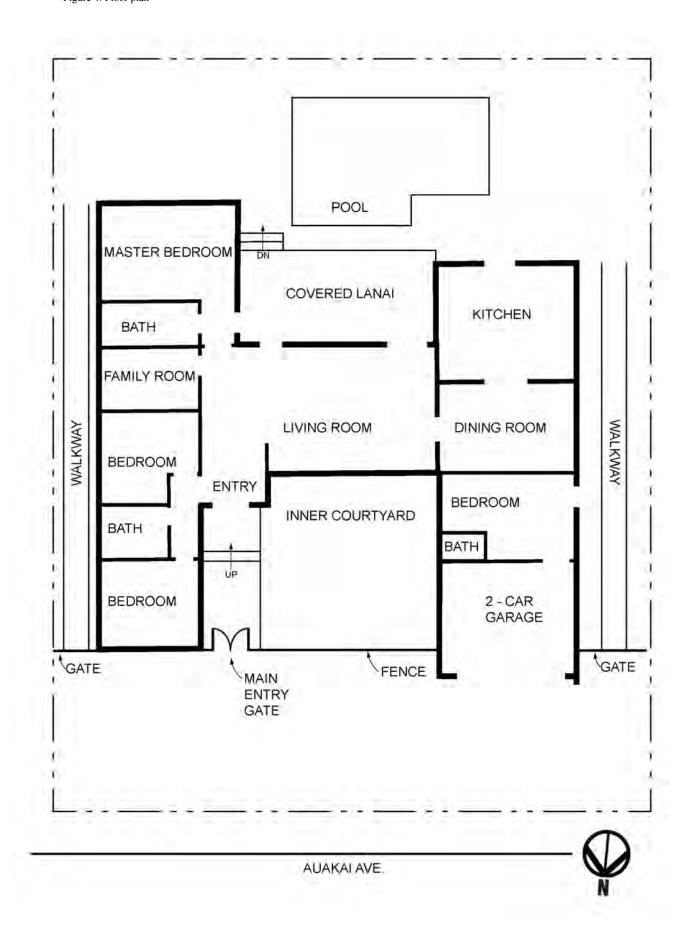


Figure 5: Historic Document

Name of Property: Richard & Maris Gray

Residence

City or Vicinity: Honolulu

Photographer: N/A

Date Photographed: N/A

Description of Photograph: Property Card

Source: City & County Tax office, Honolulu

-	RCE: IN/p1 OATE10/16/56 DEED. ETC.; DATE	* FP 560 TMB NO.	1956 3 5 13 25
	NO GRANTOR ETC	AREA OF PARCEL	GRANTEE. ETC
1.5	1. TMB M-506'56, 4 (5513-16 etc) H5/pl 10/16/5 R/3: Fr: 3513-18 New Lot 6 2 TMB 5776 '57 JLS/DW 2/27/58	6 11,027 ∯	B P Bishop Estate B P Bishop Estate
	L: Bk 3314 P 183 12/1/56 Subj/R-W Rent \$440. per yr. for 1st 25 yrs. 3 JTMB 3682'62 WD/sy 6/13/62	11,027 ø	To: (Richard H. Gray & wf Maris C. Gray T/E)le
IIVA .	A/L: Richard H Grey and Bk 4272 p 298 Cons-\$10 4/27/62 5/14/62 Subj/R-W No des 4 p: Frank E Midkiff etal, Trustees	, 11,027 \$ do	B P Bishop Estate To:(Marie S G Thompson)(M) Le To: Marie S G Thompson (m)
TAX COMISSIONE HAWA	Bk 14806 p 303 SCT\$33.90 6/10/80 6/24/80 F/D: Owner; (Le - out)	-	· · · · · · · · · · · · · · · · · · ·
ITORY TION	5 Cancel/Surr Le: Marie S G Thompson Bk 14806 p 307 6/18/80 6/24/80 KEYED ONLY	do	do
TERR	6 D: Marie Sara Garvey Thompson Bk 21433 . P 692 SCT\$0 12/7/87 12/16/87	do	To: Marie Sara Thompson Trustee
	· · · · · · · · · · · · · · · · · · ·	· · · · · · · · · · · · · · · · · · ·	
0		· • · · · · · · · · · · · · · · · · · ·	
			1
1	· ·	NOTE LAST ARE	A & GRANTEE FINAL DATA AS SHOWN ON TAX MAPS

Figure 6: Historic Document

Name of Property: Richard & Maris Gray

Residence

City or Vicinity: Honolulu

Photographer: N/A

Date Photographed: N/A

Description of Photograph: Property Card

Source: City & County Tax office, Honolulu

	SOUR	CE: LOC & TITLE:		DIV.
•	ау. () Еу	DATE 11/20/500EED. ETC. DATE ROUTE SLIP	THE 70	79 1950 3 5 13 25
i	NO 11 21	R/S: Dropped into 3513-24, (2)	AREA OF PARCEL 1.38 a.c none	GRANTEE) ETC
C			· · · · · · · · · · · · · · · · · · ·	
TERRITORY OF HAWAI				· · · · · · · · · · · · · · · · · · ·
			-4. -1. 	
0			· · · · · · · · · · · · · · · · · · ·	
1			1 1 1	
6.11.	1	-	NOTE: LAST ARE	A & GRANTEE FINAL DATA AS SHOWN ON TAX MAP

Figure 7: Historic Newspaper with Photos of Residence

Name of Property: Richard & Maris Gray Residence

City or Vicinity: Honolulu

Photographer: N/A

Date Photographed: N/A

Description of Photograph: Newspaper Article from 1958

Source: City & County Tax office, Honolulu Hawaii



Photographs:

Photo #	Name	Description
1 of 12	Property Exterior	View of Residence from Aukai Ave side, looking SE
2 of 12	Property Exterior	View of Residence from Aukai Ave side, looking S
3 of 12	Property Exterior	View of entry from interior courtyard, looking E
4 of 12	Property Exterior	View of house from interior courtyard, looking S
5 of 12	Property Exterior	View of gate from interior courtyard, looking N
6 of 12	Property Exterior	View of lanai from rear yard, looking NW
7 of 12	Property Interior	View of living room, looking NE
8 of 12	Property Interior	View of living room, looking W
9 of 12	Property Interior	View of Dining room, looking SW
10 of 12	Property Interior	View of entry and bedroom wing, facing W
11 of 12	Property Interior	View of master bedroom, facing SW
12 of 12	Property Interior	View of front bedroom into hallway, facing NW

<u>Richard & Maris Gray</u> Residence Name of Property

Photo Key: Setting and Property

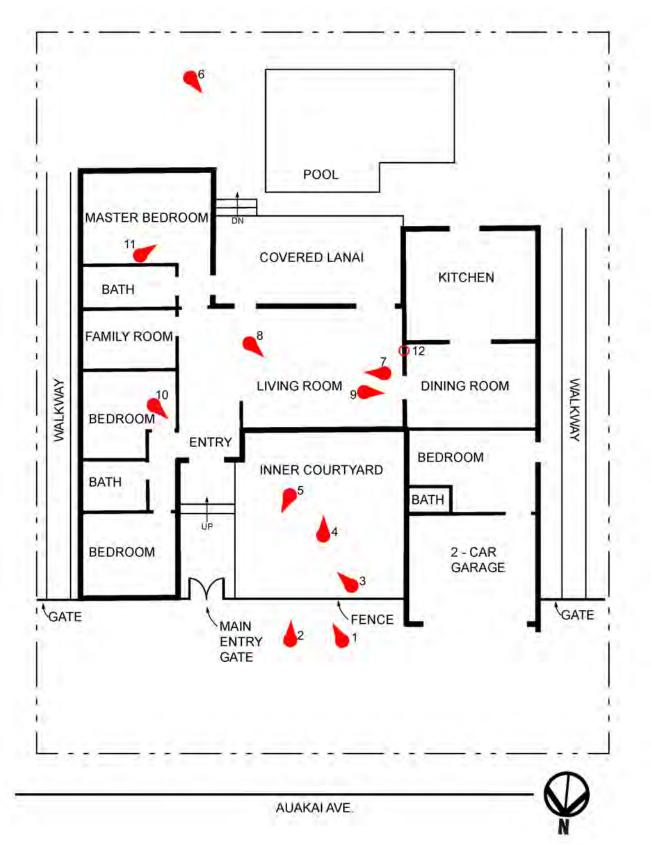


Photo: 1 of 12

Name of Property	Richard & Maris Gray Residence
City or Vicinity	Honolulu
Photographer	Natalie Besl
Date Photographed	October 2018
Description	View of Residence main façade
Camera Facing	SE



Photo: 2 of 12

Name of Property	Richard & Maris Gray Residence
City or Vicinity	Honolulu
Photographer	Natalie Besl
Date Photographed	October 2018
Description	View of Residence main façade
Camera Facing	S



Photo: 3 of 12

Name of Property	Richard & Maris Gray Residence
City or Vicinity	Honolulu
Photographer	Natalie Besl
Date Photographed	October 2018
Description	View of entry from courtyard
Camera Facing	SE



Photo: 4 of 12

Name of Property City or Vicinity Photographer Date Photographed Description Camera Facing Richard & Maris Gray Residence Honolulu Natalie Besl October 2018 View of Residence from courtyard S



Photo: 5 of 12

Name of Property City or Vicinity Photographer Date Photographed Description Camera Facing

Richard & Maris Gray Residence Honolulu Natalie Besl September 2018 View of Residence main façade NW



Honolulu, HI County & State

Photo: 6 of 12

Name of Property City or Vicinity Photographer Date Photographed Description Camera Facing Richard & Maris Gray Residence Honolulu Natalie Besl September 2018 View of Residence and lanai from rear yard NW



Photo: 7 of 12 Name of Property City or Vicinity Photographer Date Photographed Description Camera Facing

Richard & Maris Gray Residence Honolulu Natalie Besl September 2018 View of main entry hall from living room NE




Photo: 8 of 12 Name of Property City or Vicinity Photographer Date Photographed Description Camera Facing

Richard & Maris Gray Residence Honolulu Natalie Besl September 2018 View offliving room



Photo: 9 of 12 Name of Property City or Vicinity Photographer Date Photographed Description Camera Facing

Richard & Maris Gray Residence Honolulu Natalie Besl September 2018 View of Dining rgwm



Photo: 10 of 12

Name of Property City or Vicinity Photographer Date Photographed Description Camera Facing Richard & Maris Gray Residence Honolulu Natalie Besl September 2018 View of Entry way and bedroom wing W




Photo: 11 of 12

Name of Property	Richard & Maris Gray Residence
City or Vicinity	Honolulu
Photographer	Natalie Besl
Date Photographed	September 2018
Description	View of windows and lanai from master bedroom
Camera Facing	SW




Photo: 12 of 12

Name of Property	Richard & Maris Gray Residence
City or Vicinity	Honolulu
Photographer	Natalie Besl
Date Photographed	September 2018
Description	View of original sliding door tracks in dining/living room
Camera Facing	N/A

