National Register of Historic Places Registration Form

This form is for use in nominating or requesting determinations for individual properties and districts. See instructions in National Register Bulletin, *How to Complete the National Register of Historic Places Registration Form.* If any item does not apply to the property being documented, enter "N/A" for "not applicable." For functions, architectural classification, materials, and areas of significance, enter only categories and subcategories from the instructions.

In my opinion, the property meets does Signature of commenting official:	not meet the National Register criteria. Date
In my opinion, the property meets does	not meet the National Register criteria.
State or Federal agency/bureau or Tribal Gov	vernment
Signature of certifying official/Title:	Date
<u>X</u> A <u>B</u> <u>X</u> C <u>D</u>	
In my opinion, the property meets does not recommend that this property be considered significally level(s) of significance: nationalstatewideX_l Applicable National Register Criteria:	eant at the following
I hereby certify that this nomination request the documentation standards for registering propertions and meets the procedural and professional results.	les in the National Register of Historic quirements set forth in 36 CFR Part 60.
3. State/Federal Agency Certification As the designated authority under the National History	oric Preservation Act, as amended,
2. Location Street & number:3073 La Pietra Circle City or town:Honolulu	County: <u>Honolulu</u>
Name of related multiple property listing: La Pietra Townhouse (Enter "N/A" if property is not part of a multiple pro-	
Historic name: Philip Jr. and Karen Spalding Ro Other names/site number: <u>La Pietra Condominium</u>	

Philip Jr. and Karen Spalding Name of Property	Residence	Honolulu Hawaii County and State
4. National Park Ser	vice Certification	
I hereby certify that thi		
entered in the Natio		
	for the National Register	
_	tible for the National Register	
removed from the l	_	
	vational Register	
otner (explain.)		
Signature of the Ke	eeper	Date of Action
5. Classification		
Ownership of Proper	ty	
(Check as many boxes Private: Public – Local Public – State Public – Federal	as apply.)	
Category of Property (Check only one box.)		
Building(s)	X	
District		
Site		
Structure		
Object		

ilip Jr. and Karen Spalding Residence	Honolulu Hawaii
ne of Property	County and State
Number of Resources within Proper	
(Do not include previously listed resou	
Contributing	Noncontributing
1	buildings
	sites
	structures
	objects
1	Total
(Enter categories from instructions.)	
Current Functions	
(Enter categories from instructions.)	
Domestic/Multiple Dwelling	

nilip Jr. and Karen Spalding Residence	Honolulu	Hawaii
ame of Property		County and State
7. Description		
Architectural Classification		
(Enter categories from instructions.)		
Modern		
Regional Hawaii		
Materials: (enter categories from instructions.)		
Principal exterior materials of the property: <u>lav</u>	<u>a rock walls, horizontal l</u>	ap wood walls,
noured concrete foundation		

Narrative Description

(Describe the historic and current physical appearance and condition of the property. Describe contributing and noncontributing resources if applicable. Begin with **a summary paragraph** that briefly describes the general characteristics of the property, such as its location, type, style, method of construction, setting, size, and significant features. Indicate whether the property has historic integrity.)

Summary Paragraph

The Philip Jr. and Karen Spalding residence is situated in the La Pietra Townhouse complex, a quiet residential neighborhood on the western base of Diamond Head, between La Pietra School for Girls and Kapiolani Park. It faces east and sits just off the third curve of La Pietra Circle down a short lane. It stands on a flat parcel with its front yard flowing out to the street, and is the right half of a two-story, modern Hawaii style duplex which has lava rock walls on the first story and horizontal lap siding on the second. The unit is recessed slightly from its neighboring unit. It has a low pitched, Euroshield shingled, hip on hip roof with overhanging eaves and exposed rafter tails. The building sits on a poured in place reinforced concrete foundation and a two car carport adjoins the unit on its right (north) side. The three bedroom, two and a half bath townhouse has 2,228 square feet under roof, and is in excellent condition. It retains its historic integrity of location, setting, design, materials, craftsmanship, feelings and associations.

Philip Jr. and Karen Spalding Residence	Honolulu	Hawaii	
Name of Property		County and State	

Narrative Description

The Spalding residence is located just beyond the third curve on La Pietra Circle with its unlandscaped front yard out to the street. A mature coconut tree (*Cocos nucifera*) stands at the southeast corner of the relatively shallow front yard. A curving sidewalk with new pavers runs from the west side driveway to the front entry.

The balanced, asymmetric façade of the unit is two bays wide with three projecting, 8' high lava rock walls demarcating the bays, with a wall extending out from each corner of the unit and another from the middle. The right bay has at the ground level a pair of sliding doors flanked by single pane fixed windows. A balcony with a 42" high wrought iron railing runs across the façade above the first story windows and doors. It is accessed on the right side by a pair of sliding doors with fixed windows to either side.

The left bay contains the left-of-center entry as well as a pair of single pane sliding windows at ground level and a pair of sliding doors on the second story. The entry is framed by the center projecting wall on its right side and a lava rock pilaster on the left. The windows, like all windows and exterior sliding doors in the townhouse complex, are bronze anodized aluminum, and if not original, replaced the originals in-kind. The entry lanai's floor has new pavers similar to the walkway.

A set of historic wood double doors with recessed panels provides entry to the unit. The door opens on a foyer with a porcelain tile floor, which extends to the left (south) of the foyer and is used in a front to rear running hall with a downstairs bedroom and a half bath to either side. The door in the hall's north wall opens on a half bath, which has been restored by the current owners in a modern manner after a previous owner had converted it into a stairwell for stairs to the second story. The half bath is an "island" around which flow the hallway, living room and dining area. In the island's west wall a wet bar, remodeled by a previous owner, is located.

The downstairs bedroom is entered through a pair of pocket doors. The closet is in the room's west wall and is behind a pair of mirrored, sliding doors. In the east wall a pair of single pane sliding windows provides light and ventilation. In the room's west wall a non-historic door opens on the bathroom, which has been remodeled.

The 8' high opening on the foyer's north side flows into the living room. The living room has a two story, 17' 2" high ceiling. In the front wall, a pair of 8' high, single pane sliding doors, which are flanked on either side by a fixed single pane window, open on the front yard. The rear, west, wall of the living room also features a pair of 8' high, single pane, sliding doors flanked by single pane fixed windows on either side. These were replaced by the current owner to reflect the original design after the previous owner had replaced them with narrower doors and a solid wall. The rear doors and windows of the living room are surmounted by four, single pane fixed windows, which lead out to a rear patio.

Philip Jr	. and	Karen	Spalding	Residence

Name of Property

Honolulu Hawaii

County and State

At the east end of the living room is a mezzanine which is used as an office. Its sliding doors and windows in the east wall also were replaced following the design of the original as the previous owners had made the entire wall solid.

A 16" x 19" lava rock column marks the south terminus of the living room's rear wall, and to its southeast is the dining area and kitchen. The dining area has a 7'- 11" high ceiling. The kitchen runs along the south wall and has been remodeled. The lava rock north wall of the dining area has a pair of 8' high single pane sliding doors, and the west wall has a similar pair of sliding doors flanked by single pane fixed windows. Both of these sets of sliding doors open on the patio. Both the lava rock column and lava rock wall have been restored by the current owner in accordance with the original design, after the previous owner had removed them and installed sheet rock in their stead.

The patio runs across the rear of the unit and has new pavers. A metal railing runs along the patio's west side, which overlooks Kapiolani Park, with a mature pua be still (*Thevetia peruviana*) and bougainvillea (*Bougainvillea sp*) just beyond the railing. The north and south sides of the patio are defined by plastered lava rock walls. A metal gate in the south wall allows access to the air conditioning equipment, while a planter box runs across the north wall. The planter box has a low plastered lava rock retaining wall and contains three Manila palms (*Adonidia merrillii*) with Song of India (*Dracaena reflexa*) below. To the east of the planter box a metal gate mimetically perpetuating a wood slat construction, opens on the carport. The gate is incorporated in a vertical wood slat fence that runs across the rear of the carport. The carport has a lava rock north and south wall and a flat roof.

. .

On the interior, in front of the wet bar the stair has been reconstructed by the current owner in its original configuration, although with more modern materials. The floating treads are of wood and the railing has a glass panels rather than a balustrade, with a wood handrail only along its inner side. The stair accesses the second floor and its two bedrooms, office and one bath. The dogleg stair has twelve steps ascending to a landing from which three steps complete the journey to the second floor. The stair opens on a front-to-rear running hall which overlooks the living room on its south side. The hall's glass paneling is the same as that of the stair. Its floor is laminated, which is the case for the entire second floor, except the bathroom which has a porcelain tile floor.

The hall at its east end terminates with a T-junction with a lateral running hall. To the south the lateral running hall flows into the office mezzanine space. This features a pair of sliding doors in its east wall with single pane fixed windows to either side, which open on the front balcony. The 52" wide balcony has a wood slat floor and a 44" high metal railing. The front wall of the unit jogs out in the center of the balcony to accommodate an interior walk-in closet.

To the north the lateral running hall flows into a bedroom/sitting room, which has in its east wall a pair of 7' high, single pane sliding doors, which open on the front balcony. A built-in vanity with a mirrored wall behind it, is on the south wall of this room, and is adjoined by a projecting closet with a mirrored door which holds the stacked washer/dryer. A pair of double doors in the

Honolulu

Hawaii
County and State

Name of Property

north wall open on a walk-in closet. A pocket door in the west wall of the space opens on the bathroom.

The bathroom is completely modern and includes a frosted glass walled toilet in its southeast corner and a glass framed, walk-in shower in its southwest corner. In between there is a tub, and a pair of sinks with their counter is along the north wall. A pocket door in the west wall of the bathroom opens on the rear, master bedroom.

The master bedroom may be accessed from the bathroom or a set of double doors at the west terminus of the main, east-west hall. The bedroom has in its west wall a pair of 7' high sliding doors flanked by single pane fixed windows, which access a balcony, which is similar in design to the front balcony and runs the length of the bedroom. A closet, with four, mirrored, sliding doors runs the length of the rear bedroom's north wall.

The Philip Jr. and Karen Spalding residence retains its historic integrity. Alterations include new interior doors, the refinishing of the first and second floor ceilings and floors, the remodeling of the kitchen and bathrooms, and the consolidation of the upstairs two bathrooms into one. These alterations are typical interior modifications found in a number of the units in the La Pietra townhouse complex and do not compromise the historic character of the units within the complex. The original spatial configuration and the indoor/outdoor relationships of the unit remain intact and readily recognizable as do the exterior massing, sliding doors, windows, and appearance. Through the new owners' efforts the stair has been restored to its original location, the downstairs powder room has been resurrected, the dining room's lava rock elements restored, and the living room's front and rear windows brought back to their original design.

hilip Jr. a ame of Pro		aren Spalding Residence	Honolulu	Hawaii County and State
8. S	taten	nent of Significance		-
	"x"	e National Register Criteria in one or more boxes for the criteria qualify	ving the property for N	ational Register
X	A.	Property is associated with events that have broad patterns of our history.	ve made a significant c	ontribution to tl
	В.	Property is associated with the lives of per	rsons significant in our	· past.
X	C.	Property embodies the distinctive character construction or represents the work of a mor represents a significant and distinguished individual distinction.	aster, or possesses hig	h artistic values
	D.	Property has yielded, or is likely to yield, history.	information important	in prehistory o
	x "x"	onsiderations in all the boxes that apply.) Owned by a religious institution or used for	or religious purposes	
	В.	Removed from its original location		
	C.	A birthplace or grave		
	D.	A cemetery		
	E.	A reconstructed building, object, or structu	ure	
	F.	A commemorative property		
	G.	Less than 50 years old or achieving significant	icance within the past	50 years
(Ente Ar	er cate	Significance egories from instructions.) cture unity Planning and Development		
		Preservation		

Philip Jr. and Karen Spalding Residence

Period of Significanc 1967-1971	
Significant Dates	_
Significant Person (Complete only if Crit	eerion B is marked above.)
Cultural AffiliationN/A	_

Statement of Significance Summary Paragraph (Provide a summary paragraph that includes level of significance, applicable criteria, justification for the period of significance, and any applicable criteria considerations.)

Honolulu

Hawaii

County and State

The Philip Jr. and Karen Spalding residence is significant on the local level under criterion C, as a good example of a luxury townhouse unit built in Honolulu during the late 1960s in a modern Hawaii style. The unit includes a number of distinctive features and is typical of its period in its design, materials, workmanship and methods of construction. The townhouse is also significant at the local level under criterion A for its associations with the development of townhouse complexes in Hawaii and its associations with the historic preservation movement.

The 1967-1971 period of significance was chosen in accordance with the instructions on how to complete a national register nomination form provided in National Register Bulletin 16A: "For architecturally significant properties, the period of significance is the date of construction" As noted above, under significant dates, 1971 is the date of construction. The bulletin further states, "For properties associated with historic trends, such as commercial development, the period of significance is the span of time when the property actively contributed to the trend."

Philip Jr. and Karen Spalding Residence	Honolulu Hawaii
Name of Property	County and State

As is noted above under, "significant dates", 1971 is the year of construction, and 1967-1970 are the years in which historic preservation concerns were raised and resolved.

Narrative Statement of Significance (Provide at least **one** paragraph for each area of significance.)

The Spalding residence's architectural significance, as well as its associations with townhouse development in Hawaii and historic preservation in Hawaii, are explained in the La Pietra Townhouse multiple property nomination.

Initially unit 28 was sold to Mark and Geraldine Watase in 1971. They purchased it as an investment and in the following year, 1972 sold it to the newly wed Philip Jr. and Karen Spalding, who, when not on Molokai, used it as their Honolulu residence. At the time the Spaldings purchased unit 28, Mr. Spalding (1919-1989) had recently resigned as president of Hawaiian Western Steel Ltd. in order to become the president of Molokai Ranch, which the Spalding family owned. He served as president from 1971-1988, and during his tenure oversaw the development of Kaluakoi Resort on Molokai and established on Molokai the first Nature Conservancy preserves in Hawaii.

United States Department of the Interior
National Park Service / National Register of Historic Places Registration Form
NPS Form 10-900
OMB No. 1024-0018
Phillip Jr. and Karen Spalding Residence
Honolulu
Name of Property

Hawaii	
County and State	

9. Major Bibliographical References	
Bibliography (Cite the books, articles, and other sources used in	preparing this form.)
City and County Tax Office records.	
original plans for La Pietra townhouse	
Hawaii State Bureau of Conveyances, book, page and book page	ge
Building permits associated with TMK 3-1-029:0330026	
Previous documentation on file (NPS):	
preliminary determination of individual listing (36 CFR 67) previously listed in the National Register previously determined eligible by the National Register designated a National Historic Landmark recorded by Historic American Buildings Survey # recorded by Historic American Engineering Record # recorded by Historic American Landscape Survey #	<u> </u>
Primary location of additional data:	
X State Historic Preservation Office	
Other State agency	
Federal agency Local government	
University	
Oniversity	
Other	

United States Department of the Interior
National Park Service / National Register of Historic Places Registration Form
NPS Form 10-900
OMB No. 1024-0018
Philip Jr. and Karen Spalding Residence
Name of Property
Honolulu

Hawaii	
County and State	

10. Geographical Data						
Acreage of Property <u>les</u>	s than one acre					
Use either the UTM system or latitude/longitude coordinates						
Latitude/Longitude Coordinates Datum if other than WGS84: BING https://www.bing.com/maps/?cp=21.261063%7E-157.816981&lvl=16.9 (enter coordinates to 6 decimal places) Latitude: 21.261062 Longitude: 157.816985						
Or UTM References Datum (indicated on USGS n	nap):					
NAD 1927 or	NAD 1983					
1. Zone:	Easting:	Northing:				
2. Zone:	Easting:	Northing:				
3. Zone:	Easting:	Northing:				
4. Zone:	Easting:	Northing:				

Verbal Boundary Description (Describe the boundaries of the property.)

The property being nominated includes all the property owned by the John and LaVonne Vashon in 2024 as described by Tax Map Key: 3-1-029:0330028

Boundary Justification (Explain why the boundaries were selected.)

This is the parcel of land associated with this building since its construction.

United States Department of the Interior
National Park Service / National Register of Historic Places Registration Form
NPS Form 10-900

OMB No. 1024-0018
Philip Jr. and Karen Spalding Residence

Honolulu
Name of Property

Hawaii	
County and State	

11. Form Prepared By						
name/title: organization: street & number	self	Valsaladi Dla			<u> </u>	
		state:		zip code: 96744		
e-mail				<u> </u>		
telephone: <u>(808</u>	8)-542-6230					
date: Januar	y 9, 2024					

Additional Documentation

Submit the following items with the completed form:

• Maps: A USGS map or equivalent (7.5 or 15 minute series) indicating the property's location.

Owner:

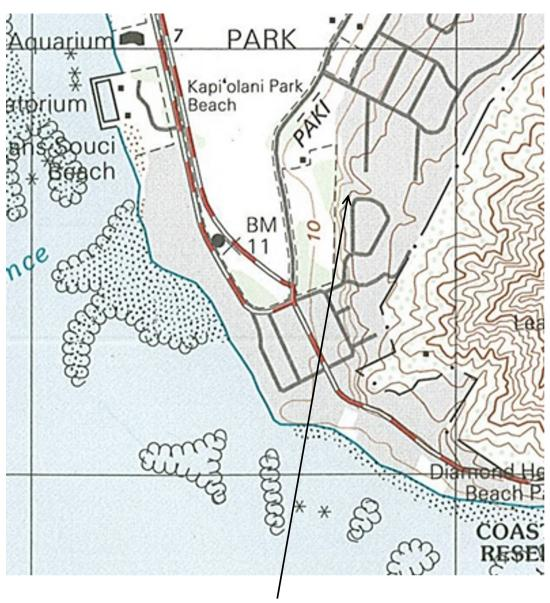
John and LaVonne Vashon
3073 La Pietra Circle
Honolulu, Hawaii 96815

Paperwork Reduction Act Statement: This information is being collected for applications to the National Register of Historic Places to nominate properties for listing or determine eligibility for listing, to list properties, and to amend existing listings. Response to this request is required to obtain a benefit in accordance with the National Historic Preservation Act, as amended (16 U.S.C.460 et seq.).

Estimated Burden Statement: Public reporting burden for this form is estimated to average 100 hours per response including time for reviewing instructions, gathering and maintaining data, and completing and reviewing the form. Direct comments regarding this burden estimate or any aspect of this form to the Office of Planning and Performance Management. U.S. Dept. of the Interior, 1849 C. Street, NW, Washington, DC.

Name of Property

USGS Map



Spalding Residence

Photo Log

Name of Property

Name of Property: Philip Jr. and Karen Spalding Residence

City or Vicinity: Honolulu

County: Honolulu State: Hawaii

Photographer: Kikuyo Hibbard

Date Photographed: December 28, 2023

View of the front of Unit 28 from the east



Photo Log

Name of Property

Name of Property: Philip Jr. and Karen Spalding Residence

City or Vicinity: Honolulu

County: Honolulu State: Hawaii

Photographer: Kikuyo Hibbard

Date Photographed: December 28, 2023

View of the front entry of unit 28, from the east



Photo Log

Name of Property

Name of Property: Philip Jr. and Karen Spalding Residence

City or Vicinity: Honolulu

County: Honolulu State: Hawaii

Photographer: Kikuyo Hibbard

Date Photographed: December 28, 2023

View of the living room and mezzanine from the west




Photo Log

Name of Property

Name of Property: Philip Jr. and Karen Spalding Residence

City or Vicinity: Honolulu

County: Honolulu State: Hawaii

Photographer: Kikuyo Hibbard

Date Photographed: December 28, 2023

View of the living room from the east from the mezzanine



olulu Hawaii County and State

Photo Log

Name of Property

Name of Property: Philip Jr. and Karen Spalding Residence

City or Vicinity: Honolulu

County: Honolulu State: Hawaii

Photographer: Kikuyo Hibbard

Date Photographed: December 28, 2023

View of the dining room from the south




Photo Log

Name of Property

Name of Property: Philip Jr. and Karen Spalding Residence

City or Vicinity: Honolulu

County: Honolulu State: Hawaii

Photographer: Kikuyo Hibbard

Date Photographed: December 28, 2023

View of the dining room and kitchen, looking from the northeast from the stair



Photo Log

Name of Property

Name of Property: Philip Jr. and Karen Spalding Residence

City or Vicinity: Honolulu

County: Honolulu State: Hawaii

Photographer: Kikuyo Hibbard

Date Photographed: December 28, 2023

View of the park from the east



Photo Log

Name of Property

Name of Property: Philip Jr. and Karen Spalding Residence

City or Vicinity: Honolulu

County: Honolulu State: Hawaii

Photographer: Kikuyo Hibbard

Date Photographed: December 28, 2023

View of the rear of the unit from the northwest



Photo Log

Name of Property

Name of Property: Philip Jr. and Karen Spalding Residence

City or Vicinity: Honolulu

County: Honolulu State: Hawaii

Photographer: Kikuyo Hibbard

Date Photographed: December 28, 2023

View of the stairs and wet bar from the southwest



Photo Log

Name of Property

Name of Property: Philip Jr. and Karen Spalding Residence

City or Vicinity: Honolulu

County: Honolulu State: Hawaii

Photographer: Kikuyo Hibbard

Date Photographed: December 28, 2023

View of the mezzanine from the southwest



Photo Log

Name of Property

Name of Property: Philip Jr. and Karen Spalding Residence

City or Vicinity: Honolulu

County: Honolulu State: Hawaii

Photographer: Kikuyo Hibbard

Date Photographed: December 28, 2023

View of the second story hall and living room from the northwest from the mezzanine



Photo Log

Name of Property

Name of Property: Philip Jr. and Karen Spalding Residence

City or Vicinity: Honolulu

County: Honolulu State: Hawaii

Photographer: Kikuyo Hibbard

Date Photographed: December 28, 2023

View of the font balcony from the south



Photo Log

Name of Property

Name of Property: Philip Jr. and Karen Spalding Residence

City or Vicinity: Honolulu

County: Honolulu State: Hawaii

Photographer: Kikuyo Hibbard

Date Photographed: December 28, 2023

View of the rear bedroom from the southeast

