Hawai'i, Hawai'i

Name of Property

County and State

### **People Associated with the Property**



SAMUEL M. SPENCER

MEN OF HAWAI'I, VOL. II (1921)

### Samuel Mahuka Spencer 1875-1960

Samuel Mahuka Spencer was born in Waimea, Island of Hawai'i. He attended Kamehameha Schools where he was an outstanding baseball player. In 1895 married Alice Kinimaka. His business career included Territorial Land Office clerk, deputy sheriff, in Waimea, bookkeeper for Henry Waterhouse Co., Parker Ranch, and deputy country clerk Country of Hawai'i, and in 1915, he became special auditor for the County of Hawai'i. He served as a lawyer in County of Hawai'i District Courts.

Hawai'i, Hawai'i

Name of Property

County and State

# A Square Deal For All-

Good Government Without Waste— Efficiency in All Political Offices and Government Institutions

### **VOTE FOR**

# Samuel M. Spencer

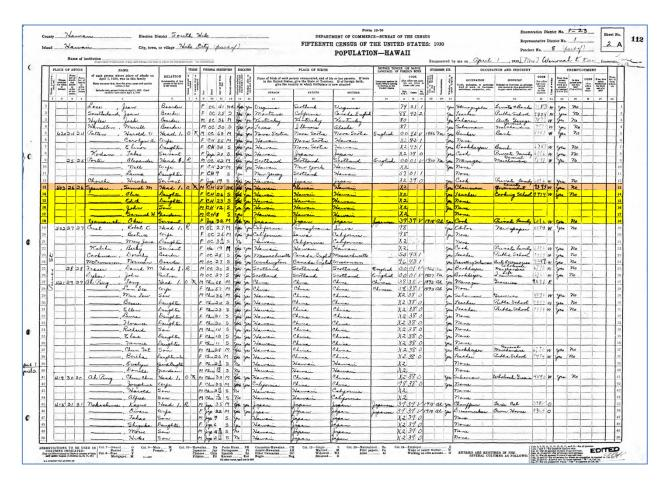
For Chairman

September 22, 1927 *Hilo Tribune-Herald* political advertisement. Spencer was re-elected as Chairman of Supervisor Board.

Hawai'i, Hawai'i

Name of Property

County and State



The 1930 Census showed that Spencer's occupation was county government. It also showed that he was widowed, indicating that his wife, Alice, had passed away sometime in the 1920s.

Hawai'i, Hawai'i
County and State

Name of Property

Sociedade Lusitana Beneficente de Hawaii E G De Silva agt 106 Haili Hilo Sodetani Yukiyasu tchr Honomu Gakuer Soga K cane contr OlaaSCo Kapoho "Sunae slaidy Hilo Dry Goods Co r Ululani Hilo Sokabe Shiro Rev prin Honomu Christian Boarding School Honomu Solomon Albert K emp UM&P Kohala "Harry rollermn WPA. Niulii po Kohala "Somira Ruperto mgr Kapoho Filipino Assa Store Kapoho Sonoda Kazuyoshi baker Hilo Macaroni Factory h rear 410 Kilauea Hilo "Masato hipr Mrs M K Kagawa r rear 410 Kilauea Hilo "Yoshio carp Laupahoehoe Sonomura Chas M carp h Hualalai Hilo "Torao lab Kaapahu po Honokaa Soong Esther L Mrs womens clothing 122 Kamehameha av rifu Ululani Hilo "Torao lab Kaapahu po Honokaa Soong Esther L Mrs womens clothing 122 Kamehameha av rifu Walanianole Hilo Soriera Henry chauf Kalwiki Sugar Co Ookala "Alf hipr wh-YCo 7325 Ohai Hilo "Alf ober L L Sexton r595 Kinoole Hilo "Antone C fagmn HawaiiConsRy h325 Ohai Hilo "Antone D cik County Auditor h Ki-(1935-36) POLK-HUSTED DIRECTORY CO.'S Spalding Jas L S overseer Honomu Sugar Co Sparling Wesley H dept supt Hilo Elec Light Co h Halai Hilo Spencer Chas E clk Road Dept Laupa-Spencer Chas E clk Road Dept Laupahoehoe
David lab Laupahoehoe
Edw P h Kalanianaole Hilo
Frank cowboy Parker Ranch Kamuela
Geo rancher Laupahoehoe
Henry Kal Malino
Jas mgr Kohala Water Works overseer
Road Dept r Waimea po Kamuela
John Hawi
Robt lab Keeau po Olaa
Sami M chairman Bd of Supervisors
and notary County bldg h503 Puuco
Hilo
Thos trimmer Hilo Motors h Kainabe "Thos trimmer Hilo Motors h Kainehe Hilo Hilo

Spencer Wm chauf County Eng h211
Kinoole Hilo
Sperry Flour Co P H Bayly sales representative 3 Waianuenue Hilo
Spini Inez nurse Hilo Memorial Hosp
Hilo
Spini Inez nurse Hilo Memorial Hosp
Hilo
Spinola Alice C Mrs tchr DPI h Haili cor
Kapiolani Hilo
SPINOLA MICHAEL de F Loans and
Notary Public 16 Kalakaua Tel 2681
h Haili cor Kapiolani Hilo PO Box
522

"Saml clk I-ISNCo r Haili cor Kapiolani Hilo
"Stanley r Haili cor Kapiolani Hilo
Spreckels Block Kamehameha av nr Waianuenue Hilo
Spreckels Block Kamehameha av nr Waianuenue Hilo
Sprenger Malcolm M reporter Circuit
Court Kailua
Spoat Wm K luna Kohala Ditch Co Kohala
Squire Raymond M associate prin Hilo
Stafford Ben capt USA h Pukihae Hilo
STANDARD MARKET (Chow Lung Chol)
Our Meat is Always Fresh and Select
327 Kamehameha av Hilo Tel 2503
Annex Mamor Tel 2698
"Oil Co of California R T Estes spl agt
Kalanianaole Hilo
Stanley Clyde Le G dept supt Hawaii
Cons Ry Laupahoehoe
"Henry P winchmn MNCo Hilo
"Maurice B mgr HDA h319 Iliahi Hilo
Star of Hawaii Publishing Co Ltd pubs
Ka Hoku o Hawaii 404 Haili Hilo
State Building & Loan Association E S
Elmore agt 25 Waianuenue Hilo
STATIONERS' CORPORATION L T D
James M Hirano Mgr Wholesale and
Retail Stationery Office Supplies and
Sporting Goods 123 Kamehameha av
Hilo Tel 2334 PO Box 487
Stayton Fiorence M sten Hawaii Tel System Hilo
Stephens Wilkinson J Hawaii National
Park
Sternemann Henry storekpr Honohina " Spencer Wm chauf County Eng h211 Kinoole Hilo "Antone blksmith OlaaSCo Olaa
"Antone C flagmn HawaiiConsRy h325
Ohai Hilo
"Antone C fr millmn AF h Hinano Hilo
"Antone D clk County Auditor h Kinoole Hilo
"Aug r280 Lono Hilo
"Caroline (wid Jos) h Mullwai Hilo
"Daisy F Mrs tchr DPI Honokaa
"Emma N homesteader Honokaa
"Florence Mrs sten Irwin & Harlocker
h34 Hoku Hilo
"Jacinth de dent mgr Moses Co h Walanuenue Hilo
Joaquin D patrolmn Police Dept Honokaa
SOUZA JOAQUIN M Mgr Kukaiau Store
Notary Public and Postmaster Kukaiau Tel 3 White 360
"John h Mullwai Hilo
"John lab Kukaiau
"John whsemn HMCo Paaulio
"John D meats and postmaster Honokaa
"John S mech Hawn Cane Products kaa
John S mech Hawn Cane Products
Hilo " Jos Carp OlaaSCo Mountain View
" Jos luna PSPCo Paauhau
" Jos A bkpr Hilo Iron Wks h34 Hoku Hilo

Jos T attndt Hilo Motors r325 Ohai
Hilo Stephens Park Hilo

Joshua D acting postmaster Honokaa

Mabel F Mrs tchr DPI Honokaa

Manuel Honokaa

Manuel Honokaa

Manuel h595 Kinoole Hilo

Manuel emp HMCo Paaulio

Manuel C emp PSCos Store Pepeekeo

Manuel J cik Hilo Tribune-Herald

h121 Manono Hilo

Manuel N weigher PSCo Pepeekeo

Manuel N weigher PSCo Pepeekeo

Manuel N ir patrolmn Police Dept Honokaa Park
Sternemann Henry storekpr Honohina
Store po Hakalau
"Wilhelmina (wid Leopold) h320 Iliahi Wilnelmina (wid Leopoid) h320 lilani
Hillo
Stevens David lab Road Dept Hillo
"Geo lab Kamuela
"Jas cowboy Walmea po Kamuela
"Phoebe opr Hawaii Tel System h158
Hinano Hillo
"Robt N mech SOCo h9 Beamer lane
Hillo "nokas "Mary chr DPI Papaikou "Ramond inspr Hawail Cons Ry r595 Kinoole Hilo "Sylvester biksmith WPA h Kaumana rd Hilo "Thos appr Kimi Bros r595 Kinoole "Root N mech SUCo he Beamer lane Hillo
"Saml groundmn Hawaii Tel System Hillo
"Warren F mgr New Palace Theatre Hillo
"Wm lab Ahualoa po Honokaa Stevenson Wm luna PSCo Pepeekeo
Stewart Alex overseer PSCo Pepeekeo
"Donald timekpr Waiakea Mill Co Hilo
"Douglas G eng KSCo Kohala
"Harry G in chej Church of Jesus Christ of Latter-Day Saints Hilo
Stiles Clair D pastor Apostolic Faith Church h849 Kliauea Hilo
"Herbert lab 7849 Kliauea Hilo
Stillman Arth J mgr John A Maguire
Est dist magistrate Kailua rd Hilo

Thos appr Kimi Bros r595 Kinoole
Hilo

Thos blksmith HSCo Haina

Toblas lab Ninole

Virgin whsemn AF r325 Ohai Hilo

Wm clk MNCo Hilo

Wm firemn Hawn Cane Products Hilo
Spalding Andrew T mgr Honomu Sugar
Co Honomu

Benj watchmn MNCo h Desha Hilo

Geo clk MNCo r Desha Hilo

Hazel P Mrs tchr DPI Honomu

1935-36 Polk-Husted Directory Co.'s listing for Samuel M. Spencer Chairman of the Board of Supervisors and notary.

Hawai'i, Hawai'i

Name of Property

County and State

From 1924-1944, Spencer served many terms as Chairman and executive officer of the Hawai'i County Board of Supervisors. Responsible for some access improvements to Waipi'o Valley though the photo below shows how rough-going the "road" was in the early decades of the twentieth century.



DEMELLO FAMILY COLLECTION

Community leaders ride sure-footed horses down a rough and steep road to Waipi'o Valley even in first decades of the twentieth century. Pictured are County Supervisor A.M. Cabrinha; unknown individual; Bandmaster and Store Owner Alfred Awong; County Board of Supervisors Chairman (today titled Mayor) Samuel Mahuka Spencer; Road Overseer Antone Luce Ferreira; and Kalopā homesteader Joe Pestana. (Ca. 1933)

Spencer was a member of many community organizations: in 1919 he was a member of Kilauea Lodge No 330, F. A. & M, and AOFA & ASR Aloha Temple, and Mystic Shrine. He was a Shriner and a Forester of the Ancient Order of Foresters, among others.

Spencer Beach Park at Kawaihae is named after him: 'O-hai'ula, the original Kawaihae park name was added to Spencer Beach Park name. The beach might possibly have been named for the redblossomed trees or shrubs said to have grown in the area, possibly the red-flowered 'Ohai/O'ahu riverhemp (Sesbania tomentosa) trees or the royal poinciana trees (Delonix regia) that originally grew in the area.

Name of Property

Hawai'i, Hawai'i

County and State



NHERC

#### Manuel Silva Botelho 1878- 1952

The 1900 Census stated that Manuel S. Botelho was born in Azores, Portugal. He came with his parents to Hawai'i when he was 2-years-old. He attended Hawai'i schools, and in 1905 graduated from Central Normal College in Danville, Indiana with BS and LLD degrees. Single, 21-year-old Manuel worked as a soda water man, along with his 17-year-old brother Joseph, also employed as a soda works laborer. In 1903, Manuel clerked at the A.B. Lindsay Store in Honoka'a (U. S. City Directories Island of Hawai'i 1903, p. 410). From 1907-1909 he was Assistant Manager of the Pa'auilo Store. In 1912 (or1910 by another account), he established the Botelho Garage located in downtown Honoka'a.

Hawai'i, Hawai'i

Name of Property

County and State

	Hawai Hawai Hamai	ú }					CITY, TOWN, OR VILL		VAII Lono kaa					W	ARD OR E	ON DISTRICT N	10. <u>/32</u> TY	T No.		
	NAME OF	INSTITUTION	RELATION.	PERSONAL				NATIVITY.	NUMERATED BY ME	ON THE	5 %	DAY OF MO	OCCUPATION.	Jan	nenHec	Hoakeka	LU	, SPECIAL	AGEN	т.
24		of each person whose place of abode on April 15, 1910, was in this family.		1 4 1	ef 176	Nother of how many	Place of birth of each person as	nd parents of each person connected or treettery. If of floring blick, p	ed. If born in the United States,					Whether	If an employee	2 2 71-	4 2	/ B #	N. N.	1
dilas or mare	Number of duell- less house in or- der of violated and Number of family in order of violation.	Enter susame five, then the circu name and middle initial, if any.  Include every person living on April 15, 1910. Omit children been alone April 15, 1910.	Relationship of this per- son to the load of the family.	Color or men. Age at last 16	Number of present	Yum- ber now born. lit- lar.	Place of birth of this Person.	Place of Meth of Father of this person.	Place of Meth of Nother of this person.	tree of londers the to lineal, or other part of Talted Stere. Whether natural- ted or after.	Whether able to speak English; or, if not, give language spokes.	Train or profession of, or partirelar kind of work door by this person, as againers, subraman, in- terry, etc.	General nature of Industry, hodors, or establishment in which this person work, the cetters mill stry-possis atter, form, etc.	employer, employer, for working on one accession.	of work out of April during 15, 1909.	Bether able fletter able with,	hard free	amber of fi schools.	the takes rate Army therhor hill	The Land
	1 2	3	4	5 6 7	8 9		12	13	14	15 16	17	18	19	20	21 22	23 24 25			30 31	1
	253 311	Beahenin	Head &	F. Ha. 57	2.	97	Hawaii	Hawaii	Haurii		English	Supr incopre	X X			400 400	0 91	4		_
		Clenton, Bessie	Daughter	9 0,1 35	mel.	22	Hawaii	England	Hawwii		English	Myrse 5	Michsin	O.A		40 40				-
		Prechrick	Grand den	MC. H13			Hawaii	Unknown	Murrie		English	(fone)	,			40 40 40			_	1
		Fanny ,	Grand daughter				Hawaii	Unknown	Hawaii		English	Kone	7			40 400 400				1.
		Nickard, Johno.	Don	100 1124	0	-	Hawaii	England	Hawaii		English	BOOK Star	Lixely Buth		10 0	yes 410	1.1	-	-	1
		Richard Wichards	Boarder	16.6.661	9	-	England	England	England	1867 Ma	English	Reachenso	April 8		440	46 460	1	1	+	₽
	1 4 4	Suzuki, Siouzuki	Boarder	11 Map 62			Japan	Japan	Japan	186.6.11.	English	140 KO	Prate Junit		10 0	No 10	/			H
	254 312	Olney, Asa	Head	100037.			Michigan	New York	Ohio		English	doasur 3	Mahakun Dite		NO O	400 400	9 1	4	_	Ł
_	1	Jane M.	Wefe	JI C. H28		21	Maurie	Hawaii	Hawaii	-	English	Telechilt	Public Stool	1r	400	Yesyes		-	-	H
		Buty	Daughter	FI O. H. /2			Hawaii	Michigan	Hawaii			some ,	V				-	-		-
-	1	Rodreges John	Beardy	M 81. 16		-	Hawaii.	Machina	Madeira		English	Shout	Brite te Your		NO 0	Ywyes No		-	-	-
-	255 3/3		Heart	16,036			Hawaii	England Hawaii	Hawaii				Varietary -	95	10 0	44 44	07	7	+	₽
		Maryan	Wife "	91 0.427		6.5	Hawaii	Hawaii	Hawaii		English	Mins.	-			400 900				H
-		Henry	Dawghter	TOH 7.		-	Hawaii	Hawau	Hawaii			None			-	Yes		-	+	+
-		Edward	Bon	MACH 3		-	Nauraii	Hawaii	Hawaii			None			-	440	1	-	-	+
	-	Firederick	Son	MCH 2			Hawaii	Hawaii	Hawaii			None					1	-		-
	2000	Prichard Joselsh	Head - X	160,000		-	Canada En	Ireland	Ireland	1888 00	English	MiDuando	Telefolican)	10-	mo	900 400	0		-	t
	100314	Lean E.	Taughter	Fiv0.C 13		1	Hawaii	banada Big.		1333 716	English	New	Je cep man	//	110 0	Leo Jes Yes	7	~	-	t
		Margret	Daughter	F. D.C.11			Hawaii	banadally			English	None		1	-	Jes 400 40				1
	157 315	Motida Bhaiche	Head	Al 30630.	MIO		laban	Japan	Jahan	1403 AL	English	Destous	Pridate Kamin	1. 14	mo	440 440	6	1	1	t
	24/3.0	Oueshe	Wife 7	Thap28	612 0	00	Japan	Japan	Jakan .	1903	English	Maid 3			NO O	10 NO	1	1		t
	250 316	Botella Magnul	Head - X	Alpron	y!	ľ	Portugal	Portugal	Portwood	1881 Ma	English.	Attorneration	Property Standy	DA		40 40	07	W		Sec.
	2593/7	Goweia: Manuel	Head	MVPt 24	11/3		Portugal	Portugal	Portugal	1987 AL	English	Whiver 4	Vitage 7	71	M 0	40 400	e l	N	Ť	T
	T	Maria	Wife ?	F. Rt. 20.		2. 2.	Hawaii	Portugal	Portugal	1	English	None'		1		NO NO 08	1		3	t

The 1910 Census states Botelho as single, 30-years-old, and an attorney practicing law.

Later in 1910 Manuel married Mary Branco in Laupāhoehoe. They had seven children, though one, Edmund, predeceased his parents. (See photographs of the Botelho Family Cemetery p. 55-56.)

By 1913, Botelho had begun his professional law practice, and is listed in the 1913 city directory as the Second Circuit Court Judge for Honoka'a (*U. S. City Directories Island of Hawai'i*, 1913, p. 1229).

The 1920 and 1930 Census taken in Honoka'a Village, recorded Botelho practicing law in both Indiana and Hawai'i, and serving as District Magistrate of Hāmākua District court 1927, and also North Hilo, and North and South Kohala courts (at different times until 1949). From 1921 to 1934, Botelho served as postmaster. Beginning in 1927, the post office was eventually located in his own uptown building.

He served as Appeals Agent for the Selective Service Board 12 in Honoka'a until 1951.

Botelho was very civic-minded He was a member of Maile Lodge No. 4, Knights of Pythias, Honoka'a (1939 *Who's Who Island of Hawai'i*, p. 70; member Western Star Lodge, No. 26 F&AM Danville, Indiana; Ancient Order of Foresters, Court Lei Lehua No. 9234 (*Newton, L C*. 1939); and 1935-6 President of the Hāmākua Civic Club, among other organizations.

Name of Property

Hawai'i, Hawai'i

County and State

86

#### MISCELLANEOUS INFORMATION.

Puu o Kamalii, rear Insane Asylum. Roman Catholic, King opp Thomas Square. Royal Mausoleum, 2263 Nuuanu. Yee King Tong, Buchholtz.

#### FRATERNAL ORGANIZATIONS.

#### AMERICAN ASSOCIATION OF MASTERS AND PILOTS.

Honolulu Harbor No 54, A A of M and P, meets first Sunday each month in Odd Fellows' Hall; F M Berg, W P; F C Poor, sec.

#### ANCIENT ORDER OF FORESTERS.

Court Lunalilo No 8606 meets first and third Wednesdays of each month in Pythian Hall. C H Rose, C R; J K Kaulia, F S. Court Camoes No 8110 meets second and fourth Tuesday of Each month in San Antonio Hall. M E Menezes, C R; H Pereira, F S; E I Rego, R S.

reira, F S; E J Rego, R S.
Camoes Circle No 240,, Companions of Forest, meets second and fourth Thursday each month in San Antonio Hall. Mrs Mary Lopes, C C; L A Perry, F S.
Court Lei Lehua No 9234, A O F, meets second and fourth

Court Lei Lehua No 9234, A O F, meets second and fourth Saturday of each month in Honokaa, Hawaii. Wm Payne, C R; M S Botelho, F S.

Court Mauna Kea No 8854 meets first and third Monday of each month at Foresters' Hall, Hilo. B F Schoen, D H R C; I M Gouveia Ir. C R: I P Fernandez Ir. F S.

J M Gouveia Jr, C R; J P Fernandez Jr, F S.
Mauna Kea Circle No 252, C O F, meets first and third Friday
of each month at Foresters' Hall, Hilo. M S Pacheco, D G C C;
Ella Osorio, C C; Olympia Osorio, F S; Manuel Coito, R C;
Frank Camara, treas.

#### INDEPENDENT ORDER OF FORESTERS.

Court Hawaii No 3709 meets by appointment. A E Carter, W C R; A E Murphy, V C R; C J Day, C D; Julius Asch, treas; L H Mesick, R S; John Hills, F S.

#### ANCIENT ORDER OF HIBERNIANS.

Ancient Order of Hibernians, Division No 1, meets first and third Wednesdays of each month in Catholic Benevolent Union Hall. F D Creedon, pres; P F McInerny, v-pres; J T Carey, sec; Rev Father H Valentin, treas and chaplain.

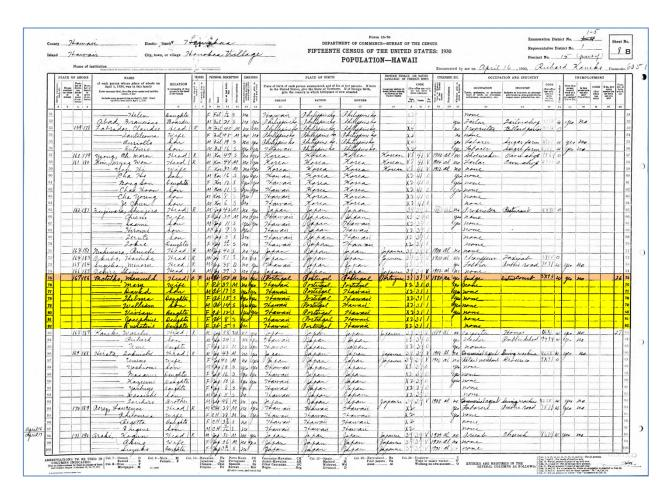
Ancient Order of Hibernians, Ladies' Auxiliary, meets first and third Tuesday of each month in C B U Hall. Mrs M Cowes, pres; Mrs E Wood, sec.

1912 Commercial Directory. p. 86.

Hawai'i, Hawai'i

Name of Property

County and State



By the time of the 1930 Census Manuel and Mary Botelho have seven living children (one other was deceased), and he is District Court Judge Botelho.

Hawai'i, Hawai'i

Name of Property

County and State




**PHOTOGRAPHS: LAURA RUBY** 

Above: The Botelho Cemetery stands out from other cemeteries in that it is private. Manuel and Mary Botelho's conjoined slab gravesite is on the left of this photo. Below: Manuel Silva Botelho's gravesite plaque.



Hawaiʻi, Hawaiʻi County and State

Name of Property



PHOTOGRAPH: LAURA RUBY

This is Edmund's gravesite—a small boy or cherub is atop his gravesite slab. (1911-1927)

United States Department of the Interior
National Park Service / National Register of Historic Places Registration Form
NPS Form 10-900
OMB No. 1024-0018

#### M.S. Botelho Building and Garage

Name of Property

Hawai'i, Hawai'i

County and State

#### **Conclusion:**

The M.S. Botelho Building and Garage is eligible for the Hawai'i and National Registers of Historic Places at the Local Level under Criteria A (History/Events) and C (Architecture) due to its significance as the largest commercial center and as representative of the town's Territorial period architecture.

The Botelho Building and Garage is significant at the local level under <u>Criterion A (Events/History)</u> as a good example of a a commercial center and is a significant reflection of the commercial development of Honoka'a as an important, early twentieth-century trade center for the local (sugar) plantation workers, cattle ranchers, and coffee growers and store owners as an illustration of the efforts of immigrants. Besides reflecting the local island economy, it has served as a social center in the community, providing both dance hall facilities and government offices (before the establishment of the civic center and Post Office building).

Commercial activities have occupied this building from 1927 to the present day. Commercial functions did not change, but underwent seamless transitions when building spaces were transferred from one retail proprietor to another. With a long and large lanai and pedestrian awning it has served and continues to serve as a center for many of the town's festival and entertainment activities.

This plantation-style building meets the Registration Requirements set forth in the Historical and Architectural Resources of Honoka'a Town, Papa'anui Ahupua'a, Hāmākua District, Hawai'i Island, Hawai'i Multiple Property Submission. (The period of significance, from1927, was selected as the year the building and garage was completed and continues through the 50-year mark and into the present recognizing the building's continued significance as an important center of commerce, and social and cultural activity for the Honoka'a community.)

The Botelho Building and Garage is significant at the local level under <u>Criterion C (Architecture)</u> as a good example of a plantation-style wood commercial building constructed in Hawai'i during the opening decades of the twentieth century. It is typical of its period in its use of materials, method of construction, craftsmanship, and design.

Outside of areas with fire safety ordinances, wood was the most common material used to construct commercial buildings in Hawai'i in the first four decades of the twentieth century. Honolulu passed fire district ordinances commencing in 1888, and Hilo in 1913. As a result, the preponderance of wood commercial buildings is found in Hawai'i's small towns and pre-date World War II. The wood buildings were usually one to two stories in height and often sat on concrete foundations. A number featured false fronts and often Italianate inspired cornices with modillion shaped brackets cap the buildings. The buildings were constructed primarily with vertical tongue and groove walls, although some of the earlier examples have shiplap siding. Frequently, pent roofed awnings sheltered the sidewalks in front of the buildings. The facades contained doors to each store in the building and display windows. These openings were often arranged in a symmetric manner. Most of the display

United States Department of the Interior
National Park Service / National Register of Historic Places Registration Form
NPS Form 10-900
OMB No. 1024-0018

#### M.S. Botelho Building and Garage

Name of Property

Hawai'i, Hawai'i

County and State

windows were single pane from 1910 onward. Two-story buildings usually contained offices or residential units on the second story, which were illuminated and ventilated by double hung sash windows.

The Botelho Building, with its façade's display windows, and individual store entries, as well as its second story 2 x 2 double hung windows, false front, and façade-length pent roofed awning is typical of the wood commercial buildings of its period. It is a good two-story example of the form, with its false front providing an even more imposing image to the street. The distinctive false front on the building, as well as the still-intact car showroom and garage, and ballroom on the second floor, further add to the significance of this building. Its use of shiplap as its primary exterior wall, while not as common as other materials, is a material and construction method typical of the period. As such the Botelho Building and Garage is immediately recognizable as an excellent example of the early twentieth century genre of wood commercial buildings which almost exclusively graced the streets of Hawai'i's rural and plantation communities.

The Botelho Building and Garage represents a form once common in the Islands, which with the passage of time is becoming more and more difficult to find. Honoka'a presents the best conglomerate of such buildings on the island of Hawai'i, making the Botelho Building even more important for its contribution to this cohesive streetscape, as it is the largest retail building on the street. Other examples of such wood commercial buildings do exist on the island of Hawai'i, although outside of Honoka'a, fewer than approximately forty examples of this building type can be found on the island and only two are listed in the Hawai'i Register of Historic Places and none on the National Register. In Hilo, the Burns Block of 1913 and the Spreckels Block of 1900 still stand, as do several buildings in Pāhoa. Along the forty-mile stretch from Hilo to Honoka'a, only three or four such buildings still remain in Honomū, and one or two in Wailea, Pāpa'iko, and Pa'auilo, On the Kona coast about a dozen small stores are scattered along the Māmalahoa Highway, including the Tomikawa Store in Hōlualoa which is listed in the Hawai'i Register of Historic Places. In North Kohala, several buildings still stand in Hāwī and Kapa'au, including the Nanbu Hotel, which is listed in the Hawai'i Register of Historic Places.

The building's large and commanding presence on Honoka'a's main street established as an important focal point for local commerce. [The property meets the Registration Requirements established in the MPS cover document for the Commercial Building property type.] The M.S. Botelho Building and Garage is eligible at the local level for Criterion C as a good example of commercial plantation-style architecture on a large scale as of some of the plantation warehouses and stores in for example, Pāpa'aloa and Pāpa'ikou. The M.S. Botelho Building and Garage is typical of a growing town main street commercial building of its period.

The wood-framed plantation-style Territorial Era M.S. Botelho Building and Garage in Honoka'a exhibits exemplary craftsmanship in its use of materials, method of construction, design, and feeling; and is typical of buildings constructed in a rural community on the island of Hawai'i during the early twentieth century.

Name of Property

Hawaiʻi, Hawaiʻi County and State

### 9. Major Bibliographical References

**Bibliography** (Cite the books, articles, and other sources used in preparing this form.)

- "Advertisement for Botelho Garage." Hilo Tribune-Herald. November 15, 1926.
- "Advertisement for S. Mochida Honoka'a Electric Shop [located in the Botelho Building]." *Telephone Book.* 1951.
- Beechert, Alice M., Edward D. Beechert. *A Man Must Stand Up: The Autobiography of a Gentle Activist.* Honolulu: University of Hawai'i Press. 1993. (John Reinecke autobiography).
- Beechert, Edward D. "Patterns of Resistance and Social Relations of Production in Hawaii" and "Basic Pay Scales for Honokaa Sugar Co.: 1876-1900," *Sugar Plantation Workers: Resistance and Accommodation*. Brij V. Lal, Doug Munro, and Edward Beechert, editors. Honolulu: University of Hawai'i Press. 1985.
- Bishop, Hunter. "Page of Honokaa history turns." *Hawaii Tribune-Herald*. November 28, 2002. Pp. 19-20.
- Botelho, Bill. Interview, 2015.
- "Botelho, Manuel Silva." *Men of Hawaii*, Vol. II. John William Siddall, editor. Honolulu Star-Bulletin, Limited. 1921. p. 51.
- Bowser, George, writer-editor. *The Hawaiian Kingdom Statistical and Commercial Directory and Tourist Guide*. George Bowser and Company, Publishers. 1880-1881.
- Bureau of Conveyances (Kingdom of Hawai'i) Deed, Grant Book 5, p. 59. February 19, 1858.
- Bureau of Conveyances (Republic of Hawai'i) Deed, Liber 154, p. 188. June 10, 1895.
- Bureau of Conveyances (Territory of Hawai'i) Deed, Liber 326. p. 290. February 15, 1910.
- Bureau of Conveyances (Territory of Hawai'i) Mortgage, Liber 409, p. 468. December 12, 1916.
- Bureau of Conveyances (Territory of Hawai'i) Deed, Liber 485, p. 9. September 24, 1917.
- Bureau of Conveyances (Territory of Hawai'i) Warranty Deed, Liber 585, pp. 72-73. December 17, 1920.
- Bureau of Conveyances (Territory of Hawai'i) Warranty Deed, Liber 585, pp. 74-75. December 17, 1920.
- Bureau of Conveyances (Territory of Hawai'i) Deed, Liber 551, p. 358. February 16, 1921.
- Bureau of Conveyances (Territory of Hawai'i) Mortgage, Liber 826, p. 175. April 16, 1926.
- Bureau of Conveyances (Territory of Hawai'i) Probate and Distribution, Liber 2472, p. 271. March 20, 1952.
- Bureau of Conveyances (Territory of Hawai'i) Deed–Inherits, Liber 2672, p. 273. February 13, 1953.
- Bureau of Conveyances (State of Hawai'i) Lease, Liber 5617, p. 110. February 23, 1967.
- Bureau of Conveyances (State of Hawai'i) Ownership of Botelho Lane, Letter. December 13, 1976.
- Bureau of Conveyances (State of Hawai'i) Deed, Liber 131834, p. 245. October 2, 1978. Chambers, Sheila. Interview, 2015.
- Commercial Business Directory, Island of Hawaii: *City Directory, Island of Hawaii 1912* p. 87. Commercial Business Directory, Island of Hawaii: *City Directory, Island of Hawaii 1927, 1928*.

Name of Property

Hawai'i, Hawai'i
County and State

Cordy, Ross. *A Regional Synthesis of Hāmākua District Island of Hawai'i.* Honolulu: Historic Division, Department of Land and Natural Resources, State of Hawai'i. 1994.

County of Hawaii Real Property Tax Office. January 2, 2015. <a href="www.hawaiipropertytax.com">www.hawaiipropertytax.com</a> De La Cruz, Romel. "The Last Sakadas of Pa'auilo," *Hamakua Times*. November 6, 2013: n.p. *Hawaiian Gazette*. February 13, 1884: 10: 1.

Dove, Charles V.E. "Title Map of the Lands of the Plantation, Survey and Map for the Honokaa Sugar Company," 1904. Hawai'i State Archives. (hgs map 2267).

Frisbee, John L., Carol J. Galbreath, John R. Volz, Roger Holt, and Elizabeth Flack. *Honokaa, Hawaii: Guidelines and Recommendations for a Mamane Street Historic District.*Washington, D.C.: Preservation Press, National Trust for Historic Preservation, 1976.

"Hamakua District Booster Edition." *Hilo Tribune-Herald*. October 14, 1927: University of Hawai'i Library Newspaper Morgue.

Hamakua, S. Kohala Telephone and Telegraph Co 1912. p. 23.

Hāmākua Times. March 25, 2014. p 1, c2.

"Hanging in Honokaa," *Daily Pacific Commercial Advertiser*. October 31, 1889: 3: 2. University of Hawai'i at Mānoa Library Newspaper Morgue.

Han, Mary and Vivian Botelho, et al. *Study of Honoka'a Community in Hawai'i* [under the direction of John Reineke]. Honoka'a Intermediate School. Manuscript. 1933.

Harunaga, Toshio. "Honoka'a Town in 1940 Memory Map." Unpublished Ms. Honoka'a: Toshio Harunaga, 2011.

Hawaii Consolidated Railway. "Map of Part of the Island of Hawaii, Showing the Lines of the Hawaii Consolidated Railway, November 1923." Hilo: Hawaii Consolidated Railway, 1923.

"Hawaiian Voters Elect Hawaiian as Chairman of Supervisor Board in Sweeping Vote Through Entire Isle." *Hilo Tribune-Herald, 1927*.

Hilo Tribune. December 11,1903: 6.

Hilo Tribune. December 12, 1911: 1: 2;

Hilo Tribune-Herald. December 5, 1902: 4: 1.

"PERSONNELS [sic] of SHIPS HONORED." Hilo Tribune-Herald. June 9, 1937: 3: 6.

"New Library Building Dedicated at Honokaa." Hilo Tribune-Herald. June 20, 1937: 1: 3-6.

"Shogyo Kumiai." *Hilo Tribune-Herald*. July 6, 1937: 1: 7.

"OAHU ATTACKED." Hilo Tribune-Herald. December 7, 1941: 1.

JAPANESE SURRENDER!" Hilo Tribune-Herald. August 11, 1945: 1: 1.

"Hawaii Becomes Fiftieth State!" Hilo Tribune-Herald. August 21, 1959: 1: 5-8.

"Honokaa, A Town of Old Buildings." Hilo Tribune-Herald. October 18, 1973: 1: 1-4.

Honokaa Boy. Director: Atsushi Sanada. Japan: Toho, 2009.

"Awong Store, Not Just a Building." Hilo Tribune-Herald. October 18, 1973: 1: 6-9.

"National Trust Offers Honokaa Historic Preservation Proposal *Hilo Tribune-Herald*." August 1-7, 1976:17-18.

"Plans Studied for Mamane Street District." Hilo Tribune-Herald. August 8-14, 1976: 3-4.

"Honoka'a Turned Around...Looking Good." *Hawai'i-Tribune Herald*. November 8, 1981. *Honoka'a High School Yearbook*. 1939.

Name of Property

Hawai'i, Hawai'i
County and State

- Honolulu, Hawai'i, City Directory U.S. City Directories, 1821-1989 [database on-line]. Provo,
  - UT, USA: Ancestry.com Operations, Inc., 2011.
  - City Directory, Island of Hawaii-1903. pg. 410
  - City Directory, Island of Hawaii-1907. pg. 632
  - City Directory, Island of Hawaii-1908. pg. 584
  - City Directory, Island of Hawaii-1912. pg. 770
  - City Directory, Island of Hawaii-1913. pg. 1229
  - City Directory, Island of Hawaii-1912. pg. 87
  - City Directory, Island of Hawaii-1916. pg. 1182
  - City Directory, Island of Hawaii-1919. pg. 889
  - City Directory, Island of Hawaii, 1923, p. 688, p.1164.
  - City Directory, Island of Hawaii-1924.
  - City Directory, Island of Hawaii-1925.
  - City Directory, Island of Hawaii-1926. pg. 570
  - City Directory, Island of Hawaii-1929. pg. 672
  - City Directory, Island of Hawaii-1935-36. pg. 608
  - City Directory, Island of Hawaii-1938. pg. 650
- Husted's, F.M. Classified Business Directory of Honolulu and the Hawaiian Islands. Honolulu and Oahu first and other Islands following. Honolulu: R.L. Polk Co. Publisher.
- https://www.google.com/search?q=Camp+Tarawa&hl=en&tbm=isch&tbo=u&source=univ&sa=X&ei=cRulUs3FOtXooATB0ILICw&ved=0CDEQsAQ&biw=1600&bih=796. (Camp Tarawa Images.)
- "Island Notes...Honokaa," *Daily Pacific Commercial Advertiser*. February 9, 1884: n.p. February 12, 1884: 2: 4. University of Hawai'i at Mānoa Library Newspaper Morgue.
- Lane, J.C., editor. *Directory and Handbook of the Kingdom of Hawaii, 1890.* The Pacific Publishing Company, Oakland, California.
- Maly, Kepa and Onaona Maly. "Kukuihaele-Kanahonua Vicinity, Hāmākua." Lāna'i City: Kumu Pono & Associates. 2011.
- "Manuel Botelho Dies in Honokaa." Honolulu Star Bulletin. March 22, 1952.
- "Manuel S. Botelho Former Big Island Magistrate, Dies." University of Hawai'i Library Newspaper Morgue. 1951.
- McCain, Eugene and Tom Quinlan. "Honokaa Sugar Company Manager's House (1911)." Hawai'i Register of Historic Places. Hawi: Historic Properties Services, 1996.
- National Archives Microfilm Publication: *A3571*; Roll: *20*; Record Group Title: *Records of the Immigration and Naturalization Service, 1787-2004*; Record Group Number: *RG 85*. Washington, D.C.
- National Archives and Records Administration (NARA). *Draft Registration Card*. Registration State: *Hawaii*; Registration County: *Hawaii*; Roll: *1452025*; Draft Board: *1*. Washington, D.C.
- National Archives and Records Administration (NARA). *Index to Passengers, Not Including Filipinos, Arriving at Honolulu, Hawai'i, ca. 1900-ca. 1952*; Microfilm Series: *A3410*; Microfilm Roll: *16.* Washington, D.C.

Name of Property

Hawai'i, Hawai'i
County and State

- National Archives and Records Administration (NARA); Passenger Lists of Vessels Arriving at Honolulu, Hawai'i, compiled 02/13/1900–12/30/1953; National Archives Microfilm Publication: A3422; Roll: 012 and Roll: 258; Record Group Title: Records of the Immigration and Naturalization Service, 1787–2004; Record Group Number: RG 85. Washington, D.C.
- National Archives and Records Administration (NARA). Passenger and Crew Lists of Vessels and Airplanes Arriving at Honolulu, Hawai'i, compiled 01/1954-12/1981.
- National Archives and Records Administration (NARA). Passenger and Crew Manifests of Airplanes Departing from Honolulu, Hawaii, compiled 12/1957 09/1969; National Archives Microfilm Publication: A3577; Roll: 46; Record Group Title: Records of the Immigration and Naturalization Service, 1787 2004; Record Group Number: RG 85.
- National Archives and Records Administration. *World War II Army Enlistment Records*.

  Electronic Army Serial Number Merged File, 1938-1946 [Archival Database]; ARC: 1263923; Records of the National Record Group 64; College Park: Maryland, U.S.A.
- Naughton, Momi. "Timeline on Businesses and Infrastructure, Honoka'a." Unpublished MS. Honoka'a: North Hawai'i Education & Research Center (NHERC) Heritage Center, 2013
- Newton, L.C. (editor). Who's Who on the Island of Hawaii: A Biographical and Statistical Record of the Men and Women on the Island of Hawaii, Territory of the United States. Vol. 1. John A. Lee, publisher: Hilo Hawaii, 1939.
- Ogawa, Dennis and Glen Grant, "The Japanese in Hawai'i: 1885-1920," *Picture Bride*. n.p., n.d. Web. <a href="http://www.picturebridemovie.com/japan.html">http://www.picturebridemovie.com/japan.html</a>
- Okimoto, Ken. *Exploring the Hāmākua Coast: A Pictorial Guide to the Plantation Era*. Honolulu: Watermark Publishing. 2002.
- Olival, Cindi. "Hāmākua Happenings." Hawai i Tribune-Herald. July 3, 1978.
- Olival, Cindi. "Hāmākua Happenings." Hawai i Tribune-Herald. October 2, 1978.
- Olival, Mike. Interview, 2016.
- Olival, Thelma. "Honokaa, A Town of Old Buildings," *Hawaii Tribune Herald* October 18, 1973.
- Olival, Thelma. "Honoka'a Turned Around...Looking Good." *Hawai'i Tribune Herald*. November 8, 1981.
- Pacific Commercial Advertiser. February 12, 1884: 2: 4.
- Pacific Commercial Advertiser. "Hanging at Honokaa," October 31, 1889: 3: 2.
- Pacific Commercial Advertiser. June 27, 1893: 3: 3.
- Pacific Commercial Advertiser. June 29, 1893: 2: 3.
- Pacific Commercial Advertiser. July 24, 1895: 6: 1.
- Pacific Commercial Advertiser. January 5, 1903: 3: 2.
- Pacific Commercial Advertiser. November 14, 1904: 8: 4.
- Paiva, Eric. "Honoka'a Town in 1950 Memory Map, Sheets 1-5." Unpublished Ms. Honoka'a: Eric Paiua, n.d.
- Paiva, Franklin. Interview, 2016.

Name of Property

Hawai'i, Hawai'i
County and State

- Polk-Husted Directory Company. *Directory of Honolulu and the Territory of Hawaii*. Honolulu: Polk-Husted Directory Company, 1913, 1915, 1920, 1925, 1928-1930, 1934-1935, 1941-42
- Polk, R.L. *Polk's Directory of the Islands of Hawaii, Maui and Kauai, Including Lanai and Molokai.* Honolulu: R.L. Polk & Co., Publishers, 1950, 1954-55, 1960, 1962.
- Portuguese Genealogical and Historical Society of Hawaii, 1616 Liliha Street, Suite 308, Honolulu, Hawaii
- "Plantation Men Are Complimented." Hilo Tribune. December 12, 1911: 6: 2-3.
- "Presence in Hilo of T. Thomas Fortune, The ..." Hilo Tribune. January 2, 1903: 4; 2.
- Pukui, Mary Kawena, Samuel E. Elbert, & Esther T. Mookini. *Place Names of Hawai'i*. Honolulu: University of Hawai'i Press. 1976.
- Real Estate Data, Inc. (REDI), "[Map] 33, 3rd Tax Division" and aerial photograph. REDI, 1971, 1974, 1978.
- Ruis, Berni. Interview. 2016.
- Sanborn Map Company. "Honokaa, Hawaii County, Hawaii." Teaneck, New Jersey: Sanborn Map Company. 1914.
- Sanborn Map Company. Sanborn Map Company. 1914 map revised 1955. "Honokaa, Hawaii County, Hawaii." Teaneck, New Jersey: Sanborn Map Company. 1955.
- Sanborn Map Company. "Honokaa Sugar Co. Sugar Mill." Teaneck, New Jersey: Sanborn Map Company. 1919.
- "Shooting Affray at Kukuihaele. *Daily Pacific Commercical Advertiser.*," June 29, 1893: 2: 3. July 24, 1895. University of Hawai'i at Mānoa Library Newspaper Morgue.
- "Shooting of the Japanese Laborer Took Place at Kukuihaele. The," *Daily Pacific Commercial Advertiser*. June 27, 1893: 3: 3. University of Hawai'i at Mānoa Library Newspaper Morgue.
- Smith, Howard N. "Letter to J.P. Erdman. July 23, 1927.
- Solamillo, Stanley. "Plantation Vernacular Architecture." Honolulu, HI: unpublished paper. 2014.
- "Spencer, Samuel Mahuka." *Men of Hawaii*, Vol.II. John William Siddall, editor. Honolulu Star-Bulletin, Limited. 1921. p. 369.
- Takai, Atsuchi. "Honokaa." Japanese census thematic map. In *Hawai Ichiran* (A Glance at Hawaii). Honolulu: Motoshige Shinjudo. 1914.
- *Telephony*. "Pioneer Telephone Man of Hawaii." 1912. Photograph of a newly constructed telephone exchange building at Honoka'a Village, January 20, 1912: 87. Vol. 62, No. 387. May 25, 1912: 650.
- Thrum, Thomas G. *Hawaiian Almanac and Annual for 1907,1912,1917*. Honolulu Star-Bulletin, Honolulu.
- Tomich, P. Quentin. *Perspectives on Hāmākua History*. Honoka'a, Hawai'i: P. Quentin Tomich. 2008.
- Tomich, P. Quentin. and Momi Naughton. "Memories" (Botelho Family History). n.d.
- "Training Ship Here on Visit." *Hilo Tribune-Herald.* June 6, 1937: 6: 6.
- United States Bureau of the Census 1900. Department of Commerce, Bureau of the Census. *The Twelfth Decennial Census of the United States, Census of Population, 1900.*

United States Department of the Interior
National Park Service / National Register of Historic Places Registration Form
NPS Form 10-900

OMB No. 1024-0018

### M.S. Botelho Building and Garage

Name of Property

Hawai'i, Hawai'i
County and State

- United States Bureau of the Census 1910. Department of Commerce, Bureau of the Census. *The Thirteenth Decennial Census of the United States, Census of Population, 1910.*
- United States Bureau of the Census 1920. Department of Commerce, Bureau of the Census. *The Fourteenth Decennial Census of the United States, Census of Population, 1920.*
- United States Bureau of the Census 1930. Department of Commerce, Bureau of the Census. *The Fifteenth Decennial Census of the United States, Census of Population, 1930.*
- United States Bureau of the Census 1940. Department of Commerce, Bureau of the Census. *The Sixteenth Decennial Census of the United States, Census of Population, 1940.*
- United States Bureau of the Census 1951. "Hawaii–Population of Cities, Towns, and Villages: 1950 and 1940." Department of Commerce, Bureau of the Census.
- United States Bureau of the Census 1961. Department of Commerce, Bureau of the Census. *The Eighteenth Decennial Census of the United States, Census of the Population: 1960.*
- United States Geological Survey. "Hawai'i, Island and County of Hawai'i, Honoka'a Quadrangle." Washington, D.C.: U.S. Department of the Interior. 1995.
- United States, Selective Service System. World War I Selective Service System Draft Registration Cards, 1917-1918. Washington, D.C.: National Archives and Records Administration. M1509, 4,582 rolls. Imaged from Family History Library microfilm.
- United States Social Security Administration. *Social Security Death Index, 1935-2014* Provo, UT, USA: Social Security Administration. *Social Security Death Index, Master File*. Social Security Administration. [database on-line].
- "Vote is Urged When Polls Open Tomorrow." *Hilo Tribune-Herald.* October 7, 1927. *West Hawai'i Today*. January 15, 1989. p2, c1.
- Who's Who of the Island of Hawaii Vol. I. L.C. Newton, Editor. Hilo, Hawaii: John A. Lee Publisher. 1939.
- Williamson, A.J. "Plan of the North Western Part of Hamakua, Hawaii Showing Honokaa and Pacific Sugar Mill Plantations and the Hamakua Upper and Lower Ditches." Government Survey Registered Map No. 2640. Hilo: A.J. Williamson, C.E., May, 1909.

### Previous documentation on file (NPS):

	preliminary determination of individual listing (36 CFR 67) has been requested
	previously listed in the National Register
	_previously determined eligible by the National Register
	_designated a National Historic Landmark
	recorded by Historic American Buildings Survey #
	recorded by Historic American Engineering Record #
	recorded by Historic American Landscape Survey #
-	
Prin	nary location of additional data:
X	State Historic Preservation Office
	Other State agency

United States Department of the Interior National Park Service / National Register of Historic Places Registration Form NPS Form 10-900 OMB No. 1024-0018

M.S. Botelho Building and Garage Name of Property		Hawaiʻi, Hawaiʻi County and State
Federal agency X Local government X University (of Hawai'i) Other Name of repository:  Historic Resources Survey Number	(if assigned):	
1. Geographical Data  Acreage of Property1.051607		
Use either the UTM system or latitude  Latitude/Longitude Coordinates  Datum if other than WGS84:	/longitude coordinates	
(enter coordinates to 6 decimal places)  1. Latitude:	Longitude:	
2. Latitude:	Longitude:	
3. Latitude:	Longitude:	
4. Latitude:	Longitude:	

United States Department of the Interior
National Park Service / National Register of Historic Places Registration Form
NPS Form 10-900

OMB No. 1024-0018

### M.S. Botelho Building and Garage

Name of Property

<u>Hawaiʻi, Hawaiʻi</u> County and State

Or UTM References Datum (indicated on USGS	map):	
NAD 1927 or [	x NAD 1983	
1. Zone: 5Q	Easting: 242130.11	Northing: 2222094.19
2. Zone:	Easting:	Northing:
3. Zone:	Easting:	Northing:
4. Zone:	Easting:	Northing:

### **Verbal Boundary Description** (Describe the boundaries of the property.)

The property is a parallelogram containing parcels 1-4, 13-16 of the Spencer Tract, now listed on the State and Country records as Tax Map Key (3) 4-5-006: 014. The perimeter dimensions are as follows: starting at the southeast corner, moving clockwise, 203.11 feet fronting Māmane Street; 242.53 feet on the Waipi'o side; 182.08 feet on the *makai* side; and 249.07 on the Hilo side.

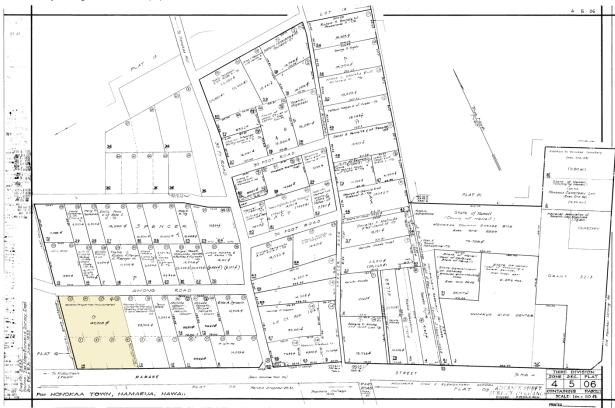
Name of Property

Hawai'i, Hawai'i
County and State

### **Boundary Justification (Explain why the boundaries were selected.)**

These have been the historic property boundaries since 1921.

Tax Map Key number (3) 4-5-06: 014



### 2. Form Prepared By

name/title: Ross W. Stephenson, PhD and Laura Ruby MA and MFA
organization: Historic Honoka'a Project
street & number: 38 South Judd Street, Unit 24B
city or town: Honolulu state: Hawai'i zip code: 96817
e-mail\_rwaylands808@aol.com
telephone: (808) 679-9060-cell
date: September 9, 2017

Name of Property

<u>Hawaiʻi, Hawaiʻi</u> County and State

#### **Additional Documentation**

Submit the following items with the completed form:

- Maps: A USGS map or equivalent (7.5 or 15 minute series) indicating the property's location.
- **Sketch map** for historic districts and properties having large acreage or numerous resources. Key all photographs to this map.
- Additional items: (Check with the SHPO, TPO, or FPO for any additional items.)

#### **MAPS**

### M.S. Botelho Building and Garage Map Table

1	Ca.1906	Island of Hawai'i map: Honoka'a area of significance demarked by the red rectangle—Walter E. Wall, Surveyor.
2	1983	USGS Honokaa Quad Honokaa Quad showing Honoka'a Town on the Hāmākua Coast of the Island of Hawai'i.
3	1983	Honokaa USGS Quadrangle Map cropped.
4	1995	USGS Honokaa Quad Honokaa Quad showing Honoka'a Town on the Hāmākua Coast of the Island of Hawai'i.
5	1995	USGS Honoka'a Quad showing the M.S. Botelho Building and Garage in its current location.
6	2014	Honoka'a street map demarking the current M.S. Botelho Building and Garage.
7	1995	7. 1995 USGS Honoka'a Quad map showing the approximate location of the M.S. Botelho Building and Garage in Honoka'a Town in Papa'anui Ahupua'a shown in red.

<u>Hawaiʻi, Hawaiʻi</u> County and State

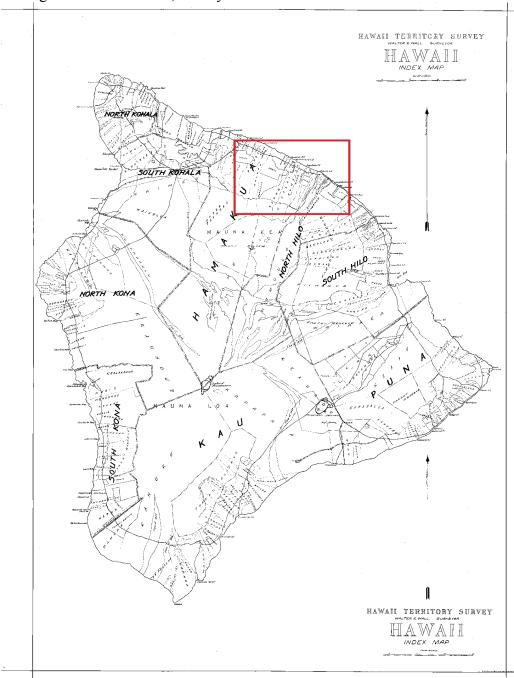
Name of Property

		Historic Maps showing the M.S. Botelho Building and Garage
	1879	Historic Reg0335 HGS map showing the approximate location of the M.S. Botelho Building and Garage in Grant 2465 in Papa'anui Ahupua'a.
9	1904	Historic Honoka'a area map (Reg2267WIDE)—Charles Dove C.E. with the approximate location M.S. Botelho Building and Garage.
10	1914	Historic Honoka'a Town Sanborn Fire Insurance map with the M.S. Botelho Building and Garage business in its earliest "downtown" location outlined in green.
11	1914	Historic Honoka'a Town Sanborn Fire Insurance map with 1955 updates (note the tracing paper overlays) showing the "uptown" M.S. Botelho property demarked in red.
12	1932	(3) 4-5 Tax Map showing the whole Historic Honoka'a Town with the M.S. Botelho Building and Garage in tan color.
13	1935	4-5-: 006 014 County tax map showing the M.S. Botelho Building and Garage site depicted in tan color (this map also locates the Spencer Tract).
14	1925 to 1941	Composite Historic Honoka'a Town Map (Sheet 2) created by Toshio Harunaga demarking the M.S. Botelho Building and Garage in red outline.
14	2012	Composite Historic Honoka'a Town Map (Sheet 4) created by Eric Paiva demarking the M.S. Botelho Building and Garage in red outline.
15	2016	Historic Honoka'a Town building map showing the M.S. Botelho Building and Garage in contrasting tan color.
16	2017	Honoka'a, HI 96727—M.S. Botelho Building and Garage on Google Map outlined in red.

Name of Property

<u>Hawaiʻi, Hawaiʻi</u> County and State

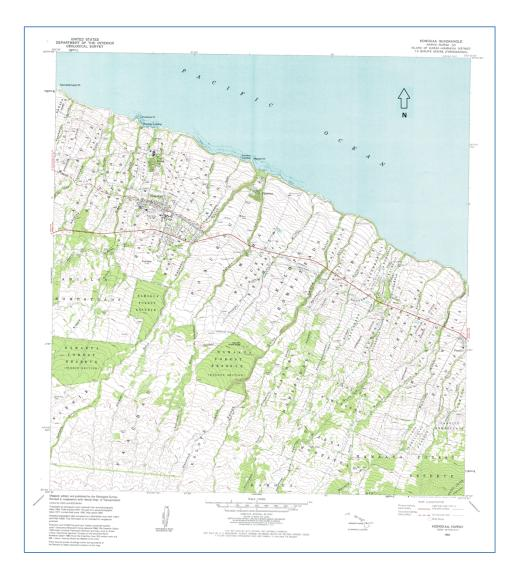
1. Ca.1906 Island of Hawai'i map: Honoka'a area of significance demarked by the red rectangle—Walter E. Wall, Surveyor.



Name of Property

<u>Hawaiʻi, Hawaiʻi</u> County and State

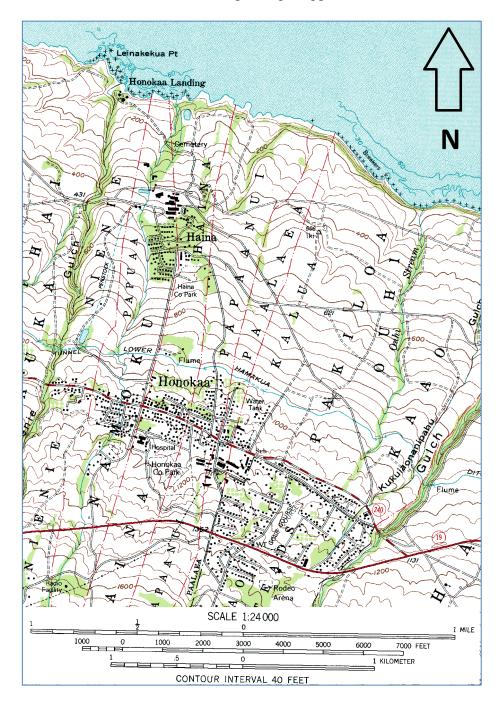
2. 1983 Honokaa USGS Quadrangle showing Honoka'a Town on the Hāmākua Coast of the Island of Hawai'i.



ge <u>Hawaiʻi, Hawaiʻi</u> County and State

Name of Property

### 3. 1983 Honokaa USGS Quadrangle Map cropped.



<u>Hawaiʻi, Hawaiʻi</u> County and State

Name of Property

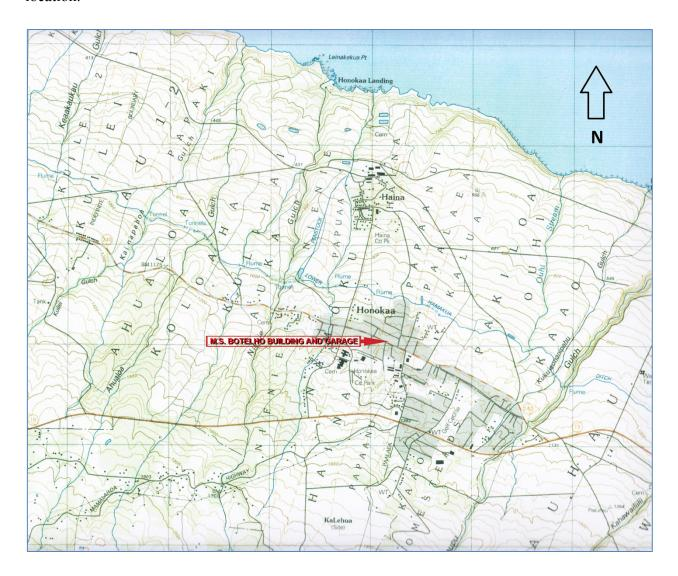
4. 1995 USGS Honoka'a Quad Honokaa Quad showing Honoka'a Town on the Hāmākua Coast of the Island of Hawai'i.



<u>Hawaiʻi, Hawaiʻi</u> County and State

Name of Property

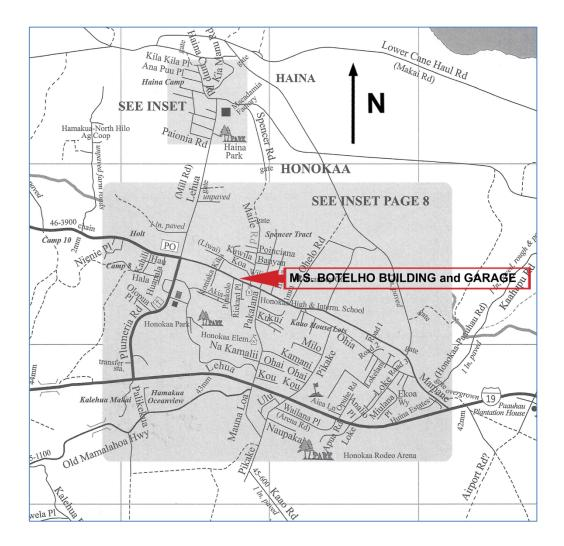
5. 1995 USGS Honoka'a Quad showing the M.S. Botelho Building and Garage in its current location.



Hawaiʻi, Hawaiʻi County and State

Name of Property

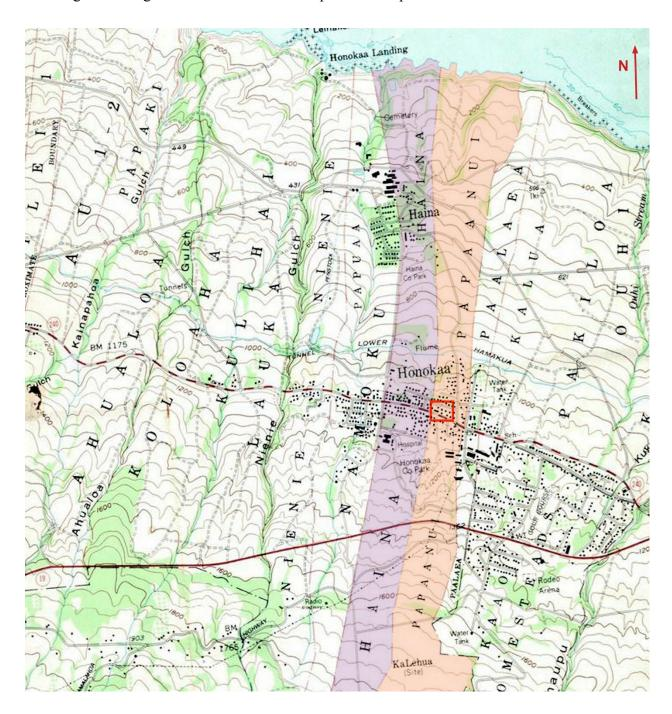
6. 2014 Honoka'a street map demarking the M.S. Botelho property.



# M.S. Botelho Building and Garage Name of Property

<u>Hawaiʻi, Hawaiʻi</u> County and State

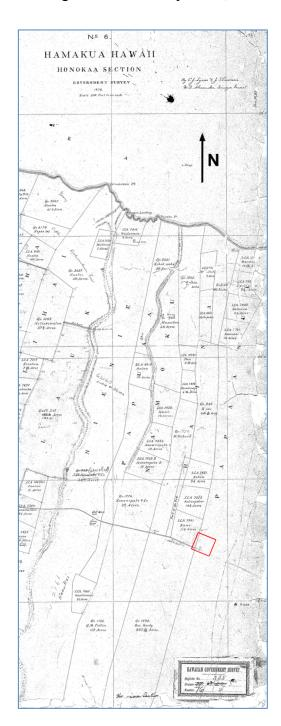
7. 1995 USGS Honoka'a Quad map showing the approximate location of the M.S. Botelho Building and Garage in Honoka'a Town in Papa'anui Ahupua'a in red.



<u>Hawaiʻi, Hawaiʻi</u> County and State

Name of Property

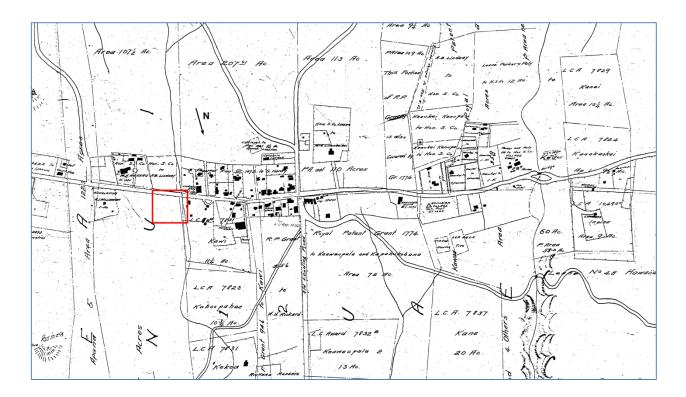
8. 1879 Historic Reg0335 HGS map showing the approximate location of the M.S. Botelho Building and Garage Grant 2465 to Olepau, Kaiaokioki and Paakiki demarked in red. The building location is in Papa'anui, Hāmākua.



# M.S. Botelho Building and Garage Name of Property

<u>Hawaiʻi, Hawaiʻi</u> County and State

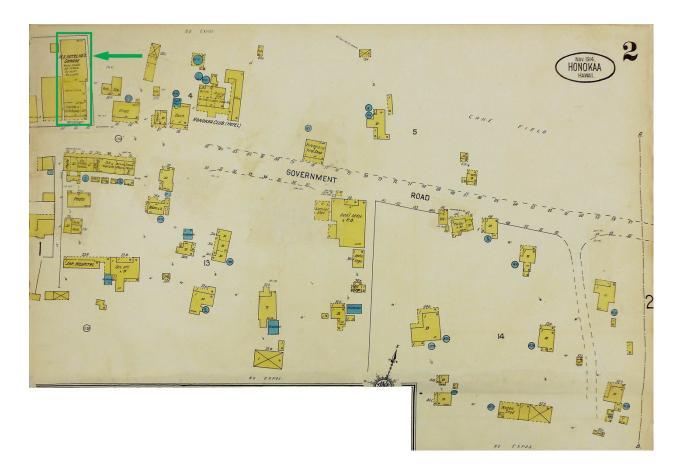
9. 1904 Historic Honoka'a area map (Reg2267WIDE)—Charles Dove C.E. with the approximate original location of the M.S. Botelho Building and Garage demarked in red.



<u>Hawaiʻi, Hawaiʻi</u> County and State

Name of Property

10. 1914 Historic Honoka'a Town Sanborn Fire Insurance map with the M.S. Botelho Garage business in its earliest "downtown" location outlined in green.



<u>Hawaiʻi, Hawaiʻi</u> County and State

Name of Property

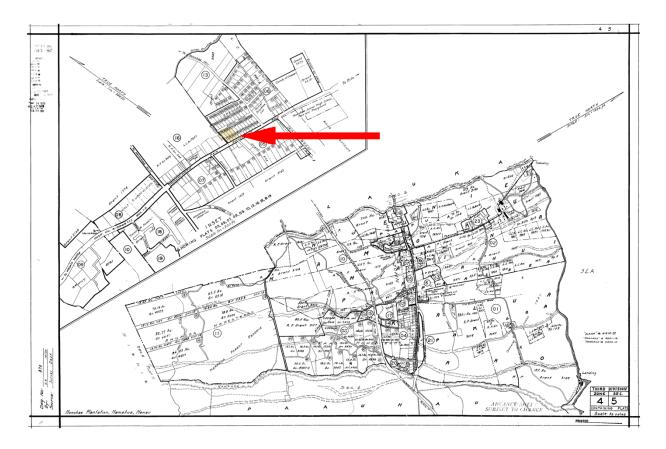
11. 1914 Historic Honoka'a Town Sanborn Fire Insurance map with 1955 updates (note the tracing paper overlays) showing the M.S. Botelho "uptown" property demarked in red.



<u>Hawaiʻi, Hawaiʻi</u> County and State

Name of Property

12. 1932 (3) 4-5 Tax Map showing the whole Historic Honoka'a Town with the M.S. Botelho Building and Garage in tan color.



Name of Property

<u>Hawaiʻi, Hawaiʻi</u> County and State

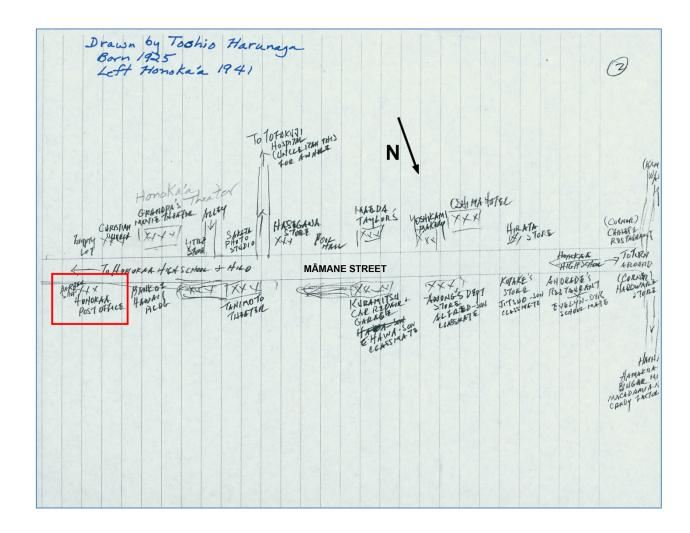
13. 1935 4-5-: 006 014 County tax map showing M.S. Botelho Building and Garage depicted in tan color. (This map also locates the Spencer Tract.)



Hawai'i, Hawai'i
County and State

Name of Property

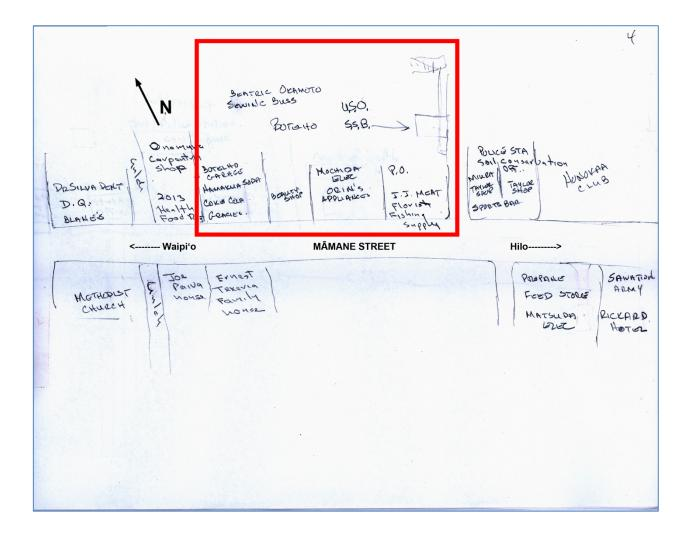
14. 1925 to 1941 Historic Honoka'a Town (map sheet 2) created by Toshio Harunaga demarking the M.S. Botelho Building and Garage.



Hawai'i, Hawai'i
County and State

Name of Property

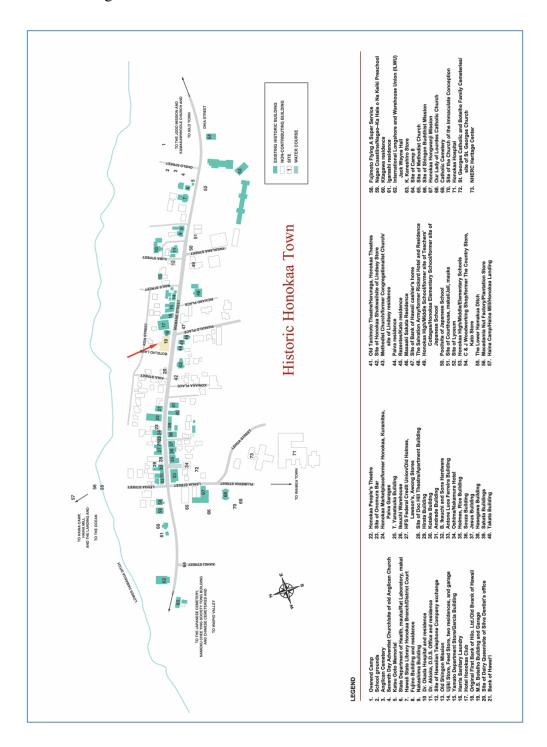
15. 2012 Composite Historic Honoka'a Town Map (Sheet 4) created by Eric Paiva demarking the M.S. Botelho Building and Garage in red.



<u>Hawaiʻi, Hawaiʻi</u> County and State

Name of Property

16. 2016 Historic Honoka'a Town building map showing the M.S. Botelho Building and Garage in contrasting tan color.



# M.S. Botelho Building and Garage Name of Property

Hawai'i, Hawai'i
County and State

17. 2017 Honoka'a, HI 96727—M.S. Botelho Building and Garage on Google Map outlined in red.



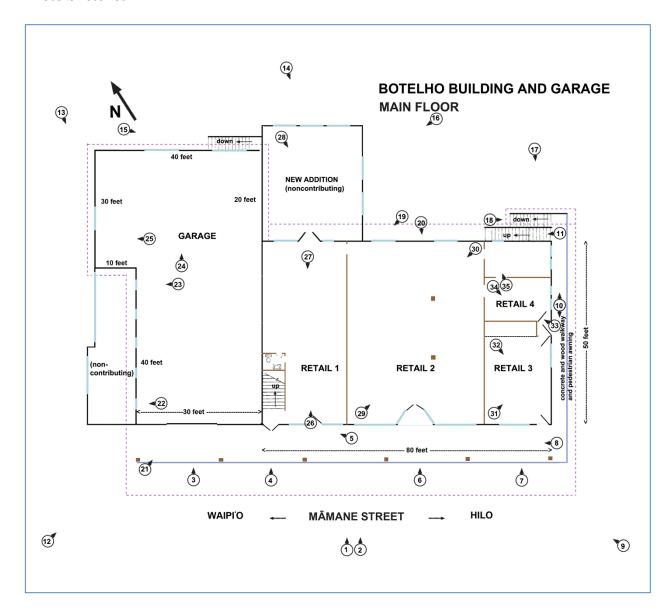
#### **Photographs**

Submit clear and descriptive photographs. The size of each image must be 1600x1200 pixels (minimum), 3000x2000 preferred, at 300 ppi (pixels per inch) or larger. Key all photographs to the sketch map. Each photograph must be numbered and that number must correspond to the photograph number on the photo log. For simplicity, the name of the photographer, photo date, etc. may be listed once on the photograph log and doesn't need to be labeled on every photograph.

Name of Property

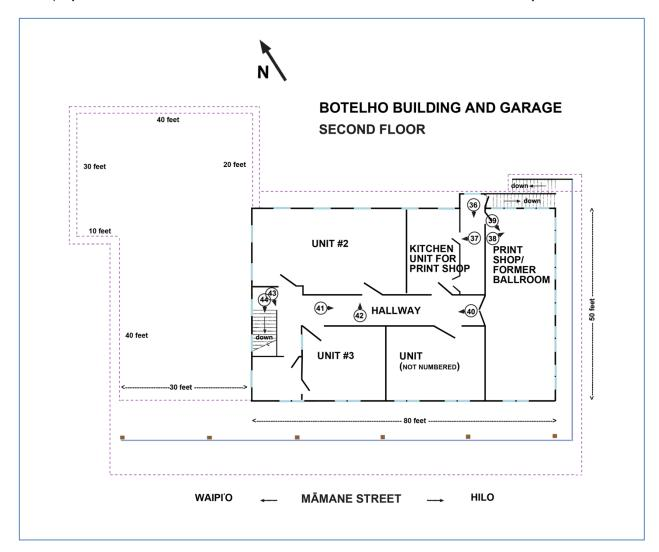
<u>Hawaiʻi, Hawaiʻi</u> County and State

#### **Photo Sketches**



Name of Property

<u>Hawaiʻi, Hawaiʻi</u> County and State



#### **Photo Log**

Name of Property: M.S. Botelho Building and Garage

City or Vicinity: Honoka'a

County: Hawai'i State: HI

Photographers: Laura Ruby, Monica Bacon, Joan Harper, Carol Stephenson

Dates Photographed: 2014-2017

United States Department of the Interior National Park Service / National Register of Historic Places Registration Form NPS Form 10-900 OMB No. 1024-0018

# M.S. Botelho Building and Garage

Name of Property

Hawai'i, Hawai'i County and State

Location of Original Digital Files: Ross W. Stephenson

38 Judd Street, 24B, Honolulu HI 96817

Job# Historic and Architectural Resources of Honoka'a

Description of Photograph(s) and number, include description of view indicating direction of camera:

Photo #1 (HI Hawai'iCounty M.S. Botelho Building and Garage 0001) Māmane Street façade (*mauka* side), camera facing north-northeast Photographer: Laura Ruby

1 of 44.

Photo #2 (HI Hawai'iCounty M.S. Botelho Building and Garage 0002) Māmane Street façade (mauka side), camera facing north-northeast Photographer: Laura Ruby

2 of 44

Photo #3 (HI Hawai'iCounty M.S. Botelho Building and Garage 0003) Māmane Street façade (mauka side), Waipi'o-side garage bay, camera facing north-northeast Photographer: Laura Ruby

3 of 44

Photo #4 (HI Hawai'iCounty M.S. Botelho Building and Garage 0004) Māmane Street façade (mauka side), second floor entrance bay, camera facing north-northeast Photographer: Joan Harper

4 of 44.

Photo #5 (HI Hawai'iCounty M.S. Botelho Building and Garage 0005) Māmane Street façade (mauka side), retail 1 entrance bay, camera facing north Photographer: Laura Ruby

5 of 44

Name of Property

Hawai'i, Hawai'i
County and State

Photo #6 (HI\_Hawai'iCounty\_M.S. Botelho Building and Garage\_0006)

Māmane Street façade (*mauka* side), retail 2 entrance bay, camera facing north-northeast Photographer: Laura Ruby

6 of 44.

Photo #7 (HI\_Hawai'iCounty\_M.S. Botelho Building and Garage\_0007)
Māmane Street façade (*mauka* side), retail 3 entrance bay, camera facing north-northeast
Photographer: Monica Bacon

7 of 44

Photo #8 (HI\_Hawai'iCounty\_M.S. Botelho Building and Garage\_0008)
Māmane Street façade (*mauka* side), covered lanai, camera facing north-northwest
Photographer: Laura Ruby

8 of 44.

Photo #9 (HI\_Hawai'iCounty\_M.S. Botelho Building and Garage\_0009) Māmane Street and Hilo-side façades, camera facing south-southwest Photographer: Laura Ruby

9 of 44.

Photo #10 (HI\_Hawai'iCounty\_M.S. Botelho Building and Garage\_0010) Hilo-side covered walkway, cameras facing south-southwest and north-northeast Photographer: Laura Ruby

10 of 44.

Photo #11 (HI\_Hawai'iCounty\_M.S. Botelho Building and Garage\_0011)
Detail: *Makai*-side stairs from Hilo-side covered walkway to second floor entrance, camera facing north north-west

Photographer: Monica Bacon

Name of Property

Hawai'i, Hawai'i
County and State

Photo #12 (HI\_Hawai'iCounty\_M.S. Botelho Building and Garage\_0012)
Māmane Street Waipi'o-side façades, camera facing east
Photographer: Laura Ruby

12 of 44.

Photo #13 (HI\_Hawai'iCounty\_M.S. Botelho Building and Garage\_0013) Waipi'o-side façade (oblique angle), camera facing south-southwest Photographer: Joan Harper

13 of 44.

Photo #14 (HI\_Hawai'iCounty\_M.S. Botelho Building and Garage\_0014) *Makai* façade, camera facing south
Photographer: Joan Harper

14 of 44.

Photo #15 (HI\_Hawai'iCounty\_M.S. Botelho Building and Garage\_0015) Detail: *Makai* façade stairs (noncontributing), camera facing south-southeast Photographer: Laura Ruby

15 of 44.

Photo #16 (HI\_Hawai'iCounty\_M.S. Botelho Building and Garage\_0016) Detail: *Makai* façade addition (noncontributing), camera facing west Photographer: Monica Bacon

16 of 44.

Photo #17 (HI\_Hawai'iCounty\_M.S. Botelho Building and Garage\_0017) Detail: *Makai* façade stairs, camera facing south-southwest Photographer: Laura Ruby

Name of Property

Hawai'i, Hawai'i
County and State

Photo #18 (HI\_Hawai'iCounty\_M.S. Botelho Building and Garage\_0018)

Detail: Makai façade stairs, camera facing east-southeast

Photographer: Monica Bacon

18 of 44.

Photo #19 (HI Hawai'iCounty M.S. Botelho Building and Garage 0019)

Detail: Makai rear façade-understory, camera facing west-southwest

Photographer: Laura Ruby

19 of 44.

Photo #20 (HI\_Hawai'iCounty\_M.S. Botelho Building and Garage\_0020)

Detail: *Makai* rear façade-understory (cast concrete foundation visible in the rear), camera facing south-southwest

Photographer: Laura Ruby

20 of 44

Photo #21 (HI Hawai'iCounty M.S. Botelho Building and Garage 0021)

Detail: Māmane Street façade garage retail space (*mauka* side), garage sliding door entrance, camera facing northeast

Photographer: Joan Harper

21 of 44.

Photo #22 (HI\_Hawai'iCounty\_M.S. Botelho Building and Garage\_0022)

Interior detail: garage retail space, office door leading to a small single story enclosure, camera facing west

Photographer: Laura Ruby

Name of Property

Hawai'i, Hawai'i
County and State

Photo #23 (HI\_Hawai'iCounty\_M.S. Botelho Building and Garage\_0023)

Interior detail: garage retail space, camera facing west

Photographer: Laura Ruby

23 of 44.

Photo #24 (HI Hawai'iCounty M.S. Botelho Building and Garage 0024)

Interior detail: garage retail space (see also p. 32) for automobile pulley mechanism), camera facing northeast

Photographer: Laura Ruby

24 of 44.

Photo #25 (HI\_Hawai'iCounty\_M.S. Botelho Building and Garage\_0025) Interior detail: garage retail space floorboards, camera facing west

Photographer: Laura Ruby

25 of 44

Photo #26 (HI\_Hawai'iCounty\_M.S. Botelho Building and Garage\_0026) Interior details: Waipi'o-side retail space, camera facing northeast

Photographer: Laura Ruby

26 of 44.

Photo #27 (HI\_Hawai'iCounty\_M.S. Botelho Building and Garage\_0027) Interior detail: noncontributing area of Waipi'o-side retail space, camera facing southwest Photographer: Laura Ruby

27 of 44.

Photo #28 (HI\_Hawai'iCounty\_M.S. Botelho Building and Garage\_0028) Interior detail: noncontributing area of Waipi'o-side retail space, camera facing south Photographer: Laura Ruby

Name of Property

Hawai'i, Hawai'i
County and State

Photo #29 (HI\_Hawai'iCounty\_M.S. Botelho Building and Garage\_0029) Interior detail: center retail space, camera facing east-northeast Photographer: Laura Ruby

29 of 44.

Photo #30 (HI\_Hawai'iCounty\_M.S. Botelho Building and Garage\_0030) Interior detail: center retail space, camera facing west-southwest Photographer: Laura Ruby

30 of 44.

Photo #31 (HI\_Hawai'iCounty\_M.S. Botelho Building and Garage\_0031) Interior detail: Hilo-side retail space, camera facing east-northeast Photographer: Carol Stephenson

31 of 44.

Photo #32 (HI\_Hawai'iCounty\_M.S. Botelho Building and Garage\_0032) Interior detail: Hilo-side retail space, camera facing south Photographer: Laura Ruby

32 of 44.

Photo #33 (HI\_Hawai'iCounty\_M.S. Botelho Building and Garage\_0033) Interior detail: *makai* Hilo-side retail space, camera facing north-northwest Photographer: Laura Ruby

33 of 44.

Photo #34 (HI\_Hawai'iCounty\_M.S. Botelho Building and Garage\_0034) Interior detail: *makai* Hilo-side retail space, camera facing south Photographer: Laura Ruby

Name of Property

Hawai'i, Hawai'i
County and State

Photo #35 (HI\_Hawai'iCounty\_M.S. Botelho Building and Garage\_0035) Interior detail: *makai* Hilo-side retail space, camera facing north Photographer: Laura Ruby

35 of 44.

Photo #36 (HI\_Hawai'iCounty\_M.S. Botelho Building and Garage\_0036) Interior detail: second floor Hilo-side hallway, camera facing northeast Photographer: Laura Ruby

36 of 44.

Photo #37 (HI\_Hawai'iCounty\_M.S. Botelho Building and Garage\_0037) Interior detail: second floor Hilo-side kitchen and storage room, camera facing west-northwest Photographer: Laura Ruby

37 of 44.

Photo #38 (HI\_Hawai'iCounty\_M.S. Botelho Building and Garage\_0038) Interior detail: second floor retail space (print shop), camera facing west Photographer: Laura Ruby

38 of 44.

Photo #39 (HI\_Hawai'iCounty\_M.S. Botelho Building and Garage\_0039) Interior detail: second floor retail space (print shop), camera facing south Photographer: Monica Bacon

39 of 44.

Photo #40 (HI\_Hawai'iCounty\_M.S. Botelho Building and Garage\_0040) Interior detail: second floor Waipi'o-side hallway, camera facing northwest Photographer: Carol Stephenson

Name of Property

Hawai'i, Hawai'i
County and State

Photo #41 (HI\_Hawai'iCounty\_M.S. Botelho Building and Garage\_0041) Interior detail: second floor Waipi'o-side hallway camera facing southeast Photographer: Carol Stephenson

41 of 44.

Photo #42 (HI\_Hawai'iCounty\_M.S. Botelho Building and Garage\_0042) Interior detail: second floor Waipi'o-side hallway floor boards, camera facing northwest Photographer: Laura Ruby

42 of 44.

Photo #43 (HI\_Hawai'iCounty\_M.S. Botelho Building and Garage\_0043)

Interior detail: second floor Waipi'o-side hallway (interior window for ventilation and/or dance ticket sales), camera facing south

Photographer: Laura Ruby

43 of 44.

Photo #44 (HI\_Hawai'iCounty\_M.S. Botelho Building and Garage\_0044) Interior detail: second floor Waipi'o-side stairway exiting on Māmane Street, camera facing southwest

Photographer: Laura Ruby