Matsujiro Fujino Property

Name of Property

Hawai'i, Hawai'i County and State




PHOTOGRAPH: LAURA RUBY

An example of a milled girt/railing in a Fujino bedroom.

Matsujiro Fujino Property

Name of Property





Hawai'i, Hawai'i

County and State

PHOTOGRAPHS: LEFT: FUJINO LIVING ROOM CLOSET GIRTS; RIGHT: INTERNET IMAGES OF MILLED LUMBER RAILINGS

Linoleum Rugs

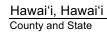
Linoleum rugs were a fashionable addition that dressed up the vernacular plantation Residence plank flooring. These rugs could easily be rolled up and transported. They had boarders that framed the central imagery. It is possible that these Residence items were acquired as a Fujino Store purchase. It is likely that these linoleum rugs were installed in 1939, as 1939 Japanese and English newspapers were found placed under the linoleum rugs to help level the floor.

Matsujiro Fujino Property

Name of Property



Some Fujino linoleum patterns.





PHOTOGRAPHS: LAURA RUBY





PHOTOGRAPHS: INTERNET IMAGES

Examples of this floor covering in 1927: Armstrong advertised its Genuine Cork Linoleum Rugs in "This Old House Online."

Name of Property

Hawai'i, Hawai'i County and State



PHOTOGRAPHS: INTERNET IMAGES

Left: James C Massey Archives linoleum pattern internet images; Right: Linoleum Pattern 19 from Spicher and Company internet images.

People Fujino Family

Matsujiro Fujino was born in Chugoku region, city of Hiroshima, Japan in 1881. He immigrated to Hawaii on February 8, 1906 aboard the *Doric*. The steerage passenger manifest lists him as a 24-year-old, unmarried farm laborer headed to Honoka'a (*Passenger Lists of Vessels 1900-1954*). Matsujiro, like so many before him signed a three-year contract to work on the Honoka'a Sugar Plantation.

Hawai'i, Hawai'i County and State

Name of Property

I Permission and Connector and Cabler		and the second	BALCON, C	ABIN, AND STE THIS SHI	ERAGE ALIE				ESTED.				List H	(4)
LIST	OR MANIF	EST OF AL	EN PASSE	NGERS F	OR THE	U.S. IN	IMIGR/	ATION (OFFICER AT PORT OF	ARI	RIV	AL.	al.	
Jo Required by the regula	.0	. Offic	cer of any vessel ha	aving such pass	sengers on bo	ard upon arr	ival at a po	rt in the U			by the	a Com	manding	
y	S. S. helo	ues	ailing from yok	ohaina	Jan	10, 1906	Arriving at	Port of 1	Konohike , Fab 8 ,	1906				
No.	Age. Married	Calling Able to- N	tionality	Last Residence.		Whether	Whether in	Whether ever	16	17 Every in prime	10	19	20 21	of Deformed
on NAME IN FULL.	Yrs. Mon. Smile. Oo	or (Cour	try of which *Race or People. or subject.)	(Last permanent resi- dence, Country and City or Town.)	(State.	having By when a ticket to was such final destination.		before in the United States; and if so, when and where?	Whether going to join a relative or friend; and if no, what relative or friend, and his name and complete address.	or institution for care and forgationand of the inspec- to the property by charity of the provided of the first of the provided of the provided of the provided of the first of the provided of the provided of the provided of the first of the provided of the provided of the provided of the first of the provided of the prov	a Polyg-	Whether 72	Health, Mental ar	Crippled. Nature, leng
1 Makupin Fujino	14.9 m 20 %	tour youges Ja	ран Јараш	Il yer numa	Konolulu	yes July	1 AD	/ p.c. /	ис	40	no	kc 1	10 Head	
2 Nikoichi Jachikau		teast in year	. 0 .	, Kingamolo	1. 0	- 1.4	1000	1 mg 1	1 10	10	20	he i	no door	
" Ochiji Sakamoto		hand milles	· · .	Kughensomund	1.	· 14	35	120 0	1 10	200	110	20 1	no stoo	
Kaluga Mosida	14 4 m yes la	hand the seo /	5030 11-238 Swath 4434	Jaypuign nue	disimise .	wines Silf	100	1 10 1	no	140	40	14 7	u good	
Jettaku Marda	1.1	arm 1 1	. Howing its		. Hen 420	7 syo delf	200	po 1	1 10	20	ho	20 2	no Voor	
6 Weita Nac		tout yedge		Kutino mus	1.	· Jul	125	200 4	1 ho	ho	no	no 1	us Slood	
4 Ringo Dodoki	33 5 no 10	tont you you /			1.	· July	1000	1, 20 3	ho	to	ho	710 1	us ford	*
3 Myroshi Mainan	16 H ~ no lay	and Mon you /		14090	1.	· Jul	120	1 ye J	1 20	248	ko	110 1	no blood	*
& Ausajiro Jujila	25 - 20 1	tent yes yol 1	·	Horaus mur	-V/·	· Jelf	600	1 20 2	1 20	he	100	10 1	no block	
10 Juntan Ogawa	· · · · · · · · · · · · · · · · · · ·	hant yought	1	Baican nur		not show	150	1 14 7	240	fee	10	116 3	no boog	4
W Trungino Chimas	a 18 - no fa		10 RO 1-94-37 -11083 240 .	Signi unosa	V/.	, Jul	6200	1 20 1	1 20	100	100	10 1	n Vood	. 1
12 Kola Sigemura	Boy no ta	tout you you		Horato Mara	1.	, Jef	600	1 20 1	1 20	20	14	\$10 1	no blood	,
his Moroiche Hotoke	10 1	band the no /		Loyama kun	1.	· Jul	1250	1/200	1 RO	20	20	110 1	no Vood	-
hi Meutaro Matsugana	17/ h	at 1 1			1.	, self		24	1- 10	240	71	200 \$	10 2000	, 1
Jaiichi Kusaishi	17 2	april her the			11'	· Jul	100	1 10 V	the	20	no	10 . *	a grog	
15 decelhin yamamoto	1. 1.	and my no /		Share more	V ·	· Jey	36	20. V	no	14	40	20 1	no Voca	
ti Julano Cakahari	33 6 20 90 1	band In no 1		kula kura	11:	, Jug	000	no V	1 10	20	100	20 :	na Doon	(
Kanjino Yamamoto	L	hand her mi			V/.	" Jel	A 1	1/20 2	1 200	10	110	ho i	no Good	
In Michi Sinitaku	/ /	tant the m /			11.	. July	1250	1 10/	1 100	ki	ho	10 1	us Viroc	(
2 Ookunotake Matumo	A. U. to	boun the no i	1	linus hun	Vy.	· Jelf	107	1 no -	1 40	7 20	80	no +	o yrod	
21 Jacque Cake	1111	tout the of 1	·	Kamuyawa wurd	V/·	. Jelf	17 000	/no 7	1 10	ho	80	** 1	no Viroq	
fistiche Sujimoto	1833 ~ HI Va	tout to no 1		yriaeta mon	V/ ·	. Jelf	has	1/ 10 0	10	10	**	10 1	no Voto	
Kichiber Misi	sall a no The	atus the the 1	·	Budanimuna.	11.	. Jul	A. 19	I no t	1 110	240	14	10 1	no Vood	0
2 Sinkichi Sakamote	1 1 1	and no no 1	, 1000 ·	Curtilini much	v.	· July	3.22	pro 1	140	10	340	260 1	no Vrac	ę.
& Juchiso Konioto	4	hour ye ye 1		Hitone une	V/·	· Jul	10ª	1 no 1	1- 10	10	10	200 1	no Doog	1
Sunao Mugabe	198 - 20 1	have the ne I		Ichino una	V .	· Jul	Beal	1 pm 1	/ 20 .	-110	200	20	no bood	
Motokichi Kingota	18-1 m 1/2	hand the the /		migalarchi	1/.	. Jul	2.21	1 no of	1 20	40	ka	**	no you	P
Chunchachi fichuda	the I To	bout the no /	-	Nakoyana un	1 /	" Jul	225	1 20 1	1, 10	14	**	10 1	no Wood	1
y densiro Halanabe	1	hand the to f	Stipte good Barta ad	Nose mach	11	. Jul	100	1/10 1	to	- 10	110	20 1	us Block	1
10 Jengo Vamamoto	- 26 4 to the flat	hand the the		Mignachine	hi V.	. Sil	1-	1 200	14	20	Ro	10	A Dea	l
THE DES PRODUCES THEN N	30/30/ 3	2/15				/	\$ 224.	a sizesta			-	1.15	1.1.4	1

1906 ship manifest showing those traveling in steerage.

Hiroshima ken-born Kise, age 22, arrived from Japan on January 23, 1907 aboard the *Siberia* (*Passenger Lists of Vessels 1900-1954*), and by 1910, 30-year-old Matsujiro and his 25-year-old wife had one-year-old daughter Shigeko (*Bureau of the Census, 1910*).

He turned to commercial activity, and is listed in the commercial directories from 1910, 1912 and 1914 as a "confectioner" (Husted's Directory Co.'s *Directory of Honolulu and the Territory of Hawai'i*, 1910, p. 673; 1912, p.792) with the 1914 listing including "watchmaker" in Honoka'a (*Polk-Husted Directory* 1914, p. 772). By 1919 he is listed as "Fujino M general store" (*Polk-Husted Directory* 1919, p. 912) and this listing continues for 1920, 1921, and 1922 (*Polk-Husted Directory* 1920; p. 961; p. 1004; 1045). The 1920 census reveals that the family was now composed of 37-year-old Matsujiro, 34-year-old Kise, 10-year-old Shigeko, 8-year-old Masako, and almost 3-year-old Takeko. Matsujiro is identified as a merchant in dry goods, while Kise is identified as a baker in a cake/bake shop (*Bureau of the Census*, 1920). By 1923, the commercial directory listing includes "General Merchandise, Dry Goods, Groceries, Tobacco and Cold Drinks" (*Polk-Husted* 1923, p. 1099). He held his business in a location other than the

Name of Property

Hawai'i, Hawai'i County and State

Fujino property until 1925, when he purchased the lot from entrepreneur Manki Harunaga, and built the Store and Residence.

	Na	me of i	astitution Chart came of institution, if any, and indicate the line	to on which the copter are	a made. For	Instructions)	/			POPULATIO	N-HAW	AII	Enumerate	by me on ay	ril 6 , 1930,	Richas		· /		merd
3	LACE OF	BODE	NAME	1	TENURE	PERSONAL DESCRIPTION	EDECATION		PLACE OF BIRTH		MOTHER TON	UE OR NATIVE FOREIGN BORN	CITIZENSNIP, E	c	OCCUPATION AND INDUSTR	IY	T	UNEMPLOY	MENT	Г
1	Horas Co olina de la colina de	a han	of each person whose place of abode on April 1, 1930, was in this family	RELATION	7 27	11	Affected school or outloop any time score Sept. 1.003	Place of birth of each per	rson enumerated, and of h	is or her parents. If born ry. If of foreign birth, s now situated	Language makes in	CODE	H .	CCUPAT	ION ENDESTRY	CODE	Down the	tak f	ODE I MA MC	Num bet r
	Go citing her	a ordey	Ester surname first, then the given maps and middle mittal, if any Induide every person being on April 1, 1930. Onit	Relationship of this person to the bead of the family	a sur	13	the second				Language apoken in bono below coming to Hawaii or the United States	(For office tas only. Do not write in these columns)	ALL	in res	n porticular Industry or business, as pile Accesses, ple connerg, dry produce after, etc. super-conse plantation,	teres	Part and a state of the state o	at of a pab?	CODE Has bec (for many weights has offer of a mot of a only) pb?	a bei
ž.	2	Sea A	children barn sinter April 1, 1000	-	1 1	1 10 11 12		PERSON	PATHER	MOTHER	In	A B C	19 20	() ()		oduna) (
,			Lateno	bon		Ad 0.1 25 6	24	24	Japan			123390		none						-
2	5	\$ 75	yamanaka, matentaro	Head 1	0 1	M 94 45 M E 94 35 M F 94 8 5	20 40	Japan	alian	Sapan	ladance	39.39 V	1907 al		ter House	OLX/ 4	440	20	_	
3		_	2 2ame	wife		F 35 M	nome	Japan .	Japan	apan	00	x2390		se Falende	us Tron home	e 8576 0	-		-	
4			- marryo	Daughter		FULL 85	Seo	Hawaii	Jepan	hawan		X2 391		none			-			
6			- yutaha	mother		MO4 472 5 ENG4 64 240	120 20	1 tawar	Jepan Jepan	Hawaii "	Japanese	39 39 1 39 39 V	1890 al.				1			
7	5	9 76	Genedres, Louis		OF	M 84 36 240	the un	howani	Partugal	Portugel	17	12310			una Lugar far	ac VIVV 4	44	no		
8		_	altert	for.		MOC 14 5	cy les	Hawan	Hastail	?tailai		X2		the north	00	_	1	-		
9		_	margaret	Daughter		FOC 11 5	ly yes		Harran	Hawaii.		x2		to none			-		-	1
0			Katherine	Daughter		FOC YS	les l	Haway	Hawaii	Hawaii		X2		none					-	
2			- ugner	Son		MOCILS		Hawaii	Hawan	Hawaii		X2		none		-	1			
3			- James	Ane		MAR -5 5	200	2 auni	HAWAG	Haway		X2-		none						
4	6	0 77	lie, Kinsichi	Thead	0 \$	M 901 47 M	he yes	Japan.	John	Japan	Jopanne			no Carpen	tu Thouse	06.81	0			
5			mitends	l'ante		F 0438 M M04 19 5	no ma	affan	Alian	fan	gojamen		1916 al		tu Thouse	N/V/ ·	1 111	14 .		⊢
7			- Kaneichi - zpechi	mother		Face 73 W	ho ye	gitterne.	Alian	Rayan	lafance	3939 V		to carpen	he prouse	04×14	1º	no		-
8	-	78	Unarka, Midelichi	Thead?	8	Mad 53 5	no no	0.1.	Chian	Japan	Vagarne			to Caspent	in House	OLXI L	dye.	20		
9		79	Kobayachi, Sadao		R	M 904 19 5 M 94 58 M	no yes	Mawai	Jugan	Ilelan	10	X2 390		yes chargen		06X14				
0	6	180	2 amara, 2homas H.		OF	M 94 58 M	noligeo	Japan	Joyan	Jopan	Japanece	3939V		a none			1			
1		2 81	- 2040	2kandi	1	FOR 55 M MIL 40 M	hige	Jepan	antugal	Bortugal)	Jefanere	39 39 Y	1898 Al		Puthi fel	. 94911	1	10 4		-
2		1	Cyprimo, Joseph	wife	10 14	F 04 30 M	Deala.	Hawan	Bostugal	Bortugal	1	X2 31 0 X2 31 0		40 Leacher	another site	~ 11114	10	-00		-
4			- agnes	Daughter		FAL INS	martin	7 Faway	7 tantai	Harran		X2		10 home						
5		-	- David	Lon		M0475	guo	Hawaii	Harran	Harray		X2	- 4	none						
6	- 6	3 82	Zamure, Homes	7tead	OM	M Gof 31 M	no que	1 tawan	Japan	Japan		X2390		40 Doctor	medical	92940	2			-
17		-	- mathilda Dorathy M.	Daughter		FALL 6 5	nours	new Jerely	Hawan	Hermany new grang	-	57130	1 1	He none_			-			H
9			- Deter	Daughter		Fit 4th 5	ko	Hawaii	Hawaii	newgersel		X2		Jurne			-			
10			- trulse	Daughter		F quite 2/2 5		Hawaii	Harri	new yersely		X2-		none			-			
1	1	4 83	mochida, Inichi	Thead 1	R	1 14 49 1	no yes	Japan	Japan	lafand	fapanere			to Fabrier	Lelyhometry			nd		
12		-	- Oichi	wife		F 94 48 M M 2419 5	mono	afan	Japan	Japan	fafance	39 39 V X2 39 0		10 deret		1 71 71	1 fe	10		
4		-	Sugare	Son		1 4 10 5			Johan	Japan	10	X2 370		us none	1 sugarday	7	V	ne		1
15		584	Oritchard, Joseph	Thead	x	4000 72 24	Declar	Canadachas	Areland	Ireland	English	00 43 V	lito nal	4. Luferin	todent Sdephone Comp	my 73714	1 1/10	no		
16	6	685		Thead !	DF	M 2 49 M	us he	Harrai	China	Vertugal.	0	X2 38 0			when dry good	1 3491 0	2		_	+
7			- hora	Leite		F OC 37 M Mainta 14 5			norway	Portugal.		X2 05 0		He none				-		
8	-		- nancy	Durghter		F sinte 11 5		Hawai .	Hawali	Hawaij		X2 X2		the none						-
0			- silbert	lou		M minte 8 5	lus /	Hawaii	Hawaii	Hawaii.		X2	1	home						t
11			Sure	Son		Maide 5 S Faile 7 5 S	no	Hawaii	7 tawaii	Hurry		X2		none		_				
2		119/	Ellenne	Daughter	1	Fait 27 5	20	Howait	Hawait	Itayay'	10.	X2	tind of	none		Is wall	-	-	_	-
3	6	1 86	Frijino, matanjiro	Wife Wife	074	M Joy 48 M	ke go	Japan	Japan	Japan	Hune	3939V 3939V		to Relait &	unter Dry goods	5 4 4/ 0	2			ł.
15			maarks	Deughter		FOR 14 M	indu	Marraii	Johan	agan	Maria	X2340		to none			T			L
6			Indeko	Daughter	-	E 4 13 5	ly lyes	Harran	Japan	Jepan		X2 390		the none						
2		_	- Kezutochi	1 Sec		1 4 8 5	year		Jefan	afan		X2 39 0		none					_	Ł
18		-	akiko	Daughter		FRY 5 5 FOUTS	200	Hawaii.	apan_	Datan		12390		none			+-		_	F
		8 00	Crathe, George n.	angenter		MOH 32 M	-		Harrai	Pharraci		1. 6			tor brendgillest			, no		+

1930 U.S. Census showing Matsujiro and Kise and Fujino family members.

Matsujiro Fujino Property

Name of Property

Hawai'i, Hawai'i County and State

SERIAL NUMBER	1. NAME (Print)		~		ORDER NUMBER
σ 650	MAT	SUJIRO	FUS	INO	이 나무 가슴이 가져져.
	(First) (Midd	le)	(Last)	
2. PLACE OF RESTORNED	okaa	Jaw	ani	, i	T. H.
(Number and		(Town, township, village GIVEN ON THE LIN		(County)	(State)
	SDICTION; LINE	2 OF REGISTRATIO			
3. Maning Andress	Box 1	74 JA	inoka	a Hai	vaii
	[Mailing address	if other than place indicate	d on line 2. If same	nsert word same!	
2W 418	>	5. AGE IN YEARS		STUD	Shina_
		3 DATE OF	But 1881	Quit	and and
(Erchange)	(Number)	(Mo (D	(Yj.)	A / Sta	te or country)
THAT AND ADDRESS	WHO WHO	upino	Hone	Raa	Hawan
8. EMPLOTER'S NAME	MELOV	Store			
9. PLACE OF EMPLOYN	ENT OR BUSINESS	3	Vonote	aa H	awaii
the second s	d street or R.F.D. nu	dament of the second	(Town)	(County)	(State)
I AFFIRM THAT I	HAVE VERIFIED A	BOVE ANSWERS AND TI	HAT THEY ARE TH		N
D. S. S. Form 1		GP0 14 01400 0	nan	MO Z	uno

Matsujiro's World War II draft registration card. All men had to register but Matsujiro at 61 was too old to be drafted.

Takeko opened Takeko's Beauty Salon in the Fujino Building in 1939 (*Polk-Husted Directory*, 1939-1940 p. 678). She ran the business until her retirement in 1974 (*Telephone Directory Hawai'i*. Hawaiian Telephone Company. May 1, 1974). She never married, but the property passed to her, and later to herself and her sister Sachiko Fujino Ishihara. In 1975, Sheila's Beauty Boutique opened in Takeko's former space. (*Telephone Directory Hawai'i*. Hawaiian Telephone Company. May 1, 1975).

Matsujiro Fujino Property

Name of Property



Hawai'i, Hawai'i County and State

1943 442nd Regimental Combat Team Battalion Honor Roll marking his enlistment for World War II.

Kazutoshi "Cabby" Fujino worked at the Fujino Store until enlisting on March 18, 1943 at the age of 21 as an enlisted man in the Hawaii 442nd Regimental Combat Team of the U.S. Army (National Archives and Records Administration, Washington, D.C. *U.S. World War II Army Enlistment Records, 1938-1946*). He graduated from the University of Hawaii in 1948, though his major area of study is not listed in the yearbook (*Ka Palapala Yearbook,* 1948, p. 154). He became postmaster for Honoka'a on August 5, 1952, a position he held until his retirement at 58 in 1982 (*Record of Appointment of Postmasters, 1832-1971*). After retirement, the 1984 commercial directory lists him as a clerk with the local Raleigh's Cash & Carry (*Polk-Husted Directory,* 1984309). Kazutoshi died at 85 years of age on January 2, 2008 (*Honolulu Star Bulletin,* January 13, 2008, Issue 13, Obituaries). He never married.

Matsujiro Fujino Property

Name of Property

Hawai'i, Hawai'i County and State



1st Row: H. Andrade, A. Nham, Fuchigami, Miji, Silva, Rapozo, Sato, Nakashima, Fujino
2nd Row: M. Tanaka, Bus. Mgr., Maeda, Isa, Shimizu, Mochida, J. D. Souza, Narimatsu, Morita, Kato, Mr. Main

3rd Row: Matsunami, Yano, Maeda, Aoki, Kim, Shigematsu, Tome, J. Souza



PHOTOGRAPH: LAURA RUBY

Left: 1939 Honoka'a High School yearbook photo of its baseball team which included Kazutoshi Fujino; Right: Chalk board to strategize fielding team plays found in the basement of the Fujino Residence.

Name of Property



Hawai'i, Hawai'i County and State

1948 Ka Palapala Year Book, University of Hawaii at Mānoa, Honolulu, Hawai'i, 1948, p. 154.

_Hone	(Fost Office)	_	Vau (County)	<u></u>	Established Discontinue	Hawaii (Blate) d	
POSTMASTER	Nominated	Confirmed	RECESS OR ACTING	Commission Signed and Mailed	Assumed Charge	CAUSE AND DATE OF VACANOY	REMARKS
Manuel & Botelho		May 29, 19 30	,			Corn. Ex. dem. Sept 20.	4. Re-apptd.
Joshua Dias Souga	-		acty om Signo 1934		Sept. 24/3		· · · ·
Jolomon Burke Solomon C. Burke	oup on file	0000000000000000	Laberts Pres.	100000011936	// / /	Com, Ex. Deceased 6/26/42	
Man Victoria. & Buske	0	0 0	agen ami	0.	0 11. 10.10		Sent Street Aller
Mrs. Victoria Kamshele Bur	Ke Man 3.1944	+ Mar 29.1944	Mar. 30,194	Man. 30, 1944	July 1. 1944	Deceased "?	51 Le 12/1/44
Me Victoria R. Richan Kazutoshi Fujino	a name	change	actpm. apr. 3, 1951	11.0	Act 28, 1951	oua R. Bur	he 199
Kazutoshi Fujino	May 9, 1952	June 18, 1952	apptd Pm. June 19,1952				

1952Kazutoshi Fujino Postmaster Appointment

Hawai'i, Hawai'i County and State

The youngest daughter, Sachiko, married Yukio Ishihara who was employed at the Ujiki Store. She worked in the Fujino Store until it closed in 1957. She then worked as a cafeteria worker at Honoka'a School. As of this writing only Sachiko is still alive (Joyce Kotake-Seo, personal communication with Wendy Tolleson via e-mail, December 8, 2015).

Conclusion

The Matsujiro Fujino Property meets the <u>Registration Requirements</u> set forth in the Historical and Architectural Resources of Honoka'a Town, <u>Pa'alaea 1 & 2 Ahupua'a</u>, Hāmākua District, Hawai'i Island, Hawai'i Multiple Property Submission.

The Fujino Property is eligible for the Hawai'i and National Registers of Historic Places at the Local Level under Criterion A and Criterion C due to its continuous significance in small town commerce and its period architecture.

The <u>Period of Significance</u> begins in 1925, as first shown in the *County of Hawai'i Field Book* plot plan stating the construction date of the building, and continues through 1957 with the closing of the Fujino Store.

Criterion A (History and Events)

Under <u>Criterion A (History/Events</u>), the Matsujiro Fujino Building Property is <u>significant at the</u> <u>Local Level under Criterion A, as</u> the structures typify the hard work of immigrants to improve their economic status. Matsujiro Fujino arrived in Hawai'i in 1906 and worked on the Honoka'a Plantation as a laborer. After completing his three-year plantation contract, he linked with Manki Harunaga to promote the Honoka'a Theatre, as well as sell coffins, to finally become an independent businessman constructing his own Fujino Store and Residence in 1925.

The Fujino Building Property conveys its sense of historic character through structural and associative integrity, and it has documented historical significance within the contexts of the development of Honoka'a. It is representative of the development of small "Mom and Pop" businesses and specialty services outside the plantation hegemony. The community benefited from these independent businesses, their policy of "all comers welcomed," and the resulting social integration. Customers benefited from the increased range of goods available. The Fujino Store is a good example of a general merchandise store which featured goods such as coffins and modest luxury items not found in other stores in Honoka'a.

Criterion C (Architecture)

Under <u>Criterion C</u> (Architecture), The Matsujiro Fujino Building Property is <u>significant at the</u> <u>Local Level under Criterion C</u> as a good example of plantation era architecture, a wood Commercial and Residential building constructed in Hawai'i during the opening decades of the twentieth century. The Fujino Building Property retains its integrity and so is an excellent example of a structure erected purely for business purposes with rear Residence. It is placed right up to the front property line and takes advantage of the sloping terrain by the creation of basement storage space beneath the *makai* section. The building is determined by the

Hawai'i, Hawai'i County and State

topography: on the *mauka* side the foundation is poured concrete; the mid-portion recognizes the slope of the lot and is post-and-pier; and downslope the *makai* most portion allows enough vertical displacement for a concrete partial basement. It is single-wall construction, with double-hung as well as sliding wood-framed windows and *totan* roof–standard components that plantation-trained carpenters were familiar with. The façade also reflects period commercial design with large display windows and entrance alcoves. The Matsujiro Fujino Building retains its <u>historical integrity</u> in terms of location, design, setting, materials, workmanship, feeling and association.

The Fujino Building, with its façade's display windows, recessed entries, and kick panels, as well as its bracketed cornice, and façade-length pent-roofed awning is typical of the wood commercial buildings of its period. It is also a good single-story example of the commercial form, with its false-front-like cornice providing a slightly more imposing view to the street. Its use of clapboard-clad vertical tongue-and-groove walls, while not as common as other materials, is a material and construction method typical of the period. Also, the incorporation of a residential space at the rear of the commercial establishments was a popular feature of small rural stores of the period. As such, the Fujino Building is immediately recognizable as a part of the early twentieth century genre of wood commercial buildings which almost exclusively graced the streets of Hawai'i's rural and plantation communities.

Outside of areas with fire safety ordinances, wood was the most common material used to construct commercial buildings in Hawai'i in the first four decades of the twentieth century. Honolulu passed fire district ordinances commencing in 1888, and Hilo in 1913. As a result, the preponderance of wood commercial buildings is found in Hawai'i's small towns and pre-date World War II. The wood buildings were usually one-to-two stories in height and often sat on concrete foundations. A number featured false fronts and often Italianate-inspired cornices with modillion-shaped brackets cap the buildings. The buildings were constructed primarily with vertical tongue-and-groove walls, although some of the earlier examples have shiplap siding. Frequently, pent-roofed awnings sheltered the sidewalks in front of the buildings. The façades contained doors to each retail store in the building and display windows. These openings could be either symmetrical or asymmetrical.

The Fujino Store Building represents a form once common in the Islands, which with the passage of time is becoming more and more difficult to find. Honoka'a presents the best conglomerate of such buildings on the island of Hawai'i, making the Fujino Property even more important for its contribution to this cohesive streetscape. The Fujino Residence, with its vertical tongue-and-groove walls and ceilings (and a few wood panel or canac ceilings), *totan* hipped roof, five-panel doors, and double-hung windows is also typical of the single-wall construction methods and materials used in Hawai'i during the 1920 and 1930s. It is a good example of the form, with its emphasis on cross ventilation.

Other examples of such wood commercial buildings do exist on the island of Hawai'i, although outside of Honoka'a, less than approximately forty examples of this building type can be found on the island and only two are listed in the Hawai'i Register of Historic Places and none on the

Hawai'i, Hawai'i County and State

National Register. In Hilo, the Burns Block of 1913 and the Spreckels Block of 1900 still stand, as do several buildings in Pāhoa. Along the forty-mile stretch from Hilo to Honoka'a, only three or four such buildings still remain in Honomū, and one or two in Wailea, Pāpa'ikou, and Pa'auilo, On the Kona coast about a dozen small stores are scattered along the Māmalahoa Highway, including the Tomikawa Store in Hōlualoa which is listed in the Hawai'i Register of Historic Places. In North Kohala, several buildings still stand in Hāwī and Kapa'au, including the Nanbu Hotel, which is listed in the Hawai'i Register of Historic Places.

Hawai'i, Hawai'i County and State

1. Major Bibliographical References

Bibliography (Cite the books, articles, and other sources used in preparing this form.)

Bibliography

1914 Historic Honoka'a map by Japanese National Nekketsu Atsuchi Takei. Japanese census thematic map in *Hawai Ichiran* (A Glance at Hawai'i). Honolulu: Motoshige Shinjudo. 1933 "Study of Honoka'a Community in Hawai'i by Mary Han and Vivien Botelho," under the direction of John Reineke at Honoka'a Intermediate School. Unpublished manscript. Brennan, Joseph. 2004 The Parker Ranch of Hawaii, the Saga of a Ranch and a Dynasty. Mutual Publishing Co., 1215 Center Street # 2010, Honolulu, Hawaii 96816 Brown, Dr. Patricia A. 2010 Kula San, Maui's Healing Place. Celebrating 100 Years of Struggle and Triumph. Kula Hospital Centennial Celebration, 1910 to 2010. Bureau of Conveyances (Kingdom of Hawai'i), Award, Grant Book #10, p. 596. June 2, 1850. Bureau of Conveyances (Kingdom of Hawai'i), Probate, Liber 4, p. 166. June 15, 1850. Bureau of Conveyances (Kingdom of Hawai'i), Deed, Liber 39, p. 496. August 7, 1874. Bureau of Conveyances (Kingdom of Hawai'i), Deed, Liber 198 p. 493-497. September 25, 1899. Bureau of Conveyances (Territory of Hawai'i), Deed, Liber 585 p. 412. April 19, 1921. Bureau of Conveyances (Territory of Hawai'i), Deed, Liber 607, pp. 213-214. September 15, 1921. Bureau of Conveyances (Territory of Hawai'i), Option to Buy, Liber 610, p. 98. September 15, 1921. Bureau of Conveyances (Territory of Hawai'i), Deed, Liber 629, pp 73-74. October 26, 1921. Bureau of Conveyances (Territory of Hawai'i), Deed, Liber 629, pp. 74-75. October 26, 1925. Bureau of Conveyances (Territory of Hawai'i), Deed, Liber 789, pp. 471-472. September 24, 1925. Bureau of Conveyances (Territory of Hawai'i), Deed, Liber 787, pp. 408-410. September 5, 1925. Bureau of Conveyances (Territory of Hawai'i) Deed, Liber 1654, p. 107. July 28, 1941. Bureau of Conveyances (State of Hawai'i) Deed, Document #A-45110900. May 8, 2012. County of Hawaii, Real Property Division, Hawaii Island Division, Hāmākua Section, Honokaa Plat. Hawaii. F.M. Husted's Classified Business Directory of Honolulu and the Hawaiian Islands. Honolulu and Oahu first and other Islands following. Honolulu: F. M. Polk Co. Publisher. Harunaga, Toshio. "Honoka'a Town in 1940 Memory Map." Unpublished Ms., 2011. Hawaiian Sugar Planters Association (HSPA), Hāmākua Coast Map Book, map of Cane field 33, n.d. no page number, Honokaa, Hawaii. HSPA Archives, University of Hawaii at Mānoa Library, Hawaiian Collection. University of Hawaii at Mānoa, Honolulu Hawai'i.

Hawai'i, Hawai'i County and State

- Hawaiian Sugar Planters Association (HSPA), Register of the Pā'auhau Sugar Plantation, Pā'auhau, Hawai'i 1906-1956.
- HSPA Archives, University of Hawai'i at Mānoa Library, Hawaiian Collection. University of Hawaii at Mānoa, Honolulu Hawai'i.
- Hawaiian Telephone Directory Oahu. Hawaiian Telephone Company, 1128 Alakea Street, Honolulu, Hawai'i, 96813. December 1, 1965, December 1, 1966, December 1, 1967, December 1, 1968, December 1, 1969.
- Honolulu Star Bulletin, January 13, 2008, Issue 13.
- Kamakau, Samuel Manaiakalani *Ruling Chiefs of Hawaii*. Kamehameha Press, Honolulu, Hawai'i. 1961.
- Ka Palapala Year Book, University of Hawaii at Mānoa, Honolulu, Hawai'i, 1933, p. 235.
- Ka Palapala Year Book, University of Hawaii at Mānoa, Honolulu, Hawai'i, 1948, p. 154.
- Kotake-Seo, Joyce. Personal communication to Wendy Tolleson via email, December 8, 2015.
- Markey, B., 1964 Hilo Hospital: A Preliminary Report. University of Hawai'i-Hilo. University of Hawai'i.
- National Archives and Records Administration, Records of the Immigration and Naturalization Service, Washington, D.C. *Passenger Lists of Vessels Arriving or Departing at Honolulu, Hawai'i, 1900–1954*. Record Group 85, NARA Microfilm Publication *A3422*, 269 rolls; A3510, 175 rolls; A3574, 27 rolls; A3575, 1 roll; A3615, 1 roll; A3614,80 rolls; A3568 & A3569, 187 rolls; A3571, 64 rolls; A4156, 348 rolls.
- National Archives and Records Administration, Washington, D.C.; Records of the Immigration and Naturalization Service, 1787 - 2004; Record Group Number: *RG 85. Passenger Lists of Vessels Arriving at Honolulu, Hawai'i, compiled 02/13/1900 - 12/30/1953;* NARA Microfilm Publication: *A3422;* Roll: *013.*
- National Archives and Records Administration, Washington, D.C. *Thirteenth Census of the* United States, 1910. United States of America, Records of the Bureau of the Census, Record Group 29. (NARA microfilm publication T624, 1,178 rolls) FHL microfilm: 1375764. Census Place: Hāmākua, Hawai'i, Hawaii Territory; Roll: T624_1751; Page: 15B; Enumeration District: 0132; Description: All of Hāmākua from Kapulena gulch to the boundary of Kohala, including Kukuihaele Plantation and Waipi'o and Waimanu valleys.
- National Archives and Records Administration, Washington, D.C. Fourteenth Census of the United States, 1920. United States of America, Records of the Bureau of the Census, Record Group 291920 (NARA microfilm publication T625, 2076 rolls). Census Place: Honoka'a, Hawai'i, Hawai'i Territory; Roll: T625 2033; Page: 15A; Enumeration District: 0132; Description: Hāmākua District, all of Hāmākua District from Haupu Gulch to Kapulena gulch, being the boundaries of Honoka'a plantation.
- National Archives and Records Administration, Washington, D.C.: *Fifteenth Census of the United States, 1930.* United States of America, Records of the Bureau of the Census, 1930. (NARA microfilm publication T626, 2,667 rolls). Census Place: *Honoka'a, Hawai'i, Hawai'i Territory;* Roll: 2631; Page: 4A; FHL microfilm: 2342365.
 Enumeration District: 005; Description: *Hāmākua District, Precinct 15 (Part), Honoka'a Village.*

Matsujiro Fujino Property	
Name of Property	

Hawai'i, Hawai'i County and State

- National Archives and Records Administration, Washington, D.C. U.S. World War II Army Enlistment Records, 1938-1946. Record Group 64. Electronic Army Serial Number Merged File, 1938-1946 [Archival Database]; ARC: <u>1263923</u>.
- National Archives and Records Administration, Washington D. C. Record of Appointment of Postmasters, 1832-1971. NARA Microfilm Publication, M841, 145 rolls. Records of the Post Office Department, Record Group Number 28.
- National Cemetery Administration. *Nationwide Gravesite Locator*. National Cemetery Administration. U.S. Veterans Gravesites, ca.1775-2006.
- Husted's Directory Co.'s Directory of Honolulu and the Territory of Hawai'i., 1909 and 1912, Polk–Husted Directory Co., Publisher.
- Paiva, Eric. "Honoka'a Town in 1950 Memory Map, Sheets 1-5." Unpublished Ms., n.d. Polk-Husted Polk-Husted's Directory of Honolulu and the Territory of Hawai'i., 1914, Volume XXI, 1920; Vol. XXVII; 1922 Vol. XXVIII Polk-Husted Directory Co., Publisher.
- *Polk-Husted's Directory of Honolulu and the Territory of Hawai'i, 1923.* Volume XXX. Polk-Husted Directory Co., Publisher.
- Ruby, Laura. "Interplay in Expanded Fields." FATE in Review, 1993).
- Social Security Administration. Social Security Death Index, Master File. Social Security Administration. U.S., Social Security Death Index, 1935-2014.
- *Telephone Directory Island of O'ahu*. Mutual Telephone Company. 1128 Alakea Street, Honolulu, Hawai'i, 96813. April 1936, November 1936, May 1937, November 1937, May 1938, November 1938, May 1939, Fall, 1939-40, May 1940, Fall, 1940-41, May 1941, Fall, 1941-42, Summer, 1943, Summer, 1944, Summer, 1945.
- *Telephone Directory Honolulu Island of O'ahu*. Hawaiian Telephone Company, 1128 Alakea Street, Honolulu, Hawai'i, 96813. 1960, 1962, 1963, 1964.
- *Telephone Directory Hawai'i*. Hawaiian Telephone Company. P.O. Box 4249, Hilo, Hawai'i, 96720. May 1, 1970, May 1, 1971, May 1, 1972, May 1, 1973, May 1, 1974, May 1, 1975, May 1, 1976, May 1, 1977, May 1, 1978, May 1, 1979, May 1, 1980.

Previous documentation on file (NPS):

- _____ preliminary determination of individual listing (36 CFR 67) has been requested
- _____ previously listed in the National Register
- previously determined eligible by the National Register
- _____designated a National Historic Landmark
- _____ recorded by Historic American Buildings Survey #_____
- _____recorded by Historic American Engineering Record #_____
- _____ recorded by Historic American Landscape Survey #_____

Name of Property

Primary location of additional data:

Hawai'i, Hawai'i County and State

<u>x</u> State Historic Preservation Office

- ____ Other State agency
- ____ Federal agency
- x Local government
- <u>x</u> University

Other

Name of repository:

Historic Resources Survey Number (if assigned): ______

2. Geographical Data

Use either the UTM system or latitude/longitude coordinates

Latitude/Longitude Coordinates

Datum if other than WGS84:	_
(enter coordinates to 6 decimal places)	
1. Latitude:	Longitude:
2. Latitude:	Longitude:
3. Latitude:	Longitude:

4. Latitude: Longitude:

Or UTM References Datum (indicated on USGS map):

NAI

NAD 1927 or

x NAD 1983

Sections 9-end page 57

Hawai'i, Hawai'i County and State

1. Zone: 5Q	Easting: 242416.80 m E	Northing: 2221946.61 m N
2. Zone:	Easting:	Northing:
3. Zone:	Easting:	Northing:
4. Zone:	Easting :	Northing:

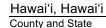
Verbal Boundary Description (Describe the boundaries of the property.)

The property is a parallelogram containing parcels 4 and 6 of the Spencer Tract, now listed on the State and Country records as Tax Map Key (3) 4-5-006: 004. The perimeter dimensions are as follows: starting at the southeast corner, moving clockwise, 50 feet fronting Māmane Street; 309.5 feet on the Waipi'o side; 40.83 feet on the *makai* side; and 310.72 on the Hilo side.

Boundary Justification (Explain why the boundaries were selected.)

These have been the historic property boundaries since 1925.

Name of Property





3. Form Prepared By

name/title: Ross W. Stephenson, PhD and Laura Ruby MA and MFA						
organization: Historic Honoka'a Project						
street & number: <u>38 South Judd Stree</u>	t, Unit 24B					
city or town: Honolulu	state: <u>Hawaiʻi</u>	zip code:	96817			
e-mail: rwaylands808@aol.com						
telephone: (808) 679-9060-cell						
date: December 5, 2018						

Additional Documentation

Submit the following items with the completed form:

• **Maps:** A **USGS map** or equivalent (7.5 or 15-minute series) indicating the property's location.

Hawai'i, Hawai'i County and State

- **Sketch map** for historic districts and properties having large acreage or numerous resources. Key all photographs to this map.
- Additional items: (Check with the SHPO, TPO, or FPO for any additional items.)

MAPS

Fujino Property Map Table

1	Ca.1906	Island of Hawai'i map: Honoka'a area of significance demarked by the red rectangle—Walter E. Wall, Surveyor.
2	1983	USGS Honoka'a Quad Honoka'a Quad showing Honoka'a Town on the Hāmākua Coast of the Island of Hawai'i.
3	1983	Honoka'a USGS Quadrangle Map cropped.
4	1995	USGS Honoka'a Quad Honoka'a Quad showing Honoka'a Town on the Hāmākua Coast of the Island of Hawai'i.
5	1995	USGS Honoka'a Quad showing the Fujino Property in its current location.
6	2014	Honoka'a street map demarking the current Fujino Property location.
		Fujino Property Historic Maps
7	Ca. 1880s	Historic Hawai'i State Survey Office map showing Ahupua'a Pa'alaea 1 and 2 in purple, n.d.
8	1995	USGS Honoka'a Quad map showing the approximate location of the Fujino Property in Honoka'a Town in Ahupua'a Pa'alaea 1 and 2 shown in purple.
9	1904	Historic Honoka'a area map (Reg2267WIDE)–Charles Dove C.E. showing the approximate location of the Fujino Property demarked in red.
10	1912	Historic Field 19 map created by the C.E. Office Survey showing the future Fujino Property site demarked in red.
11	1924	Plat0614 Spencer Tract/Government Land in LCA 9971 Apana 5 demarking the Fujino Property area.