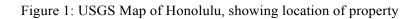
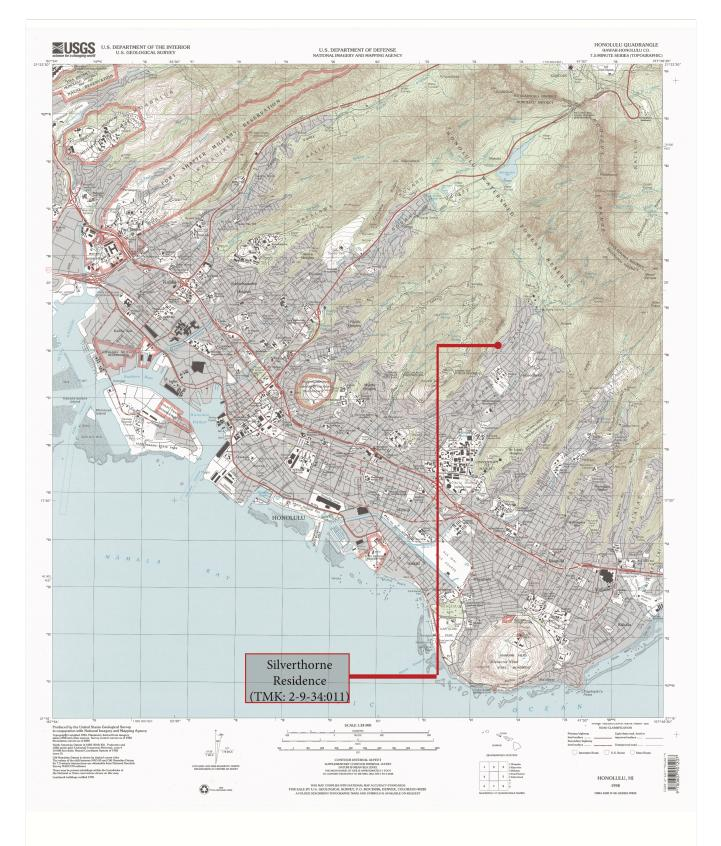
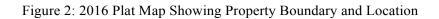
•

| Additional Information | | | | |
|------------------------|-------------------|---|--|--|
| Figure # | Name | Description | | |
| 1 | USGS Map | USGS Map of Honolulu, showing location of property | | |
| 2 | Plat Map | 2016 Plat Map Showing Property Boundary and Location | | |
| 3 | GIS Map | GIS map showing boundaries and surrounding area of property | | |
| 4 | Floor Plan | First Floor Plan | | |
| 5 | Historic Document | Tax Maps Branch History Sheet | | |
| 6 | Historic Document | Tax Maps Branch History Sheet | | |
| 7 | Historic Map | Historic plat map from 1937 | | |







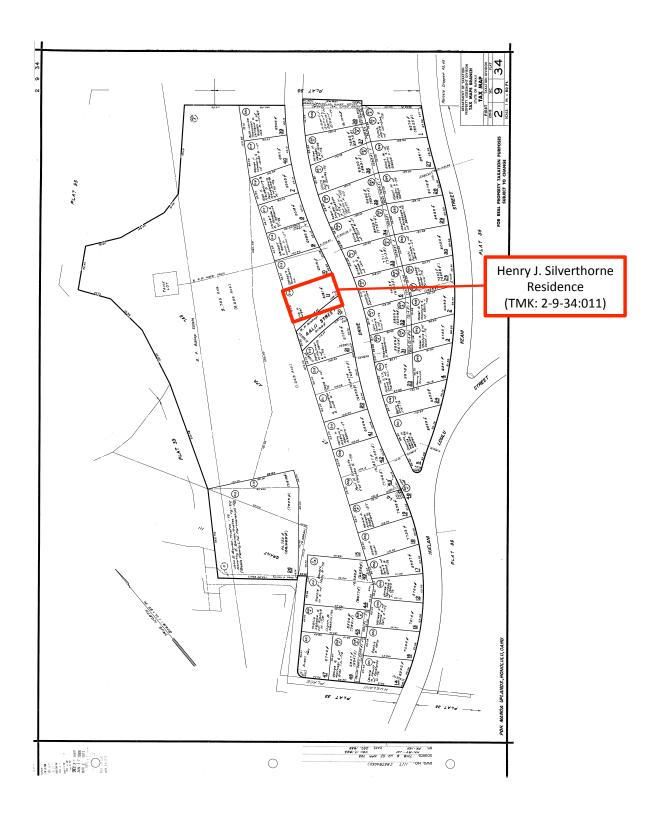


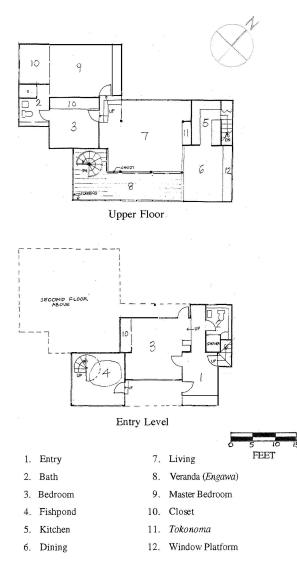
Figure 3: Google Earth Map of property



3258 Huelani Drive, Honolulu, HI, 96822 21.32082, -157.80973

3258 Huelani Drive, Honolulu, HI, 96822 21.32082, -157.80973

Figure 4: Floor Plan



Silverthorne Residence Floor Plan

•

Figure 5: Historic Document

| Name of Property: | Silverthorne |
|-------------------|--------------|
|-------------------|--------------|

City or Vicinity: Honolulu

Photographer: Unknown

Date Photographed: N/A

Description of Photograph: Photograph of Tax Maps Branch History Sheet

| Doci 53877 384.3 Doci 53877 384.3 Doci 53877 Bernice P Bishop Estate to by Trs. Consi \$1480.00 by Trs. Rov Stamps \$165, by Trs. Date: Aug 7, 1940 Bernice P Bishop Estate to by Trs. Roc: Aug 7, 1940 Bornice P Bishop Estate to by Trs. Isonry Silverthe 2328-A Oalm Ave 2328-A Oalm Ave Roc: Aug 9, 1940 Lot 214 Area 8181. Sq Ft Ld Ct App 742 Manoa Uplands Bornice Pointaining, our ander word storm drain Robit Silvertie Anoa Uplands Robit Silvertie Anoa Uplands Robit Silvertie Anoa Uplands Robit Silvertie Bornice Pointaining, our ander word storm drain Robit Silvertie Former Pointaining, our ander word storm drain Robit Silvertie Former Pointaining, our ander word storm drain | Doci 53877 Cert: 22308 Doci 53877 Cert: 22308 Bernice P Bishop Estate to by Trs. Rov Stamps \$1,655, Date: Aug 9, 1940 Roc: Aug 9, 1940 Lot 214 Area 8161. Sy Ft Ld Ct App 742 Manoa Uplands Noverving theorem rot an ensoment 3 it wide For laying tradition Roverving theorem rot an ensoment 3 it wide For laying tradition Roverving theorem rot an ensoment 3 it wide For laying tradition Roverving theorem rot an ensoment 3 it wide For laying tradition Roverving theorem rot an ensoment 3 it wide For laying tradition Roverving theorem rot an ensoment 3 it wide For laying tradition Roverving theorem rot an ensoment 3 it wide For laying tradition Roverving theorem rot an ensoment 3 it wide For laying tradition Roverving theorem rot an ensoment 3 it wide For laying tradition Roverving theorem rot an ensoment 3 it wide For laying tradition Roverving theorem rot an ensoment 3 it wide For laying tradition Roverving theorem rot an ensoment 3 it wide For laying tradition Roverving theorem rot an ensoment 3 it wide For laying tradition Roverving theorem rot an ensoment 3 it wide For laying tradition Roverving theorem rot an ensoment 3 it wide For laying Roverving theorem rot an ensoment 3 it wide For laying Roverving theorem rot an ensoment 3 it wide For laying Roverving theorem rot an ensoment 3 it wide For laying Roverving theorem rot an ensoment 3 it wide For laying Roverving theorem rot an ensoment 3 it wide For laying Roverving theorem rot an ensome rot and a start Roverving theorem rot an ensome rot an ensome rot an ensome rot an ensome rot and a start Roverving theorem rot an ensome rot and a start Roverving theorem rot an ensome ro | | OURCE Rocord | LOCATION | Lanoa | Valley | | | DIVISIO | N |
|---|---|--|--|-----------------------------|-------------------------------------|--|-----------|----------|---------|--|
| Gert: 22308 Bernice P Bishop Estate to by Trs. Henry Silverthe 2333-A Oalm ave Row Stamps \$1965, by Trs. 2333-A Oalm ave Row Stamps \$1940 Lot 214 Area 8161. Sci Ft Ld Ct App 742 2333-A Oalm ave Its marger Lot 214 Area 8161. Sci Ft Ld Ct App 742 Kanoa Uplands Its marger Rowerving thereir rout at ensemble of the intaining on and or some starts State of the intaining of the intaining of the intaining of an or state as shown on tax mars as of the intaining of t | Gert: 22303 Bernice P Bishop Estate to by Trs. Ferry Silverthorn 2305-A Oala avonus 2505-A Oala avonus | BY | 38 | | DE | ED 194.(| C | ZONE SEC | | |
| Lot 214 Area 8161. Su Ft Ld Ct App 742 TAX OFFICE Manoa Uplands ROADE SUP ROADE SUP ACTION REALING REALI | Lot 214 Area 3161-Sq Ft Ld Ct App 742 Lot 214 Area 3161-Sq Ft Ld Ct App 742 Kanoa Uplands Manoa Uplands Nongrving there rout at a social Soft wide For laying and the intaining on under round storm drain Article Former Ety Chance Final Data as shown on tax maps as of 227/47/40 | | C _o rt: 22308 Cons: \$1480.00 Rov Stamp: \$1.65, Date: Aug 7, 1940 | 1040 | | | to | | | |
| TAX OFFICE Manoa Uplands Unadia Romerving themerrun an ensemble wide For laying Nonerving themerrun and resound storm drain Nonerving the store of | Haroa Uplands Manoa Uplands | and the second sec | | | 01.17 P. P. | The Charles Char | | | | |
| Manoa Uplands Manoa Uplands Roberving themerror an encodent 3 it wide for laying Active Active <td>Manoa Uplands Manoa Uplands Nongrving themairer at enseator. Set wide For laying and raining to under yound storm drain For the set of the</td> <td>1</td> <td>1 1323/2 Lo</td> <td>ot 214 Area</td> <td>1 8181 og rt</td> <td>rd og wob 145</td> <td></td> <td></td> <td></td> <td></td> | Manoa Uplands Manoa Uplands Nongrving themairer at enseator. Set wide For laying and raining to under yound storm drain For the set of the | 1 | 1 1323/2 Lo | ot 214 Area | 1 8181 og rt | rd og wob 145 | | | | |
| Reflection and international and estimate of the state of | Roberving there run an ensoacht 3 it wide For laying and in intaining on under round story drain Frankerster Frankerster Former Fey Change Final Data as shown on tax maps as of 12/1414 a | provide a | | | | | | | | |
| ELE LEDGTA | APT TOPS APT TOPS Provide Like 112 | -E | TAX OFFICE | noa Uplands | | | | | | |
| FORMER FEY CHANGE FINAL DATA AS SHOWN ON TAX MAPS AS OF 27/27/27 | PERIOD CHANGE FINAL DATA AS SHOWN ON TAX MAPS AS OF | | TAX OFFICE | 1 | | Y chin + K + man | | | | |
| FE LOUTA RELIGAN PLAN FORMER KEY CHANGE FINAL DATA AS SHOWN ON TAK MAPS AS OF 20142124 | PENER PENE FORMER REY CHANGE FINAL DATA AS SHOWN ON TAX MAPS AS OF 2011212 | | TAX OFFICE | 1 | net rott ats gets | schout 34't wide Y. Sound storm drain | or laying | | • | |
| FORMER KEY CHANGE FINAL DATA AS SHOWN ON TAX MAPS AS OF 7.3772727 | PETER PLATE FORMER NEY CHANGE FINAL DATA AS SHOWN ON TAX MAPS AS OF 2017212 | | TAX OFFICE | 1 | Pon migalP server spécies | scuont 34t vide F wound storightain | or laying | | | |
| PORMER KEY CHANGE FINAL DATA AS SHOWN ON TAK MAPS AS OF 7.377272 | PETER PLATE FORMER NEY CHANGE FINAL DATA AS SHOWN ON TAX MAPS AS OF 2017212 | | AN OFFICE CIRCLES C | 1 | per nation at our not not at our | sowont 34t wide F wound storm drain | or laying | | | |
| PORMER KEY CHANGE FINAL DATA AS SHOWN ON TAK MAPS AS OF 7.377272 | PETER PLATE FORMER NEY CHANGE FINAL DATA AS SHOWN ON TAX MAPS AS OF 20172727 | | AN OFFICE CIRCLES C | 1 | ier von anderig ier von anderig | somont 342t wide E wound storm drain | or laying | | | |
| FORMER KEY CHANGE FRIVAL DATA AS SHOWN ON TAK MAPS AS OF 10/12/24 | FORMER EEY CHANGE FINAL DATA AS SHOWN ON TAX MAPS AS OF 20142124 | | AN OFFICE CIRCLES C | 1 | norman an eas Secon an easily | somont 372't wide E Mound storm drain | or laying | | | |
| | | | AN OFFICE CARCING C | 1 | norrou an ges In midoriji | somont 342t wide F wund storm drain | or laying | | | 1. Contract - Contract |
| | | And the first owned with the second second | Al OFFICE LANGER CARCHES CA | 1 | norrou an ges he or nudorfy | souch 34t wide F wund storm drain | or laying | | | 5 (Jan 1997) |
| TRANT SEC PLAT PARCEL TONE SEC PLAT PARCEL AND 7 COMPLE | | And the first owned with the second second | TAN OFFICE CINCIPS POINT SLIP NOTE SLIP NOTE SLIP NOTE SLIP NOTE SLIP NOTE SLIP LIP E.S. LINGEN E.S. LINGEN | nerving the d imintaises | 6 | | | | | |

Source: City & County Tax office, Honolulu Hawaii

Figure 6: Historic Document

| Name of Property: | Silverthorne |
|----------------------------|---|
| City or Vicinity: | Honolulu |
| Photographer: | Unknown |
| Date Photographed: | N/A |
| Description of Photograph: | Photograph of Tax Maps Branch History Sheet |

| | TAX MAPS BRANCH HISTOR | Y SHEET | | T | | DIV |
|---|---|--|---|--|---|-------|
| 10100 | DATE: 10/15/65 | | | zs | PLAT | P |
| 100.00 | LOCATION: Manoa | | W. C. Millich and C. Theorem, and the second proceeding state of a static factor of a second system of the seco | | | - |
| | TITLE: Lot 214 Map 3 LCApp 742 | and the second s | er verse onder het hat men og e forserene hand men som entere er er er er er en en er er er er er er er er er e | 2 9 | 34 | |
| 1000 | ND. GRANIOR, ETC. | AREA OF PARCEL | GRAN | TEE, ETC. | | |
| 1274 | L. As shown on Tax Maps | 18,181 | Gerd Burger &w | f Lorna | -J/T | |
| | 2TMB 11967'65WD/sy 10/15/65 | | | | | |
| | R/S: Gerd Burger died 2/25/65 per S. Loo | , 18,181 🖗 | Lorna H Burger | the sector of the second | | |
| | Inheritance Tax Unit. | | | | | |
| NO1. | F/D: 2934-11; Owner & Status 3 TMB 25239°69 WD/en 12/4/69 | | 1 | 1. 1. 1. 1. 1. 1. 1. 1. 1. 1. 1. 1. 1. 1. 1. 1. 1. 1. 1. 1. 1. 1. | | |
| OF TAXATION | . 3 TMB 25239°69 WD/en 12/4/69 A/S: Dec 489086 C-28024 SCT\$26.90 | | - | | | |
| 12 M | Amt-\$53,845 DP\$6,000 Mo:\$320 Int 8% | , do | do do | | | |
| Car J | 11/19/69 11/20/69 | | With: (Stephen | W Lane | (s) A | /S |
| NAT | 14 . D: Dec 670536 C-166617 SCT\$00 | - | | 1011 - 101 - | | |
| 왕은 12 전 왕은 12 전 12 전 | .2/20/74 2/28/74 | ào | Stephen W Lane | Sart Co | nol V | - q1/ |
| | Stepher W Lane requested conveyance | | bochien a pene | AGENER - NACE | a konstruction de la construction d | |
| 19 04 V | 5. 1D CT OPD 48525 C-166617 11/2/77 11/3/77 | do do | , Stephen W La | ne | | |
| 1000 | . Diephen W Lane & Carol Y Lane were divore | | Carol Y Lane | | 1993 (A) | |
| 동안 하셨는 | . lps. 9/16/77. | 1. | | | | |
| 83 C | | | Contraction of the second | | | |
| | endered and end | Jude manual automatics | | | | |
| | | | l | Mar 1477 (2014) | | |
| | | | 1 | | | |
| | and a standard construction of the second | f townson and | | | | |
| 1000 | | n e 🖉 - 2 - ser en entre merenanser pe | | | | |
| TOP | and constant measurements of the second s | | | | | |
| | | | e de la companya de la compa | | | |
| 0.110 | | · · · · · · · · · · · · · · · · · · · | | | | |
| 10000 | | and a star in successful providence of the | | | | |
| 2000 | NOTE: INFORMATION ON THIS SHEET IS SUBJECT TO CHANGE | . Kasha an a shararan ay | 8 1 | | - Andrew Statements - Pretty | |

Source: City & County Tax office, Honolulu Hawaii

Figure 7: Historic Map

| Name of Property: | Silverthorne |
|-------------------|--------------|
| City or Vicinity: | Honolulu |
| Photographer: | Unknown |
| Date | c. 1937 |



Source: State Historic Preservation Department

Photographs:

| Photo # | Name | Description |
|----------|-------------------|---|
| 1 of 29 | Setting | View of Huelani Drive, looking SW. |
| 2 of 29 | Setting | View of Huelani Drive, looking NE. |
| 3 of 29 | Setting | View of property from Huelani Dr. |
| 4 of 29 | Property Exterior | Main Facade, looking NW |
| 5 of 29 | Property Exterior | Main Entry, looking W |
| 6 of 29 | Property Exterior | Side elevation, looking NE |
| 7 of 29 | Property Exterior | View of exposed basement, looking N |
| 8 of 29 | Property Exterior | Bedroom wing elevation, looking E |
| 9 of 29 | Property Exterior | Bedroom wing elevation, looking SE |
| 10 of 29 | Property Exterior | Rear elevation from garden, looking S |
| 11 of 29 | Property Exterior | Rear elevation, looking S |
| 12 of 29 | Property Exterior | Side elevation, looking S |
| 13 of 29 | Property Exterior | Side elevation, looking SW |
| 14 of 29 | Property Interior | Entry room, looking NE |
| 15 of 29 | Property Interior | Entry room, panorama |
| 16 of 29 | Property Interior | Entry room, looking NW |
| 17 of 29 | Property Interior | Veranda, looking NW |
| 18 of 29 | Property Interior | Veranda, looking NE |
| 19 of 29 | Property Interior | Living room (Shoji), looking S |
| 20 of 29 | Property Interior | Living room (tokonoma), looking NE |
| 21 of 29 | Property Interior | Bedroom wing steps, looking W |
| 22 of 29 | Property Interior | Secondary bedroom, looking S |
| 23 of 29 | Property Interior | Master bedroom, looking NW |
| 24 of 29 | Property Interior | Master bedroom (shoin), looking NE |
| 25 of 29 | Property Interior | Veranda from dining room, looking SW |
| 26 of 29 | Property Interior | Dining room, looking E |
| 27 of 29 | Property Interior | Back staircase from kitchen, looking SE |
| 28 of 29 | Property Interior | First floor study, looking SE |
| 29 of 29 | Property Interior | Guest bedroom lanai window, looking SE |
| | | |

Photo Key: Setting and Property

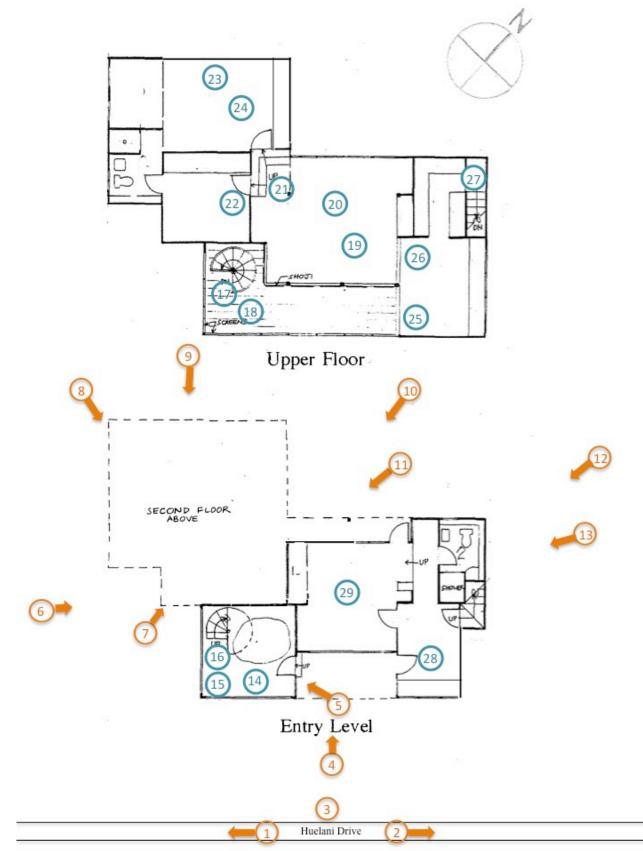


Photo 1 of 29:

| Name of Property: | Silverthorne |
|-----------------------------------|------------------------------------|
| City or Vicinity: | Honolulu |
| Photographer: | Natalie Besl |
| Date Photographed: | June 2017 |
| Description of Photograph: | View of Huelani Drive, looking SW. |




Photo 2 of 29:

| Name of Property: | Silverthorne |
|-----------------------------------|-----------------------------------|
| City or Vicinity: | Honolulu |
| Photographer: | Natalie Besl |
| Date Photographed: | June 2017 |
| Description of Photograph: | View of Huelani Drive, looking NE |



Photo 3 of 29:

| Name of Property: | Silverthorne |
|----------------------------|-----------------------|
| City or Vicinity: | Honolulu |
| Photographer: | Natalie Besl |
| Date Photographed: | June 2017 |
| Description of Photograph: | View of property fror |



Honolulu, HI County & State

Photo 4 of 29:

| Name of Property: | Silverthorne |
|----------------------------|-------------------------|
| City or Vicinity: | Honolulu |
| Photographer: | Natalie Besl |
| Date Photographed: | June 2017 |
| Description of Photograph: | Main Facade, looking NW |



Photo 5 of 29:

| Name of Property: | Silverthorne |
|----------------------------|-----------------------|
| City or Vicinity: | Honolulu |
| Photographer: | Natalie Besl |
| Date Photographed: | June 2017 |
| Description of Photograph: | Main Entry, looking W |




Photo 6 of 29:

| Name of Property: | Silverthorne |
|----------------------------|----------------------------|
| City or Vicinity: | Honolulu |
| Photographer: | Natalie Besl |
| Date Photographed: | June 2017 |
| Description of Photograph: | Side elevation, looking NE |



Photo 7 of 29:

| Name of Property: | Silverthorne |
|-----------------------------------|----------------------|
| City or Vicinity: | Honolulu |
| Photographer: | Natalie Besl |
| Date Photographed: | June 2017 |
| Description of Photograph: | View of exposed base |



Photo 8 of 29:

| Name of Property: | Silverthorne |
|--------------------|----------------|
| City or Vicinity: | Honolulu |
| Photographer: | Natalie Besl |
| Date Photographed: | June 2017 |
| | D 1 · 1 |

Description of Photograph: Bedroom wing elevation, looking E



Photo 9 of 29:

| Name of Property: | Silverthorne |
|----------------------------|------------------------------------|
| City or Vicinity: | Honolulu |
| Photographer: | Natalie Besl |
| Date Photographed: | June 2017 |
| Description of Photograph: | Bedroom wing elevation, looking SE |



Honolulu, HI County & State

Photo 10 of 29:

| Name of Property: | Silverthorne |
|-----------------------------------|---------------------------------------|
| City or Vicinity: | Honolulu |
| Photographer: | Natalie Besl |
| Date Photographed: | June 2017 |
| Description of Photograph: | Rear elevation from garden, looking S |

